



Report 9
January 2020



aidenvironment **Waxman**

Executive Summary

This report presents nine cases of land clearing based on alerts data from DETER (System for Monitoring Deforestation on Real Time) and PRODES (Program for Deforestation Calculation) observed between October 27, 2019 and November 28, 2019 in the Brazilian Amazon and Cerrado biomes. Land clearing alerts considered in this report were visually confirmed. Four of the selected cases are in the Amazon biome and five are in the Cerrado biome.





Table of Contents


Amazon	Biome
---------------	--------------

1.	Fazenda São João – Itaúba (Mato Grosso)	4
2.	Fazenda Batovi – Gaúcha do Norte (Mato Grosso)	6
3.	Fazenda Cerejeiras / Fazenda Jaracatiá – Juruena (Mato Grosso)	8
4.	Fazenda Corumbá II / Fazenda Corumbá I and III, and Fazenda Sertão – Lucas do Rio verde (Mato Grosso)	10
	Cerrado Biome	
5 ·	Fazenda Tingui / Fazenda Remansão – Dueré (Tocantins)	12
6.	Fazenda Novale – Santa Rita de Cássia (Bahia)	15
7.	Fazenda Piracicaba – Santa Rita de Cássia (Bahia)	18
8.	Fazenda São Domingos (Fazenda Cobiçada Gleba 1/1A) Cocalinho (Mato Grosso)	20
9.	Fazenda Santana I – São Desidério (Bahia)	22

Property Location



Yellow border – boundary of Itaúba (Mato Grosso) / White border – boundary of Fazenda São João / Red dot – location of cleared area



1. Fazenda São João

Itaúba (Mato Grosso)



General Information	•		
Property; Registry	Fazenda Sã	ío João	9110200312832
Size (ha); Coordinates	4,940		-55.24473, -11.20649
Land Clearance			
Period of clearing	05 Aug to 1	8 Nov 2019	
Size (ha); Coordinates	1,807		-55.21788, -11.22348
Inside Forest Code protected areas	Yes	1,807	ha inside declared Legal Reserve
Type of vegetation	Ombrophil	ous Forest tr	
Legal Status			
Embargoes	No	-	
Environmental fines	No	-	-
Natural Reserves	No	-	
Indigenous Lands	No	-	
Priority for biodiversity conservation	No		
Ownership			
Company group	no linked c	companies for	und
Other linked properties	-	perty in Cláu I (1,210 ha)	dia (MT): Fazenda Lagoa Azul -
Supply Chain			
Main commodity	Multiple		
Confirmed supply chain relation	Yes		
Soy Main traders in municipality	Bunge (100	0%)	
Warehouses within 50 km radius			wned by Cargill (720,000 MT) (124,000 MT)
Supply chain details	-		
Beef Main traders in municipality	JBS (79%), (2%) and o		6), CP Comercial (4%), Minerva
Slaughterhouses sourcing from municipality	2019, e.g.:	2 owned by J	ors sourced cattle from Itaúba in BS (Diamantino and Colider) and e (Matupá and Nova Canaã do
Supply chain details	-		
Other supply chain details	-		

IBAMA named Fazenda São João on a "dirty list" of properties with environmental embargoes, and this list was the basis for a court case opened by the Federal Prosecutors in 2013 called "Pecuária Sustentável" (1). Fazenda São João was part of the court case for receiving fines for environmental degradation in 2006. In 2013, the state punishment for environmental crimes in Fazenda São João was prescribed and the court case linked to these crimes was closed by a local judge in Sinop (2). Consequently, in 2014, a Federal judge in Sinop (MT) decided to exclude Fazenda São João from the "Pecuária Sustentável" dirty list (3).

The family that owns Fazenda São João was also part of the ownership dispute of Gleba Atlântica Grandes Matas and was obliged to leave the area in 2018 (4). Other family members manage Estância Rodeio in Sinop (MT), Fazenda Santo Ângelo, Estância Berrante and Estância Velho Pai, all in Itaúba (MT), and other properties in Paranaiba (MT), Nova Santa Helena (MT) and Altamira (PA).

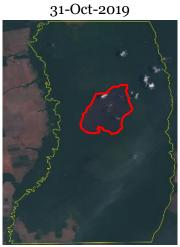
- (1) http://www.mpf.mp.br/mt/sala-de-imprensa/pecuaria-sustentavel/Recomendacao BNDES Pecuaria%20Sustentavel.pdf
- (2) https://www.jusbrasil.com.br/diarios/58221425/djmt-23-08-2013-pg-462
- (3) https://www.jusbrasil.com.br/diarios/73230764/djmt-18-07-2014-pg-394
- (4) http://www.folhamt.com.br/artigo/319867/Moradores-da-Gleba-Grandes-Matas-de-Sinop-terao-quedesocupar-area-por-decisao-judicial

Property Location



Yellow border - boundary of Gaúcha do Norte (Mato Grosso) / White border - boundary of Fazenda Batovi / Red dot – location of cleared area





Source: European Union, contains modified Copernicus Sentinel data 2019, processed with EO



2. Fazenda Batovi

Gaúcha do Norte (Mato Grosso)



General Information			•	
Property; Registry	Fazenda Ba	atovi		9010322823752
Size (ha); Coordinates	15,031			-53.94970, -13.07999
Land Clearance				
Period of clearing	01 Sep to 3	1 Oct 2019		
Size (ha); Coordinates	860			-53.94110, -13.05646
Inside Forest Code protected areas	Yes	860	ha inside	declared Legal Reserve and APP
Type of vegetation	Semidecid	ual Seasonal I	Forest	
Legal Status				
Embargoes	No	-		
Environmental fines	No	-		-
Natural Reserves	No	-		
Indigenous Lands	Yes	Bordering TI Park of Xing		Vaurá) - inside the Indigenous
Priority for biodiversity conservation	High			
Ownership				
Company group	Batovi Agr	opecuária		
Other linked properties	no other li	nked properti	es found	
Supply Chain				
Main commodity	Soy			
Confirmed supply chain relation	No			
Soy Main traders in municipality		17%), ADM (10 domestic con		ll (6%), Multigrain (6%), others (37%)
Warehouses within 50 km radius		uses, e.g.: 2 ov owned by Bur	-	Iacuco Agropecuária (33,000 00 MT)
Supply chain details	-			
Beef Main traders in municipality	Marfrig (8	5%), JBS (9%)) and othe	rs (6%)
Slaughterhouses sourcing from municipality	2019, e.g.:	2 owned by Jl	BS (Água l	d cattle from Gaúcha do Norte in Boa and Barra do Garças) and 2 Id Nova Xavantina)
Supply chain details	-			
Other supply chain details	-			

The company Batovi, the owner of the farm in this case, was closed in 2017 (1). There is no Environmental Database Declaration (CAR) in the area that could indicate recent operations or agricultural production.

Batovi was prosecuted and convicted in 2010 for lacking transparency regarding the use of financial benefits in an Amazon Development Agency (Sudam) program (2, 3).

During the recognition and delimitation of the Terra Indígena Batovi (Waujá people), Batovi Agropecuária alleged that the claimed area was under their ownership. The process started in 1992, and after 10 years, FUNAI recognized the Indigenous Land (4).

- (1) https://www.sefaz.mt.gov.br/cadastro/emissaocartao/emissaocartaocontribuinteacessodireto
- (2) https://economia.ig.com.br/empresas-de-agronegocio-terao-de-devolver-recursos-a-sudam/n1237561136844.html
- (3) https://www.suinoculturaindustrial.com.br/imprensa/aplicacao-irregular/20100218-102342-F111
- (4) https://pib.socioambiental.org/es/Not%C3%Adcias?id=9592

3. Fazenda Cerejeiras / Fazenda Jaracatiá Juruena (Mato Grosso)

Property Location



Yellow border – boundary of Juruena (Mato Grosso) / White border – boundary of Fazenda Cerejeiras and Fazenda Jaracatiá / Red dot – location of cleared area



3. Fazenda Cerejeiras / Fazenda Jaracatiá Juruena (Mato Grosso)



General Information					•
Property; Registry		Fazenda Co	erejeiras / Fazenda	Jaracatiá	9013771036403
Size (ha); Coordinates		8,074	J /		-58.39609, -10.27201
Land Clearance		, ,			,
Period of clearing		02 Sep to 2	26 Nov 2019		
Size (ha); Coordinates		343			-58.42272, -10.23518
Inside Forest Code protected area		Yes	343	ha inside d	leclared Legal Reserve
Type of vegetation		Ombrophil	lous Dense Forest		-
Legal Status					
Embargoes		No	-		
Environmental fines		No	-		-
Natural Reserves		No	-		
Indigenous Lands		No	-		
Priority for biodiversity conservat	ion	Very high			
Ownership					
Company group		no linked o	companies found		
Other linked properties		(MT): Sític Sític Santa	Saraiva, Sítio Iasm	iim, Sítio P Firmino, Ch	total size. In Juruena lanície, Sítio Cachoeira, lácara Fundão and Sítio Vó Ivete
Supply Chain					
Main commodity		Beef			
Confirmed supply chain relation		Yes			
Soy Main traders in municipali	ty	Domestic o	consumption (100%	S)	
Warehouses within 50 km	radius	No wareho	uses neither within	100 km ra	dius
Supply chain details		-			
Beef Main traders in municipali	ty	Marfrig (58	8%), JBS (30%), Mi	nerva (5%)	and others (7%)
Slaughterhouses sourcing to municipality	rom	e.g.: 1 own		owned by	from Juruena in 2019, Marfrig (Tangará da ra Canaã do Norte)
Supply chain details		Serra), in 2	acerda) through Fa	rect supplie	rfrig (Tangará da er to JBS (Sapezal and ela, in Sapezal (MT), in

Fazenda Cerejeiras and Fazenda Jaracatiá directly supply cattle to Marfrig in Tangará da Serra (MT) and JBS in Juruena (MT). In 2010, the owners of these properties signed an agreement with the Mato Grosso environmental agency for the restoration of native vegetation after committing illegal deforestation in a property in Juruena (1).

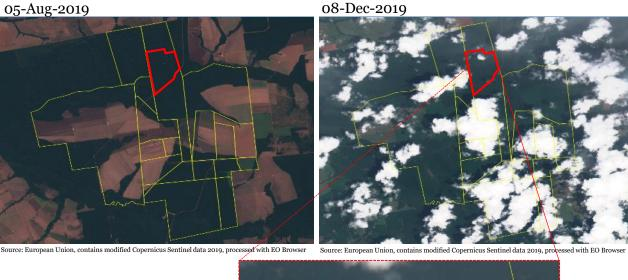
(1) https://www.jusbrasil.com.br/diarios/28225299/pg-6-diario-oficial-do-estado-do-mato-grosso-doemt-de-o6-01-2011

4. Fazenda Corumbá II / Fazenda Corumbá I and III, Amazon and Fazenda Sertão - Lucas do Rio Verde (Mato Grosso)

Property Location



Yellow border - boundary of Lucas do Rio Verde (Mato Grosso) / White border - boundary of Fazenda Corumbá II / Fazenda Corumbá I and III, and Fazenda Sertão / Red dot - location of cleared area





4. Fazenda Corumbá II / Fazenda Corumbá I and III, Amazon and Fazenda Sertão - Lucas do Rio Verde (Mato Grosso) biome

eneral Information				
	E J- O-			
roperty; Registry			azenda Corumbá I, d Fazenda Sertão	9500176578918 / 9500331295774
ze (ha); Coordinates	8,009			-56.58922, -12.97719
and Clearance				
eriod of clearing	o5 Aug to o	8 Dec2019		
ze (ha); Coordinates	283			-45.06184, -7.91665
iside Forest Code protected areas	Yes	283	ha inside declared L	egal Reserve and APP
ype of vegetation	Ombrophil	ous Dense Fo	rest	
egal Status				
mbargoes	No	-		
nvironmental fines	No	-		-
atural Reserves	No	-		
	No	-		
•	Very high			
wnership	·			
	no linked c	ompanies fou	ınd	
ther linked properties	Livramento	o (MT): Fazen a Matinhas (4		o ha). In Nova Mutum T): Fazenda Sonho do
upply Chain				
Tain commodity	Beef and So	ру		
onfirmed supply chain relation	Yes			
Main traders in municipality		%), Bunge (2 CO (4%) and (4%), Cargill (20%), F others (15%)	iagril (11%), ADM
Warehouses within 50 km radius		_	wned by Tauá Biodies ecuária (53,000 MT)	sel (80,000 MT) and 3
Supply chain details	-			
eef Main traders in municipality	JBS (91%),	CP Comercia	l (3%), Minerva (1%)	and others (5%)
Slaughterhouses sourcing from municipality	in 2019, e.g	:: 1 owned by	ors sourced cattle from JBS (Dimantino), 1 o owned by Vale Gran	
Supply chain details	Livramento and Diama	o (MT), indire ntino), Miner		o JBS (Barra do Garças and Marfrig (Tangará
	ua scria) ti	1104811142011		

In 2010, the owner of Fazenda Corumbá I, II, and III and Fazenda Sertão signed an agreement with the Mato Grosso environmental agency for the restoration of native vegetation after the agency found environmental degradation in another property, Fazenda Sonho do Vô Gino in Juara (MT) (1).

In 2004, a company linked to the owner of the farm in this case, Jamad Indústria de Madeiras (currently not operating), was prosecuted by the Mato Grosso state attorney for illegal deforestation in a preservation area in São José do Rio Claro (MT) (2).

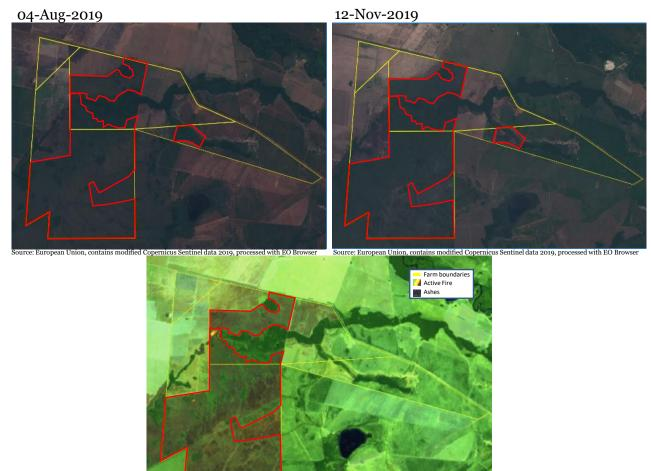
- (1) https://www.jusbrasil.com.br/diarios/28223693/pg-44-diario-oficial-do-estado-do-mato-grosso-doemt-de-15-12-2010
- (2) https://www.jusbrasil.com.br/diarios/30731814/pg-282-diario-de-justica-do-estado-do-mato-grosso-djmt-de-20-09-2011

5. Fazenda Tingui / Fazenda Remansão Dueré (Tocantins)

Property Location



Yellow border – boundary of Dueré (Tocantins) / White border – boundary of Fazenda Tingui and Fazenda Remansão / Red dot – location of cleared area



5. Fazenda Tingui / Fazenda Remansão Dueré (Tocantins)



Gene	eral Information				
Prope	erty; Registry	Fazenda Ti Remansão	ngui / Fazenda	l	433632940 / 431261448
Size (ha); Coordinates	2,683			-49.56423, -11.20017
Land	l Clearance				
Perio	d of clearing	04 Aug to 1	2 Nov 2019		
Size (ha); Coordinates	1,033			-49.58090, -11.19808
Insid	e Forest Code protected areas	Yes	1,021	ha inside	declared Legal Reserve and APP
Туре	of vegetation	Savanna Pa	ark		
Lega	l Status				
Emba	argoes	No	-		
Envir	onmental fines	No	-		-
Natu	ral Reserves	No	-		
Indig	enous Lands	No	-		
Prior	ity for biodiversity conservation	No			
Own	ership				
Comp	oany group		ria Quarain, M Armazenamer		Remansão and Ciacel - Comércio, eais
Othe	r linked properties	Quarain (1		er parcels	3 ha. In Dueré (TO): Fazenda of Fazenda Remansão (6,273 ha) 11 (120 ha)
Sup	oly Chain				
	commodity	Multiple			
Confi	rmed supply chain relation	No			
Soy	Main traders in municipality	Domestic o	consumption (1	.00%)	
	Warehouses within 50 km radius	29 wareho MT), 3 owi	uses, e.g.: 2 ow ned by Lagoval	ned by Ma e - Coopera	rcelo Pedro de Moraes (54,000 ativa Industrial do Vale da Lagoa te Agroindustrial (16,000 MT)
	Supply chain details	-			
Beef	Main traders in municipality	Cooperativ and Boi Bra		s de Carne	e Derivados de Gurupi (76%)
	Slaughterhouses sourcing from municipality	no data on	beef processor	s sourcing	cattle from Dueré
	Supply chain details	-			
Othe	r supply chain details	-			
	· · · · · · · · · · · · · · · · · · ·				

5. Fazenda Tingui / Fazenda Remansão Dueré (Tocantins)



The owner of Fazenda Tingui, Luiz Carlos Dal Molin, signed three agreements with environmental agencies to address environmental degradation in his properties. In 2011, he signed a TAC with the Federal environmental agency, IBAMA (1) for environmental degradation in a property in Pedro Afonso (Tocantins) (2). In 2013 (3) and 2014 (4) he signed another two agreements with the Tocantins environmental agency.

Near Fazenda Tingui, there is a settlement named "Loroty" or "Capão do Côco," where Krahô-Kanela indigenous people were relocated after some conflicts linked to the territory claimed by them in the bordering municipality of Lagoa da Confusão (5). After decades of claims, they are still waiting for their territorial rights to be guaranteed.

The Dal Molin family is also active in agribusiness activities in Amambaí (Mato Grosso do Sul) through their other company, Ciacel. Ari Dionísio Dal Molin, one of the partners of Ciacel, was president of two major wheat cooperatives in Rio Grande do Sul: Centralsul and Fecotrigo. In 1983, Brazil's Central Bank prohibited Ari from operating rural credits after having 200 million USD in debts (6). Ari was the former owner of Fazenda Sarandi, in Nonoaí (RS), whose occupation by landless workers in the 1970s inspired the creation of the Movement of Rural Landless Workers (MST) in 1985 (7).

- (1) https://www.jusbrasil.com.br/diarios/33205879/dou-secao-3-15-12-2011-pg-290
- (2) https://servicos.ibama.gov.br/ctf/publico/areasembargadas/ConsultaPublicaAreasEmbargadas.php
- (3) https://www.jusbrasil.com.br/diarios/49931156/doeto-17-01-2013-pg-50
- (4) https://www.escavador.com/diarios/389558/DOETO/P/2014-12-02?page=47
- (5) http://www.dhnet.org.br/w3/cdhcto/indio/funai.html
- (6) https://books.google.com.br/books?id=evurDwAAQBAJ&pg=PT251&lpg=PT251&dq=Ari+Dion%C3%ADsio%C3%ADsio+Dalmolin&source=bl&ots=5Ap7j8amqo&sig=ACfU3UoMtItMPBC1VB-G517T51QbXevU1w&hl=pt-BR&sa=X&ved=2ahUKEwid-cLm9fnmAhVZD7kGHXhcBk44ChDoATAAegQICRAB#v=onepage&q=Ari%20Dion%C3%ADsio%20Dalmolin&f=false">https://books.google.com.br/books?id=evurDwAAQBAJ&pg=PT251&lpg=PT251&dq=Ari+Dion%C3%ADsio+C3%ADsio+Dalmolin&source=bl&ots=5Ap7j8amqo&sig=ACfU3UoMtItMPBC1VB-G517T51QbXevU1w&hl=pt-BR&sa=X&ved=2ahUKEwid-cLm9fnmAhVZD7kGHXhcBk44ChDoATAAegQICRAB#v=onepage&q=Ari%20Dion%C3%ADsio%20Dalmolin&f=false
- (7) https://mst.org.br/2019/08/29/artigo-acampamento-na-fazenda-sarandi-vira-simbolo-de-resistencia/

Property Location



Yellow border – boundary of Santa Rita de Cássia (Bahia) / White border – boundary of Fazenda Novale / Red dot – location of cleared area



6. Fazenda Novale

Santa Rita de Cássia (Bahia)



Gene	ral Information		•		
	rty; Registry	Fazenda N	ovale		3011080077907
	ha); Coordinates	3,915	ovaic		-44.72559, -11.38593
	Clearance	3,913			44.72339, 11.30393
	d of clearing	07 Sep to 2	1 Dec 2019		
	ha); Coordinates	289	1200 =01)		-44.73109, - 11.38747
	e Forest Code protected areas	No	_	_	771/010/9
	of vegetation	Forested S	avanna		
	l Status				
Emba		No	-		
	onmental fines	No	-		-
Natur	al Reserves	No	-		
Indige	enous Lands	No	-		
	ty for biodiversity conservation	No			
	ership				
Comp	any group	Manjabosc	ria A. Manjabosco o and Alvorada Si , Rio Grande do S	stemas A	grícolas, originally from
Other	linked properties	(BA): Fazer II (1,830 h	nda Santa Maria (a) and Fazenda Sa	(3,335 ha anta Mari	In Riachão das Neves), Fazenda Santa Maria ta (1,246 ha). In Triunfo (10,050 ha)
Supp	ly Chain				
Main	commodity	Multiple			
Confi	rmed supply chain relation	No			
Soy	Main traders in municipality	Gavillon (4 (51%)	16%), Copalem (3	%) and do	omestic consumption
	Warehouses within 50 km radius	6 warehous	ses, e.g.: 1 owned	by Bunge	e (83,000 MT)
	Supply chain details	-			
Beef	Main traders in municipality	JBS (100%)		
	Slaughterhouses sourcing from municipality		regional beef pro ssia in 2017, all lo		ourced cattle from Santa Bahia
	Supply chain details	Regional d Francisco (e Barreiras (Barre Muquém de São	eiras), Fri Francisco	Sol (Jequié), Frigorífico gorífico Muquém de São o,) and Confrigo ween 2014 and 2017
Other	supply chain details		izenda Triunfo su n Pernambuco	pplied co	rn to Asa indústria e

6. Fazenda Novale

Santa Rita de Cássia (Bahia)



Fazenda Novale (Santa Rita de Cássia, Bahia) and Fazenda Triunfo (Formosa do Rio Preto, Bahia) are part of the owner's family business, which integrates cattle, soy, and timber production (1) in Western Bahia. In 2015, the family's cattle business included 2,500 animals with an expectation to double the livestock total in the following years (2). A family member is a partner of the Cooperativa dos Produtores Rurais da Bahia (Cooperfarms), present also in Goiás and Tocantins states (3). The family also owns a company that officially represents the John Deere brand in Rio Grande do Sul (4).

In November 2019, Agropecuária A. Manjabosco and Agropecuária Mariana Manjabosco were investigated as part of a federal police operation, Avati, which resulted in the companies' prosecution for tax fraud (totaling BRL 6.5 million), money laundering and criminal association together with other groups and landowners (5).

- (1) https://revistagloborural.globo.com/Integracao/noticia/2016/04/integracao-da-opcao-de-renda-e-ameniza-riscos.html
- (2) https://www.dinheirorural.com.br/secao/agronegocios/fantastica-fabrica-de-touros
- (3) https://www.consultasocio.com/g/sa/eduardo-antonio-manjabosc
- (4) http://www.alvorada-rs.com.br/content/about_us
- (5) https://www.correio24horas.com.br/noticia/nid/empresas-ligadas-ao-agronegocio-sao-suspeitas-de-sonegar-r-20-milhoes-na-bahia/

7. Fazenda Piracicaba



Property Location



Yellow border – boundary of Santa Rita de Cássia (Bahia) / White border – boundary of Fazenda Piracicaba / Red dot – location of cleared area



7. Fazenda Piracicaba

Santa Rita de Cássia (Bahia)



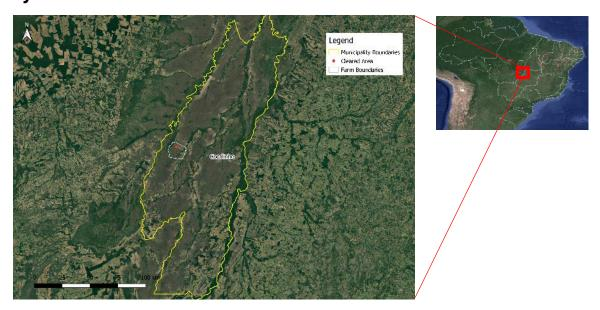
General Information			•
Property; Registry	Fazenda Pira	cicaba	3010603081613
Size (ha); Coordinates	5,243		-44.54460, -11.36682
Land Clearance			
Period of clearing	07 Sep to 21 I	Dec 2019	
Size (ha); Coordinates	205		-44.54662, -11.34496
Inside Forest Code protected areas	No	-	-
Type of vegetation	Forested Sava	anna	
Legal Status			
Embargoes	No	-	
Environmental fines	No	-	-
Natural Reserves	No	-	
Indigenous Lands	No	-	
Priority for biodiversity conservation	No		
Ownership			
Company group		stribution comp	g supply shop in Paulo Afonso, panies in Bahia, Alagoas and Sergipe
Other linked properties		ria (906 ha). In	031 ha. In Santa Rita de Cássia (BA): Riachão das Neves (BA): Fazenda
Supply Chain			
Main commodity	Soy		
Confirmed supply chain relation	No		
Soy Main traders in municipality	Gavillon (46%	%), Copalem (3%	%) and domestic consumption (51%)
Warehouses within 50 km radius		Castilhos (4,900	uses owned by Leandro Volter o MT) and 1 owned by Osvino Ricardi
Supply chain details	-		
Beef Main traders in municipality	JBS (100%)		
Slaughterhouses sourcing from municipality		gional beef proc a in 2017, all loc	cessors sourced cattle from Santa cated in Bahia
Supply chain details	-		
Other supply chain details	-		

Part of Fazenda Piracicaba (around 4,320 ha) is under ownership dispute between the Onias Silva family and Equatorial Transmissora, an energy supply company, and the court has not yet resolved the case (1). Onias Silva is a family of politicians from Juazeiro, Bahia (2). They have family links with Misael Aguilar Silva Neto, a former state deputy in Bahia (2007-2011) (3), and with Misael Aguilar Silva Júnior, former mayor of Juazeiro, Bahia. Misael Aguilar Silva Júnior was condemned in 2011 to return BRL 90,000 to the mayor's office because these funds were inappropriately given to private entities, including the Trade & Agriculture Association of Juazeiro (4).

- (1) https://www.jusbrasil.com.br/processos/213797492/processo-n-8000393-4820188050224-do-tjba
- (2) http://www.araujo.eti.br/descend.asp?numPessoa=13654&dir=genxdir/
- (3) https://www.al.ba.gov.br/deputados/ex-deputado-estadual/910647
- (4) https://www.correio24horas.com.br/noticia/nid/ex-prefeito-de-juazeiro-e-condenado-a-devolver-cerca-de-r-90-mil-aos-cofres-da-cidade/

8. Fazenda São Domingos (Cobiçada Gleba 1/1A) Cerrado Cocalinho (Mato Grosso) biome

Property Location



Yellow border – boundary of Cocalinho (Mato Grosso) / White border – boundary of Fazenda São Domingos (Cobiçada - Gleba 1/1A) / Red dot – location of cleared area



8. Fazenda São Domingos (Cobiçada Gleba 1/1A) Cerrado Cocalinho (Mato Grosso) biome

General Information			
Property; Registry	Fazenda Gleba 1,	a São Domingos (Fazenda Cobiçada /1A)	9050701022610
Size (ha); Coordinates	19,016		-51.42701, -13.79318
Land Clearance			
Period of clearing	o6 Jun	to 02 Dec 2019	
Size (ha); Coordinates	192		-51.43153, - 13.75883
Inside Forest Code protected areas	No		
Type of vegetation	Foreste	d Savanna	
Legal Status			
Embargoes	Yes	Clearance of 210 ha without autho	rization (2016)
Environmental fines	Yes	2 fines for environmental degradation (September 2019)	BRL 556,000
Natural Reserves	No	-	
Indigenous Lands	Yes	Overlaping TI Wedezé (Xavante)	
Priority for biodiversity conservation	No		
Ownership			
Company group	no linke	ed companies found	
Other linked properties		properties, not possible to check to azenda Jussara, Fazenda Cobiçada I	
Supply Chain			
Main commodity	Beef		
Confirmed supply chain relation	Yes		
Soy Main traders in municipality	Gavillor	n (41%) and domestic consumption	(59%)
Warehouses within 50 km radius	km radi owned b	ehouses within 50 km radius, but 30 us, e.g.: 2 owned by Caramuru Alimby Cargill (120,000 MT), 2 owned by owned by COFCO (67,000 MT) and 1 MT)	nentos (135,000 MT), 3 y Louis Dreyfus (115,000
Supply chain details	-		
Beef Main traders in municipality	JBS (91	%), Minerva (2%), Marfrig (2%) and	l others (5%)
Slaughterhouses sourcing from municipality	through	supplier to JBS (Água Boa, Barra d Fazenda Amparo and Fazenda Águ oth owned by Agropecuária Água Pı	a Preta in Cocalinho
Supply chain details	-		

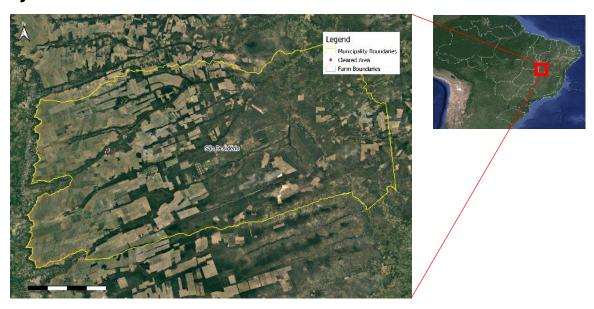
The owner of Fazenda Cobiçada (Gleba 1 and 1A) also owns nine companies in Goiás with a total equity of BRL 80 million (1). The same owner is linked to other farms in Cocalinho (Fazenda Cobiçada I, Fazenda Cobiçada II and Fazenda Jussara). Although we found three embargoed areas linked to the farms Cobiçada I and II, it was not possible to confirm a connection between these embargoes and Fazenda São Domingos (Cobiçada Gleba 1 and 1A).

In 2011, one of the companies linked to Fazenda Cobiçada Gleba 1 and 1A was part of a court case involving the former mayor of Goiânia, Íris Rezende. The prosecution was linked to the acquisition of an under-priced area by the municipality of Goiânia resulting in a loss to the public finances (2). The owner of Fazenda Cobiçada is affiliated with the Sindicato Rural de Cocalinho (3).

- (1) https://www.consultasocio.com/q/sa/claudionor-rodrigues-fernandes
- (2) https://mp-go.jusbrasil.com.br/noticias/2857633/mp-aciona-ex-prefeito-e-empresa-por-improbidade-na-permuta-de-area-publica
- (3) http://www.cocalinhorural.com.br/cocalinhorural/associados.php

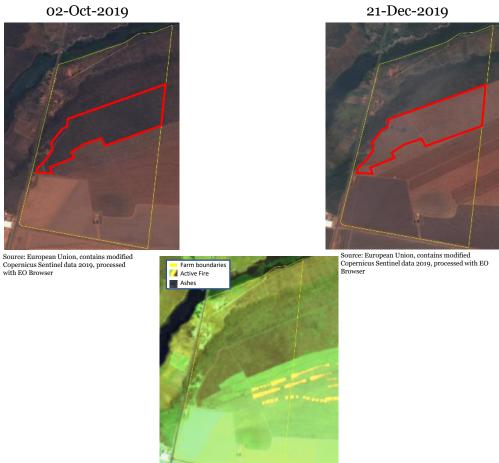
9. Fazenda Santana I São Desidério (Bahia)

Property Location



Yellow border – boundary of São Desidério (Bahia) / White border – boundary of Fazenda Santana I / Red dot – location of cleared area

Alert Imagery (before and after clearance)



Source: European Union, contains modified Copernicus Sentinel data 2019, processed with EO Browser

9. Fazenda Santana I

São Desidério (Bahia)



Property; Registry Fazenda Santana I 229040030 Size (ha); Coordinates 690 -45.94458, -12.8 Land Clearance Period of clearing 02 Oct to 21 Dec 2019 Size (ha); Coordinates 128 -45.94369, -12. Inside Forest Code protected areas No - Type of vegetation Woody-grass Savanna Legal Status Embargoes No - Environmental fines No - Natural Reserves No - Indigenous Lands No - Priority for biodiversity conservation No Ownership Company group no linked companies found Other linked properties 1 bordering property in São Desidério (BA): Fazenda São Geraldo (174 ha) Supply Chain Main commodity Beef and Soy Confirmed supply chain relation No	79867
Land Clearance Period of clearing	79867
Land Clearance Period of clearing	79867
Size (ha); Coordinates 128 -45.94369, -12. Inside Forest Code protected areas No Type of vegetation Woody-grass Savanna Legal Status Embargoes No Environmental fines No Natural Reserves No Indigenous Lands No Priority for biodiversity conservation No Ownership Company group no linked companies found Other linked properties 1 bordering property in São Desidério (BA): Fazenda São Geraldo (174 ha) Supply Chain Main commodity Beef and Soy Confirmed supply chain relation No	
Inside Forest Code protected areas No Type of vegetation Woody-grass Savanna Legal Status Embargoes No	
Type of vegetation Legal Status Embargoes No Environmental fines No No Indigenous Lands Priority for biodiversity conservation Ownership Company group no linked companies found 1 bordering property in São Desidério (BA): Fazenda São Geraldo (174 ha) Supply Chain Main commodity Beef and Soy Confirmed supply chain relation No Woody-grass Savanna Hoody-grass Savanna No	
Embargoes No - Environmental fines No - Natural Reserves No - Indigenous Lands No - Priority for biodiversity conservation No Ownership Company group no linked companies found Other linked properties 1 bordering property in São Desidério (BA): Fazenda São Geraldo (174 ha) Supply Chain Main commodity Beef and Soy Confirmed supply chain relation No	
Embargoes No - Environmental fines No - Natural Reserves No - Indigenous Lands No - Priority for biodiversity conservation No Ownership Company group no linked companies found Other linked properties 1 bordering property in São Desidério (BA): Fazenda São Geraldo (174 ha) Supply Chain Main commodity Beef and Soy Confirmed supply chain relation No	
Environmental fines No - Natural Reserves No - Indigenous Lands No - Priority for biodiversity conservation No Ownership Company group no linked companies found Other linked properties 1 bordering property in São Desidério (BA): Fazenda São Geraldo (174 ha) Supply Chain Main commodity Beef and Soy Confirmed supply chain relation No	
Natural Reserves Indigenous Lands No Priority for biodiversity conservation Ownership Company group no linked companies found 1 bordering property in São Desidério (BA): Fazenda São Geraldo (174 ha) Supply Chain Main commodity Beef and Soy Confirmed supply chain relation No	
Indigenous Lands Priority for biodiversity conservation Ownership Company group no linked companies found Other linked properties 1 bordering property in São Desidério (BA): Fazenda São Geraldo (174 ha) Supply Chain Main commodity Beef and Soy Confirmed supply chain relation No	
Priority for biodiversity conservation Ownership Company group no linked companies found 1 bordering property in São Desidério (BA): Fazenda São Geraldo (174 ha) Supply Chain Main commodity Beef and Soy Confirmed supply chain relation No	
Ownership Company group no linked companies found 1 bordering property in São Desidério (BA): Fazenda São Geraldo (174 ha) Supply Chain Main commodity Beef and Soy Confirmed supply chain relation No	
Company group no linked companies found Other linked properties 1 bordering property in São Desidério (BA): Fazenda São Geraldo (174 ha) Supply Chain Main commodity Beef and Soy Confirmed supply chain relation No	
Other linked properties 1 bordering property in São Desidério (BA): Fazenda São Geraldo (174 ha) Supply Chain Main commodity Beef and Soy Confirmed supply chain relation No	
Other linked properties Geraldo (174 ha) Supply Chain Main commodity Beef and Soy Confirmed supply chain relation No	
Main commodity Confirmed supply chain relation No	
Confirmed supply chain relation No	
Main traders in municipality ADM (23%), Multigrain (17%), Bunge (11%), Amaggi & I Commodities (9%), Cargill (8%), COFCO (4%), others (1 and domestic consumption (27%). In 2017, ranked 2nd i production in Brazil and 1st in Bahia	%)
Warehouses within 50 km radius 135 warehouses, e.g.: 3 owned by Bunge (126,00 MT) an owned by Cargill (45,000 MT)	12
Supply chain details -	
Beef Main traders in municipality JBS (100%)	
Slaughterhouses sourcing from municipality 3 different regional beef processors sourced cattle from Desidério in 2017: 1 in Muquém do São Francisco, 1 in Barreiras and 1 in Brumado, all in Bahia	São
Supply chain details Linked property Fazenda São Geraldo, in São Desidério (directly supplied cattle for fattening to 3 farms in Bahia 2016 and 2017	
Other supply chain details -	

In 2015, the state environmental agency of Bahia authorized the conversion of 600 hectares of native vegetation in Fazenda Santana I for agricultural activities (1).

The owner of Fazenda Santana I is affiliated with the Association of Irrigators of Bahia (AIBA) (2). The family owns a building supply shop in Aparecida de Goiânia (Goiás) (3) and petrol stations in Western Bahia. In 2013, the owner of Fazenda Santana I caused a car accident that killed two people in São Desidério, Bahia (4), and the corresponding court case continues nearly seven years later.

- (1) http://portaldatransparencia.com.br/prefeitura/saodesiderio/?pagina=abreDocumento&arquivo=31ED 04598C4D
- (2) https://aiba.org.br/wp-content/uploads/2016/01/informaiba-Janeiro-2016-1.pdf
- (3) https://www.consultasocio.com/q/sa/leonidas-fernandes-lima
- (4) http://www.infosaodesiderio.com/2013/09/empresario-responsavel-por-tragedia.html



Deforestation and land clearance - Any land use change already classified as loss of native vegetation by deforestation alert systems

Agrarian conflicts - Include conflicts on land tenure, for natural resources (water, forests), slave labor, other crimes, and human right issues

Embargoed areas - Areas where any kind of activity is suspended or not authorized by the Federal Environmental Agency (IBAMA) due to environmental degradation or irregularity

Environmental fines - List of environmental infractions that resulted in fines addressed to the owner of the property where the crimes were found

Forest Code protected areas - Areas defined by the Brazilian Forest Code that have mandatory conservation status in private properties. *Legal Reserves* [80% (Amazonia biome), 35% (Cerrado biome inside Legal Amazon), 20% other areas] and *Permanent Preservation Areas* (*APP*) linked to water and soil conservation (close to river bases, wetlands, slopes, and high hills). The Legal Reserve and APP areas considered in this report are those self-declared within the Environmental Register System "Cadastro Ambiental Rural – CAR". In some cases, the CAR was also used to find information on ownership because even if it is a self-declared document, sometimes, it provides the most recent information on the probable ownership of a property.

Illegal deforestation - Any deforestation event happening without an authorization of the state or federal environmental agency or those that are inside a Legal Reserve or a Permanent Preservation Area (APP)

Natural Reserves - Officially recognized Natural Reserves areas according to the National System of Natural Reserves (SNUC – Sistema Nacional de Unidades de Conservação). The SNUC determines who administrates the area - federal, state or local government, or private owner -, and how the natural resources may be used by whom in each of the natural reserves' categories.

Indigenous lands - Lands under FUNAI (Nacional Foundation for Indigenous People) administration defined as a heritage right of local Indigenous populations where any activity not linked to these groups are not allowed.

Priority for Biodiversity conservation - Brazilian Ministry of Environment (MMA) study listing the Biodiversity hotspots in Brazil and the priority of actions for biodiversity conservation in these areas.

* * *

The Rapid Response program has received support, in part, from the International Climate and Forest Initiative (NICFI) scheme managed by the Norwegian Agency for Development Cooperation (Norad). This report does not necessarily reflect the standpoints of Norad.

The work of Mighty Earth is supported by Waxman Strategies. Waxman Strategies' work on forest conservation is funded in part by Aidenvironment. Waxman is required under 22 U.S.C. § 614 to disclose that this material is distributed on behalf of the aforementioned organization, working under grant from the Norwegian Agency for Development Cooperation. Additional information is on file with the Department of Justice, Washington, D.C.