



Report 8
December 2019



aidenvironment **Waxman**

Executive Summary

This report presents 14 cases of land clearing based on alerts from DETER (System for Monitoring Deforestation on Real Time) and PRODES (Program for Deforestation Calculation) observed between 27 September 2019 and 24 October 2019 in the Brazilian Amazon and Cerrado biomes. Land clearing alerts considered in this report were visually confirmed.

Cleared land per municipality for all cases included in this report (in hectares)

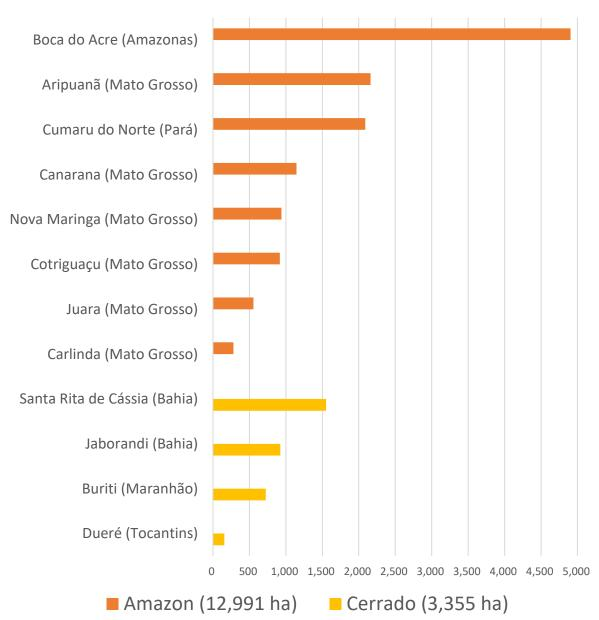



Table of Contents

| | | | • | |
|----|------|-----|-----|----|
| Δm | 1276 | n B | ınr | ne |
| | | | | |

| 1. | Fazenda Novo Macapá - Boca do Acre (Amazonas) | 4 |
|-----|-----------------------------------------------------------------------------|----|
| 2. | Fazenda Sabran - Cumaru do Norte (Pará) | 7 |
| 3. | Fazenda São João - Aripuanã (Mato Grosso) | 10 |
| 4. | Correction on Fazenda Cocal case - Canarana (Mato Grosso) | 12 |
| 5. | Fazenda Lagoa do Alegre IV - Nova Maringá (Mato Grosso) | 13 |
| 6. | Fazenda Tico Tico - Cotriguaçu (Mato Grosso) | 16 |
| 7. | Fazenda Vale do Arinos - Juara (Mato Grosso) | 19 |
| 8. | Fazenda Marca Macho - Aripuanã (Mato Grosso) | 22 |
| 9. | Fazenda Princesa - Carlinda (Mato Grosso) | 24 |
| 10. | Fazenda Krupinski - Aripuanã (Mato Grosso) | 26 |
| | Cerrado Biome | |
| 11. | Fazenda Porto Raso I,II,III,IV,V,VI,VII,VIII - Santa Rita de Cássia (Bahia) | 28 |
| 12. | Fazenda Roberta - Jaborandi (Bahia) | 31 |
| 13. | Fazenda Belém - Buriti (Maranhão) | 34 |
| 14. | Lotes 7. 9 e 9a. Loteamento Dueré - 1 Etapa - Dueré (Tocantins) | 37 |



Yellow border – boundary of Boca do Acre (Amazonas) / White border – boundary of Fazenda Novo Macapá / Red dot – location of cleared area



1. Fazenda Novo MacapáBoca do Acre (Amazonas)

| Gene | ral Information | | | | |
|--------|--------------------------------------------|-----------------------------------------------------------------------------------------------------------------------------------------------------------------------------------------------------------------|---------------------|---------------------------|----------------------|
| Prope | erty; Registry | Fazenda N | Fazenda Novo Macapá | | 230199784345 |
| Size (| ha); Coordinates | 49,722 | | | -69.00812, -8.61310 |
| Land | Clearance | | | | |
| Perio | d of clearing | 03 Aug to | 27 Sep 2019 | | |
| Size (| ha); Coordinates | 4,904 | | | -68.93104 , -8.66561 |
| Inside | e Forest Code protected areas | Yes | 577 | ha inside declared Legal | Reserve |
| Туре | of vegetation | Ombrophi | lous Open Forest | | |
| Legal | Status | | | | |
| Emba | rgoes | No | - | | |
| Envir | onmental fines | No | - | | - |
| Natur | al Reserves | No | - | | |
| Indige | enous Lands | No | - | | |
| Priori | ty for biodiversity conservation | High | | | |
| Owne | ership | | | | |
| Comp | pany group | Batisflor F | lorestal and Agroco | ortex Florestas Tropicais | Participações |
| Othei | r linked properties | 6 properties - total 141,121 ha. In Pauini (AM): Fazenda Novo Macapá (137,190 ha). In Manoel Urbano (AC): Fazenda Nova Macapá Gleba 01 (2,570 ha), 02 (13 ha), 03 (19 ha), 04 (1,008 ha), and 05 (321 ha) | | | |
| Suppl | y Chain | | | | |
| Main | commodity | Timber | | | |
| Confi | rmed supply chain relation | Yes | | | |
| Soy | Main traders in municipality | No info | | | |
| | Warehouses within 50 km radius | 1 warehou | ise owned by Sena | Madureira Municipality | (1,360 MT) |
| | Supply chain details | - | | | |
| Beef | Main traders in municipality | JBS (43%), others (11 | • | (29%), Marfrig (11%), Mi | nerva (6%), and |
| | Slaughterhouses sourcing from municipality | No data | | | |
| | Supply chain details | - | | | |
| | | Company | group owns sawmi | lls and wood processors | in Rondônia and |
| Othe | supply chain details | one of its owners is known as one of the most important businessmans | | | |
| | | within the timber sector in the Amazon region | | | |

1. Fazenda Novo Macapá Boca do Acre (Amazonas)

Amazon biome

Fazenda Novo Macapá is part of Fazenda Seringal Novo Macapá, considered the largest private rural property in Brazil (1). Fazenda Seringal Novo Macapá's 190,210 hectares are distributed among Manoel Urbano (AC), Boca do Acre (AM) and Pauini (AM). The property is operated by Batisflor Florestal, the first company licensed by the Forest Stewardship Council (FSC) to explore mahogany in Brazil (2). The project was authorized by Ibama in 2011 and is licensed for a period of 30 years, through which it is exempt from paying local taxes (3). However, despite projections of major revenues (4), the forestry project is apparently not meeting expectations. In 2018, Fazenda Seringal Novo Macapá submitted a REDD+ project, approved by RINA Services S.p.A. (5).

Batisflor Florestal is a joint venture between the owner of the land, Moacir Eloy Crocetta Batista, and Agrocortex, a group controlled by the Portuguese fund Domínio Capital (6). Carlos Alberto D'Espiney Pinto Ferreira, one of the owners of the fund Domínio Capital, was involved in the Panama Papers scandal (7). Agrocortex is also financed by asset management funds such as Aprovechamientos Dasocráticos Sostenibles, Kendall Develops, R. Capital, and SGPS (8). Agrocortex is managed by Marcos Guilherme Alves Preto, former director of Banco Schahin, sold to BMG in 2011 after accusation of financial crimes committed between 2008 and 2010 (9).

In 2005, the owner of Fazenda Novo Macapá was pointed by public prosecutors of Mato Grosso as being linked to fraud in timber transportation documents (DOF – "Documento de Origem Florestal) (10). As a result, he was imprisoned for a short period of time. In 2016, he was also prosecuted for illegalities on financial operations with the municipality of Vilhena (RO) (11). In 2019, the main destinations of timber exported by Agrocortex were the United States, Canada, the Netherlands, Germany, Belgium, Italy, Denmark, Slovenia, and Turkey.

- (1) http://www.correiocidadania.com.br/politica/13868-incendios-na-amazonia-a-grilagem-de-terras-e-o-coracao-do-problema
- (2) https://contilnetnoticias.com.br/2015/10/isenta-de-icms-agrocortex-vai-faturar-r-135-milhoes-por-ano-com-exploracao-de-madeira/
- (3) https://reporterbrasil.org.br/acre/
- (4) https://www.acreaovivo.com/noticia/madeireira-agrocotex-inicia-trabalhos-com-maior-projeto-de-manejo-florestal/6999
- (5) www.vcsprojectdatabase.org/services/publicViewServices/downloadDocumentById/29941
- (6) http://dominiocapital.com/
- (7) https://offshoreleaks.icij.org/nodes/12140602
- (8) https://www.jusbrasil.com.br/diarios/72725427/dosp-empresarial-08-07-2014-pg-5
- (9) https://epocanegocios.globo.com/Brasil/noticia/2017/04/mpf-denuncia-antigos-executivos-do-banco-schain-por-fraudes.html
- (10) https://www.gazetadigital.com.br/editorias/cidades/mandado-nao-e-cumprido-em-ro/92797
- (11) https://folhadosulonline.com.br/noticias/detalheid/29171



Yellow border - boundary of Cumaru do Norte (Pará) / White border - boundary of Fazenda Sabran / Red dot - location of cleared area

Alert Imagery (before and after clearance)



Source: Sentinel-2 accessed through Global Forest Watch

21-Sep-2019



Source: Sentinel-2 accessed through Global Forest Watch



processed with EO Browser

2. Fazenda Sabran Cumaru do Norte (Pará)

| General Information | | | | 504005000 |
|----------------------------------------|-------------------------------------------------------------------------------------------------------------------------------------------------------------------------------------------------------------------------------------------------------------------|--------------------|----------------------------|-----------------------|
| Property; Registry | Fazenda Sa | abran | | 604026300 |
| Size (ha); Coordinates | 13,692 | | | -51.36801, -9.25350 |
| Land Clearance | | | | |
| Period of clearing | 22 Aug to 21 Sep 2019 | | | |
| Size (ha); Coordinates | 2,089 | ı | | -51.47905 , -9.21082 |
| Inside Forest Code protected areas | Yes | • | ha inside declared Legal | Reserve and APP |
| Type of vegetation | Open Subr | montane Humid F | orest | |
| Legal Status | | | | |
| Embargoes | No | - | | |
| Environmental fines | No | - | | - |
| Natural Reserves | No | - | | |
| Indigenous Lands | No | - | | |
| Priority for biodiversity conservation | High | | | |
| Ownership | | | | |
| Company group | Agropecuá | iria Sabran | | |
| Other linked properties | 7 properties with no found records. In Altamira (PA): Fazenda Itumbiara. in Cumaru do Norte (PA): Fazenda São Domingos and Paraíso do Pará. In Vila Rica (MT): Fazenda Cachoeira. In São José do Xingu (MT): Fazenda Matão. In Anicuns (GO): Fazenda Rio dos Bois | | | |
| Supply Chain | | | | |
| Main commodity | Beef | | | |
| Confirmed supply chain relation | Yes | | | |
| Soy Main traders in municipality | Glencore (| 71%) and Agrex (2 | 29%). Ranks 11th in Pará | |
| Warehouses within 50 km radius | No warehouses within 100 km radius | | | |
| Supply chain details | - | | | |
| Beef Main traders in municipality | JBS (64%), | Xinguara (9%), Fri | gol (9%), Marfrig (3%), a | nd others (15%) |
| Slaughterhouses sourcing from | 17 beef processors sourced cattle from Cumaru do Norte in 2019, e.g.: 3 owned by JBS (Redenção, Santa do Araguaia, and Tucumã), 1 owned by Marfrig (Tucumã), and 1 owned by Mercúrio (Xianguara) | | | |
| municipality | | | | |
| Supply chain details | • . | abran directly sup | plied cattle to a JBS plan | t in Redenção (PA) in |

2. Fazenda Sabran

Cumaru do Norte (Pará)

In 2018, a linked farm, Fazenda Itumbiara in Altamira (PA), had 811 hectares embargoed for illegal deforestation with an environmental fine of BRL 1.2 million (1). The farm owner was also mentioned in a corruption scandal involving the Miranda family, from Tocantins (2), and another one involving the "king of illegal gambling" Carlinhos Cachoeira, within the Monte Carlo Federal Police operation in Goiás (3). Fazenda Sabran has apparently been for sale since 2016 (4).

In 2002, Agropecuária Sabran was listed by CPT (Comissão Pastoral da Terra) as a company linked to labor conditions analogous to slavery of 60 workers (5). The complaint from CPT was not inspected by the Labor Ministry. A supplier of Fazenda Sabran (Fazenda Sonho Meu) had, in 2018, a labur inspection that rescued 12 workers from conditions analogous to slavery. Fazenda Sonho Meu was listed as a "dirty company for slavery" by the Labor Ministry in April 2019. In May 2019, Fazenda Sonho Meu supplied cattle to Fazenda Sabran, who directly supplied a JBS plant in Santana do Araguaia. A linked farm, Fazenda Rio dos Bois in Anicuns, Goiás, is listed in the Brazilian System of Authorized Meat Exporters (SISBOV) (6) as apt to export fresh meat to Europe.

(1) https://servicos.ibama.gov.br/ctf/publico/areasembargadas/ConsultaPublicaAreasEmbargadas.php

(2)

https://www.jornaldotocantins.com.br/polopoly_fs/1.1187744.1480453438!/menu/standard/file/Decisa%CC%830%20STJ.pdf

(3)

https://diariodegoias.com.br/images/stories/documentos/MonteCarlo/2RelatorioCPMICACHOEIRAparte2pag1001a2000.pdf

- (4) https://www.mfrural.com.br/detalhe/fazenda-sabran-no-para-222641.aspx
- (5) http://www.gptec.cfch.ufrj.br/pdfs/tabela_final_trabalhada.pdf
- (6) http://sisbov.agricultura.gov.br/primeira pagina/extranet/SISBOV.html



Yellow border – boundary of Aripuanã (Mato Grosso) / White border – boundary of Fazenda São João / Red dot – location of cleared area



Source: Sentinel-2 accessed through Global Forest Watch

09-Nov-2019



Source: Sentinel-2 accessed through Global Forest Watch

3. Fazenda São JoãoAripuanã (Mato Grosso)

| Gene | ral Information | | | | |
|--------|----------------------------------|----------------------------------------------------------------------|-----------------|--------------------------|---------------------------------------|
| | rty; Registry | Fazenda Sã | ňo loão | | 9010240769024 |
| | na); Coordinates | 2,799 | | | -59.28528, -10.03130 |
| | Clearance | 2,733 | | | 33.20320, 10.00130 |
| Perio | d of clearing | 01 Aug to (| 09 Nov 2019 | | |
| | na); Coordinates | 1,650 | | | -59.27897 , -10.00512 |
| | Forest Code protected areas | Yes | 1,540 | ha inside declared Legal | · · · · · · · · · · · · · · · · · · · |
| Туре | of vegetation | Open Subr | montane Humio | d Forest | |
| Legal | Status | | | | |
| Emba | rgoes | No | - | | |
| Enviro | onmental fines | No | - | | - |
| Natur | al Reserves | No | - | | |
| Indige | enous Lands | No | - | | |
| Priori | ty for biodiversity conservation | High | | | |
| Owne | rship | | | | |
| Comp | any group | JCR Agrope | ecuária | | |
| Other | linked properties | 1 property in Perolândia (GO): Fazenda Mucuripe (934 ha) | | | |
| Suppl | y Chain | | | | |
| Main | commodity | Multiple | | | |
| Confi | med supply chain relation | No | | | |
| Soy | Main traders in municipality | Domestic o | consumption (1 | .00%) | |
| | Warehouses within 50 km radius | No wareho | ouses within 10 | 0 km radius | |
| | Supply chain details | - | | | |
| Beef | Main traders in municipality | | | Minerva (9%), and other | |
| | Slaughterhouses sourcing from | 8 beef processors sourced cattle from Aripuanã in 2019, e.g.: 1 owne | | | - |
| | municipality | by JBS (Jui | na), and 1 own | ed by Marfrig (Tangara d | la Serra) |
| | Supply chain details | - | | | |
| Other | supply chain details | - | | | |

CASE CORRECTION: REMOVAL OF GRIEVANCE

Updated April 2, 2020

4. Fazenda CocalCanarana (Mato Grosso)

Amazon biome

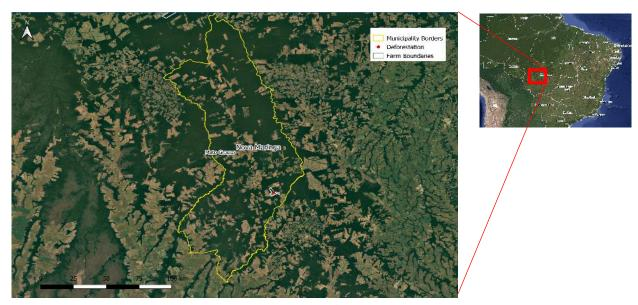
In response to Rapid Response: Soy and Cattle report 8, the traders Bunge, Cargill, and COFCO all confirmed that they source from Fazenda Cocal, owned by the company Bom Futuro. After conversations with both Cargill and a Brazilian NGO, we decided to update this case with new evidence that the deforestation within Fazenda Cocal's Legal Reserve and Permanent Preservation Area (APP) was not for agricultural purposes.

When Cargill responded to report 8 via email, the company had already engaged Bom Futuro about this case of deforestation, as indicated in the company's statement: "When we established a business relationship with this farm in the name Bom Futuro our due diligence did not find indication of illegal activity. Bom Futuro has informed us that what you identified was pruning of eucalyptus tree, because they have a crop-livestock-forestry integration system." Upon performing a second review of the relevant satellite imagery, our team determined that the clearance was not pruning of eucalyptus trees and was indeed clearance of native vegetation, and we also identified fires within the Legal Reserve and APP. We shared this additional evidence with Cargill and asked them to further engage Bom Futuro.

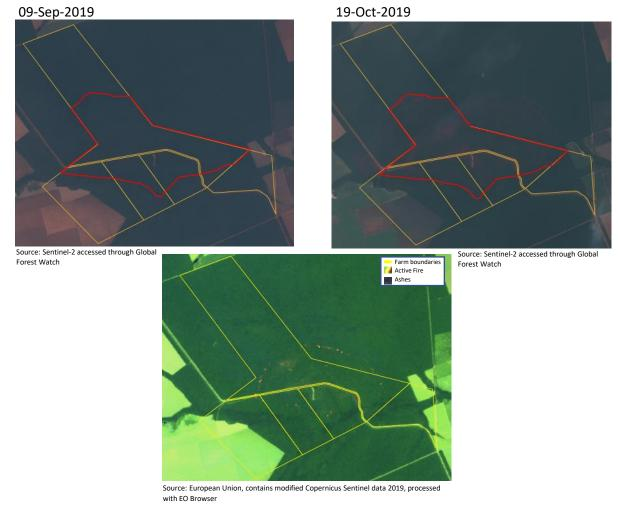
Cargill then provided updated information from Bom Futuro in reference to the deforestation and fires we identified within Fazenda Cocal and noted that the fires began in the neighboring Parque Indígena do Xingu. Cargill wrote via email, "They [Bom Futuro] have indicated that as soon as they became aware of the fires close to their land they sought help from IBAMA. Under guidance from IBAMA they have demonstrated the fires were not intentional and started in the adjacent Parque Indígena do Xingu." We also reached out to a Brazilian NGO that monitors deforestation, and they confirmed that the fires started within this Indigenous territory and spread into neighboring Fazenda Cocal.

Finally, Cargill shared official documentation and maps from both Bom Futuro and IBAMA that demonstrate that the fires began outside Fazenda Cocal and reached the farm about 10 days later. After the fires started, IBAMA asked for Bom Futuro to help limit their spread, so 50 employees assisted with firefighting activities. IBAMA also built a fire break within Fazenda Cocal to prevent the fire from spreading more. Once we received this official documentation from Cargill, we closed this case and determined it to be an illegitimate grievance.

We expect that all traders engage their suppliers in response to cases of deforestation so that they can be adequately addressed. This case demonstrates the importance of traders performing due diligence on cases of deforestation linked to their supply chains, since Bom Futuro's initial response to Cargill did not provide sufficient evidence to remove this case as a grievance.



Yellow border – boundary of Nova Maringá (Mato Grosso) / White border – boundary of Fazenda Lagoa do Alegre IV / Red dot – location of cleared area



5. Fazenda Lagoa do Alegre IV Nova Maringá (Mato Grosso)

| Gene | ral Information | | | | |
|-------|--------------------------------------------|------------------------------------------------------------------------------------------------------------------------------------------------------------------------------------------------------------------------------------------------------------------------------------------------------------------------------------------------------------------------------------------------------------------------------------------------------------------------------|--------------------------------------------|----------------------------------------------------|-----------------------|
| | erty; Registry | Fazenda Lagoa do Alegre IV 63305404658. | | | 6330540465829 |
| | ha); Coordinates | 2,110 | | | -56.94505, -13.11203 |
| | Clearance | _,0 | | | 30.0 .000, 10.11100 |
| | d of clearing | 09 Sep to 3 | 19 Oct 2019 | | |
| | ha); Coordinates | 939 | | | -56.95680 , -13.10481 |
| | Forest Code protected areas | Yes | 939 | ha inside declared Lega | |
| | of vegetation | | montane Humid For | | . reserve |
| | Status | орон осто | | | |
| | rgoes | No | - | | |
| | onmental fines | No | - | | _ |
| | al Reserves | No | - | | 1 |
| | enous Lands | No | - | | |
| | ty for biodiversity conservation | Very high | <u> </u> | | |
| | ership | 10.7 | | | |
| | pany group | | . companies, includi ária / Fenan Group | ng Toscana Agropecuári | a and Fenan |
| Other | · linked properties | 6 properties - total 3,914 ha. In São José do Rio Claro (MT): Fazenda Lagoa do Alegre IV - Área "B" - 2 / Parte 1 (222 ha), Fazenda Lagoa Alegre IV – Área A / Parte 1 (1,029 ha), Fazenda Lagoa do Alegre III – Área "B" / Parte 1 (1,830 ha), and Fazenda Lagoa do Alegre IV - Área "B" - 1 / Parte 1 (200 ha). In Nova Maringá (MT): Fazenda Lagoa do Alegre IV Remanescente - Área "B" / Parte 1 (439 ha), and Fazenda Lagoa do Alegre III - Área "A" / Parte 1 (194 ha) | | | |
| Suppl | y Chain | | | | |
| Main | commodity | Soy | | | |
| Confi | rmed supply chain relation | Yes | | | |
| Soy | Main traders in municipality | ADM (31% others (2% | | ption (27%), Fiagril (21% | %), COFCO (19%), and |
| | Warehouses within 50 km radius | | _ | by COFCO (38,132 MT), I by Tauá Biodiesel (81,4 | - |
| | Supply chain details | Fazenda Lagoa do Alegre III e IV supplied soy to: Indiana Agri Comérce Exportação de Cereais (2019); Minas Cereais Agronegócios(2019); CC International Grains (2019); V. J. Bocolli & Cia (2018); and COFCO International Brasil (2018) | | | ócios(2019); COFCO |
| Beef | Main traders in municipality | JBS (47%), | Marfrig (30%), Mine | erva (9%), Naturafrig (4% | 6), and others (10%) |
| | Slaughterhouses sourcing from municipality | 11 beef processors sourced cattle from Nova Maringá in 2019, e., owned by JBS (Diamantino and Juara), 1 owned by Marfrig (Tang Serra), 1 owned by Minerva (Várzea Grande), and 1 owned by Na (Barra do Bugres) | | arfrig (Tangará da | |
| | Supply chain details | - | | | |
| Other | supply chain details | - | | | |

5. Fazenda Lagoa do Alegre IVNova Maringá (Mato Grosso)

Amazon biome

The owner of Fazenda Lagoa do Alegre IV is involved in soy production, raising and breeding cattle, and real estate. He owns at least 11 companies, including Toscana Agropecuaria, Fenan Agropecuária, Kompass Participações and Fenan Engenharia. The owner of the farm and his wife, a former fiscal auditor in São Paulo, were allegedly involved in illegal enrichment through property appropriation (1). She is nicknamed by the Brazilian press as the 'queen of corruption' (2) and bought 44 properties while using tax evasion schemes and foreign bank accounts to move over BRL 10 million (3, 4).

Fazenda Lagoa do Alegre IV (the farm under alert), along with Fazenda Lagoa do Alegre III, recently supplied soy to COFCO International Brasil (2018) and COFCO International Grains (2019), among other companies (5). From mid-September, fires have occurred in the farm under alert (6). In addition, the total deforestation of 939 hectares falls in the declared Legal Reserve.

⁽¹⁾ www.mpsp.mp.br/portal/pls/portal/!PORTAL.wwpob page.show? docname=2637844.PDF

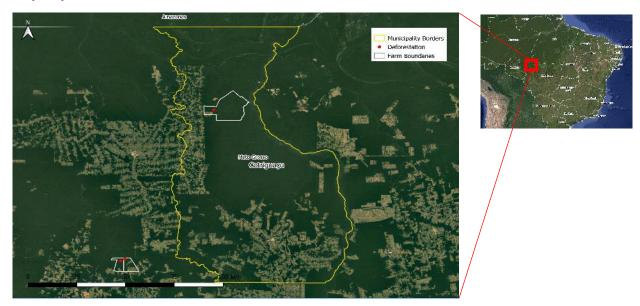
^{(2) &}lt;a href="https://politica.estadao.com.br/blogs/fausto-macedo/desembargador-devolve-aposentadoria-a-rainha-da-corrupcao/">https://politica.estadao.com.br/blogs/fausto-macedo/desembargador-devolve-aposentadoria-a-rainha-da-corrupcao/

^{(3) &}lt;a href="https://g1.globo.com/sp/sao-paulo/noticia/2018/10/18/rainha-dos-fiscais-de-sp-e-alvo-de-acao-de-improbidade-administrativa.ghtml">https://g1.globo.com/sp/sao-paulo/noticia/2018/10/18/rainha-dos-fiscais-de-sp-e-alvo-de-acao-de-improbidade-administrativa.ghtml

^{(4) &}lt;a href="https://g1.globo.com/sp/sao-paulo/noticia/2019/02/05/ex-fiscal-da-fazenda-de-sao-paulo-e-investigada-em-portugal.ghtml">https://g1.globo.com/sp/sao-paulo/noticia/2019/02/05/ex-fiscal-da-fazenda-de-sao-paulo-e-investigada-em-portugal.ghtml

⁽⁵⁾ Undisclosed source

⁽⁶⁾ https://firms.modaps.eosdis.nasa.gov/active_fire/#firms-shapefile



Yellow border – boundary of Cotriguaçu (Mato Grosso) / White border – boundary of Fazenda Tico Tico / Red dot – location of cleared area



6. Fazenda Tico Tico (Passarada)

| Gene | ral Information | | | | | |
|-------------------------|----------------------------------|---------------------------------------------------------------------------------------------------------------------------------------------------------------------------------------------------------------------------------------------------------------------------------------------------------------------------------------------------------------------------------------------------------------------------------------------------------------------------------------------------------------------------------------------------------------------------------------|-----------------------------------------|-------------------------------------------------------------------------------------------------------------|-----------------------|--|
| Prope | erty; Registry | Fazenda Tico Tico 95002577 | | | 9500257774398 | |
| | na); Coordinates | 23,366 | | | -57.77612, -9.22094 | |
| | Clearance | , | | | , | |
| Perio | d of clearing | 03 Aug to 30 Oct 2019 | | | | |
| Size (I | na); Coordinates | 917 | | | -58.84.315 , -9.23191 | |
| Inside | Forest Code protected areas | Yes | 917 | ha inside declared Legal | Reserve and APP | |
| Type | of vegetation | Open Submontane Humid Forest | | | | |
| Legal | Status | | | | | |
| Emba | rgoes | No | - | | | |
| Enviro | onmental fines | No | - | | - | |
| Natur | al Reserves | No | - | | | |
| Indige | enous Lands | No | - | | | |
| Priori | ty for biodiversity conservation | No | - | | | |
| Owne | ership | | | | | |
| Comp | any group | Fabris Cur | timento de Courc | os (in Naviraí, MS) | | |
| Other linked properties | | ha), Fazenda Arara Azul (3,876 ha), Fazenda Canário (3,521 ha), Fazenda Melro (1,877 ha), Fazenda Papagaio (3,936 ha), Fazenda Pardal (972 ha), Fazenda São Rafael (505 ha), Fazenda Tucano Amarelo (834 ha), Lote n° 07 Cedere 08 / Parcela 16 (141 ha), Lote n° 08-B Cedere 08 / Parcela 3 (309 ha), and Lote n° 07 Cedere 08 / Parcela 6 (183 ha). And 6 properties with no found records. In Cotriguaçu (MT): Fazenda Sanga My, Fazenda A2P, and Fazenda Flor do Ypê. In Porto Murtinho (MS): Fazenda Luana and Fazenda São Francisco. In Itaquiraí (MS): Fazenda Iolanda Parte I | | | | |
| Suppl | y Chain | | | | | |
| Main | commodity | Beef | | | | |
| Confi | rmed supply chain relation | Yes | | | | |
| Soy | Main traders in municipality | Domestic (| consumption (100 | 0%) | | |
| | Warehouses within 50 km radius | No wareh | ouses within 100 | km radius | | |
| | Supply chain details | - | | | | |
| Beef | Main traders in municipality | JBS (52%), | Marfrig (34%), Cl | Comercial (4%), Minerv | a (4%), and others | |
| | Slaughterhouses sourcing from | 4 beef pro | cessors sourced | cattle from Cotriguaçu in | 2019, e.g.: 1 owned | |
| | municipality | by JBS (Jui | na) | | | |
| | Supply chain details | through Fa 2018, farm | azenda Sanga MY ns under the same | supplied cattle to a JBS p (under the same owners e ownership sent cattle to cas do Rio Verde | ship) in 2019. In | |
| Other | supply chain details | to two bra stores in B | ands, Rafana and Brazil such as Carr | supplied timber to at lea Mobillare, which sell pro efour, Americanas, Subm Extra, and Casas Bahia | ducts in reatailers' | |

6. Fazenda Tico Tico (Passarada)

Cotriguaçu (Mato Grosso)

Amazon biome

The owners of Tico Tico farm are relatives of a former president of Coopernavi, a sugarcane distillery that owns 25,000 hectares in Mato Grosso do Sul and that was also a shareholder of two slaughterhouses, Frigorífico Amambai and Frigorífico Naviraí. In 2013, these two slaughterhouses were investigated for tax evasion before being bought by JBS (1). The family also owns cattle farms in Sete Quedas and Corumbá (MS).

A linked farm in Cotriguaçu, Lote N 08 Cedere 08, had an area embargoed for environmental reasons in 2012. In another linked property in Nivaraí, there is a current prosecution for the destruction of native vegetation of a permanent preservation area (protected by the Brazilian Forest Code) (2). In Paraguay, were the family owns 10,179 hectares, there is a prosecution for the invasion of a National Park (3). Family members are also being investigated for environmental violations in Porto Murtinho, Mato Grosso do Sul. A family member owns Ganadera San José del Chaco S.A., which is involved in an airplane purchase that connected the traditional Colorado Party to the drug lord Chicharõ (4).

In 2019, linked farms in Cotriguaçu sold timber to at least four sawmills, three of which are linked to products sold in Brazilian retailers. One sawmill, Serraria de Madeiras, owns Maderanit (5), a Brazilian retail chain with stores in four states. Another sawmill, Madecol Indústria e Comércio de Madeiras, supplied Indusparquet, Ditzel & Sanches, Móveis Rafana (6), which sell products in Brazilian retailers such as Carrefour, Americanas, Submarino, Shoptime, Magazine Luiza and Ponto Frio. Finally, Mobillare Indústria de Móveis also sells products in important retailers in Brazil such as Extra, Shoptime, Casas Bahia and Ponto Frio.

 $^{(1) \ \}underline{\text{https://deolhonosruralistas.com.br/deolhonoparaguai/2018/08/24/de-brasiguaio-eleito-no-paraguai-a-prefeitos-do-ms-politicos-tambem-controlam-terras/}$

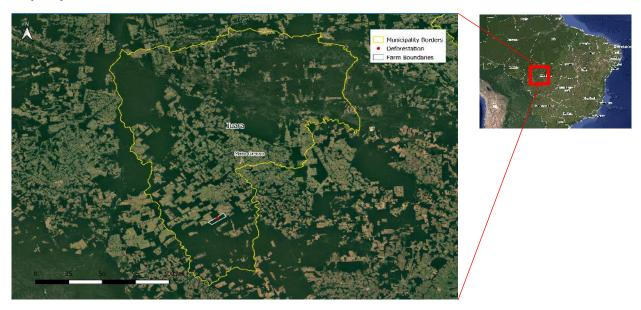
^{(2) &}lt;a href="https://deolhonosruralistas.com.br/2019/07/25/beneficiado-em-nova-bandeirantes-mt-no-caso-dallagnol-invadiu-parque-nacional-no-paraguai/">https://deolhonosruralistas.com.br/2019/07/25/beneficiado-em-nova-bandeirantes-mt-no-caso-dallagnol-invadiu-parque-nacional-no-paraguai/

^{(3) &}lt;u>https://www.ultimahora.com/seam-interviene-establecimiento-zona-del-parque-nacional-rio-negro-irregularidades-n474195.html</u>

^{(4) &}lt;a href="https://deolhonosruralistas.com.br/deolhonoparaguai/2017/11/27/ultima-fronteira-chaco-tem-desmatamento-e-ataque-a-indios-isolados/">https://deolhonosruralistas.com.br/deolhonoparaguai/2017/11/27/ultima-fronteira-chaco-tem-desmatamento-e-ataque-a-indios-isolados/

^{(5) &}lt;a href="https://www.madeiranit.com.br/">https://www.madeiranit.com.br/

⁽⁶⁾ http://www.moveisrafana.com.br/



Yellow border – boundary of Juara (Mato Grosso) / White border – boundary of Fazenda Vale do Arinos / Red dot – location of cleared area

Alert Imagery (before and after clearance)



Source: Sentinel-2 accessed through Global Forest Watch

7. Fazenda Vale do Arinos Juara (Mato Grosso)

| Gene | ral Information | | | | | |
|--------------------------------------------|----------------------------------|---------------------------------------------------------------------------------------------------------------------------------------------------------------------------------------------------------------------------------------------------------|--------------------|---------------------------|-----------------------|--|
| Prope | erty; Registry | Fazenda V | ale do Arinos | | 9011721003668 | |
| Size (| ha); Coordinates | 4,290 | | | -57.67665, -11.70277 | |
| Land | Clearance | | | | | |
| Perio | d of clearing | 03 Aug to 02 Sep 2019 | | | | |
| Size (| ha); Coordinates | 555 | | | -57.67961 , -11.69341 | |
| Inside | Forest Code protected areas | Yes | 555 | ha inside declared Lega | Reserve and APP | |
| Туре | of vegetation | Open Subr | montane Humid Fo | rest | | |
| Legal | Status | | | | | |
| Emba | rgoes | Yes | environmental en | nbargo of 238 ha in 2008 | } | |
| Envir | onmental fines | No | - | | - | |
| Natur | al Reserves | No | - | | | |
| Indige | enous Lands | No | - | | | |
| Priori | ty for biodiversity conservation | Extremely | high | | | |
| Owne | ership | | | | | |
| Comp | pany group | Madeireira | Madeireira Juara | | | |
| Other | linked properties | 2 properties - total 438 ha. In Papanduva (SC): Sítio Palmital (193 ha). In Monte Castelo (SC): Fazenda Encruzilhada (245 ha). And 2 properties with no found records. In Juara (MT): Fazenda Gleba Nevada 1. In Nova Matrinchã (MT): Fazenda Matrinchã | | | | |
| Suppl | y Chain | | | | | |
| | commodity | Beef | | | | |
| | rmed supply chain relation | Yes | | | | |
| Soy | Main traders in municipality | ADM (1009 | %) | | | |
| | Warehouses within 50 km radius | 9 warehou | ısesm e.g.: 3 owne | d by Goiazém Armazéns | Gearis (38,110 MT) | |
| | Supply chain details | - | | • | , | |
| Beef | Main traders in municipality | JBS (56%). | Marfrig (25%), Mir | nerva (6%), and others (1 | 13%) | |
| Slaughterhouses sourcing from municipality | | 12 beef processors sourced cattle from Juara in 2019, e.g.: 3 owned by JBS (Diamantino, Juara, and Juina), 1 owned by Marfrig (Tangará da Serra), and 1owned by Minerva (Várzea Grande) | | | | |
| | Supply chain details | Received cattle from another owned farm, Fazenda Matrincha in No Bandeirantes (MT) and supplied cattle to other 3 farms in Juara and slaughterhouse in Porto dos Gaúchos (MT) between 2018 and 2019 | | | ns in Juara and to a | |
| Other | supply chain details | - | | | | |

7. Fazenda Vale do Arinos

Juara (Mato Grosso)

Amazon biome

In June 2016, a landless worker named Valdomiro Lopes de Lorena was murdered in one of the farms, Gleba Japurinã, where land ownership is disputed by Madeireira Juara and the Dallagnol family. The Dallagnol family is the same family of the public prosecutor Deltan Dallagnol, coordinator of the anticorruption operation "Lava-Jato operation" (1). In 2017, the murder case was reported to the United Nations Human Rights Council as part of the Brazil Universal Periodic Review (UPR), in which one of the partners of Madeireira Juara was mentioned as the crime's mandator (2). This same partner was investigated for illegally carrying weapons. However, in January 2019, before the case could be concluded by the Court, he was murdered in his house in Juara (MT) (3). Another four landless workers were murdered in Gleba Japurinã in the last decade.

In 2008, an IBAMA operation in Mato Grosso embargoed three areas linked to Madeireira Juara: one in Fazenda Vale dos Arinos (the farm under alert) in Juara and two in Fazenda Matrinchã in Nova Bandeirantes (4). These embargoes led the Mato Grosso state prosecutors to request a Court investigation for other linked environmental crimes (5).

The owners of Madeireira Juara also own wood processing companies in Southern Brazil (6). One of these companies is the largest door producer in Brazil, supplying, for instance, Brazilian stores of the French Leroy Merlin (7). They are also exporters of plywood, with the main destinations being the United States, South Korea, and Malaysia.

- (1) https://deolhonosruralistas.com.br/2019/08/04/parana-x-santa-catarina-conheca-os-rivais-do-cla-dallagnol-no-mt-a-familia-fuck/
- (2) https://www.ohchr.org/EN/HRBodies/UPR/Pages/Brindex.aspx
- (3) https://deolhonosruralistas.com.br/2019/07/28/fazenda-disputada-por-tio-de-dallagnol-e-madeireira-teve-camponeses-assassinados/
- $(4) \ \underline{\text{https://servicos.ibama.gov.br/ctf/publico/areasembargadas/ConsultaPublicaAreasEmbargadas.php} \\$
- (5) https://pjedaou.mpmt.mp.br/wp-
- content/uploads/2017/10/12_3_5cbd3da938a56d44726f4dd47fa8f548.pdf
- (6) https://www.consultasocio.com/q/sa/estevao-francisco-fuck
- (7) https://www.consultasocio.com/q/sa/niceto-osmar-fuck?page=1
- (8) https://www.leroymerlin.com.br/folha-de-porta-de-giro-lisa-madeira-angelim-ambos-os-lados-2,1x0,6m-fucksa 85967651



Yellow border – boundary of Aripuanã (Mato Grosso) / White border – boundary of Fazenda Marca Macho / Red dot – location of cleared area



Source: Sentinel-2 accessed through Global Forest Watch

09-Nov-2019



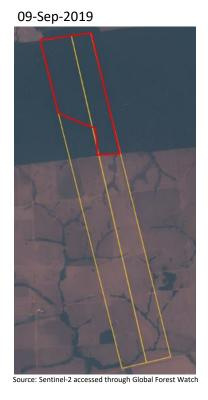
Source: Sentinel-2 accessed through Global Forest Watch

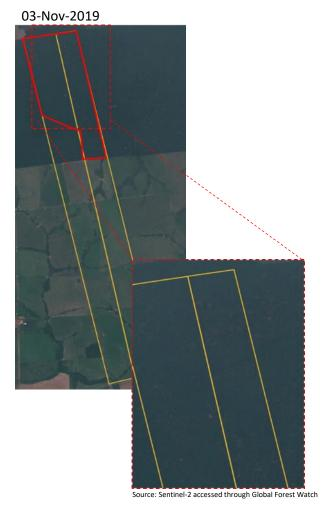
8. Fazenda Marca Macho Aripuanã (Mato Grosso)

| | ral Information | | | | | |
|---------|----------------------------------|-----------------------------------------------------------------------------------|--------------------|---------------------------|----------------------|--|
| Prope | erty; Registry | Fazenda N | 1arca Macho | | 9010160722221 | |
| Size (I | ha); Coordinates | 4,341 | | | -59.23727, -10.03495 | |
| Land | Clearance | | | | | |
| Perio | d of clearing | 01 Aug to | 09 Nov 2019 | | | |
| Size (I | ha); Coordinates | 311 | | | -59.25945 , -9.99994 | |
| Inside | Forest Code protected areas | Yes | 311 | ha inside declared Legal | Reserve and APP | |
| Type | of vegetation | Open Subr | montane Humid F | orest | | |
| Legal | Status | | | | | |
| Emba | rgoes | No | - | | | |
| Enviro | onmental fines | Yes | 1 fine for clearin | g 1,234 ha of native | BRL 515,031 | |
| Natur | al Reserves | No | - | | | |
| Indige | enous Lands | No | - | | | |
| Priori | ty for biodiversity conservation | High | | | | |
| Owne | ership | | | | | |
| Comp | any group | Samed Ser | viços e Diagnósti | cos Médicos | | |
| 0.1 | 1. 1. 1 | 1 properties in Juruena (MT): Fazenda Três Irmãos (8,703 ha). And 1 | | | | |
| Otner | linked properties | property with no found records in Magda (SP): Fazenda São Lucas | | | | |
| Suppl | y Chain | | | | | |
| | commodity | Beef | | | | |
| Confi | rmed supply chain relation | Yes | | | | |
| Soy | Main traders in municipality | Domestic o | consumption (100 | 0%) | | |
| | Warehouses within 50 km radius | No warehouses within 100 km radius | | | | |
| | Supply chain details | - | | | | |
| Beef | Main traders in municipality | JBS (37%), | Marfrig (35%), M | inerva (9%), and others (| 19%) | |
| | Slaughterhouses sourcing from | 8 beef processors sourced cattle from Aripuanã in 2019, e.g.: 1 owned | | | | |
| | municipality | by JBS (Juina), and 1 owned by Marfrig (Tangara da Serra) | | | | |
| | Supply chain details | Fazenda Marca Macho directly supplied cattle to a JBS plant in Juína (MT) in 2018 | | | | |
| Other | supply chain details | - | | | | |
| Julion | Juppi) Silaili actalis | | _ | | | |



Yellow border – boundary of Carlinda (Mato Grosso) / White border – boundary of Fazenda Princesa / Red dot – location of cleared area





9. Fazenda Princesa Carlinda (Mato Grosso)

| Gene | ral Information | | | | |
|------------------------|----------------------------------|-----------------------------------------------------------------------|-----------------------------------------------|-----------------------|--|
| Prope | erty; Registry | Fazenda Pi | rincesa | 9010400926229 | |
| Size (I | na); Coordinates | 988 | | -55.69806, -10.11630 | |
| Land | Clearance | | | | |
| Perio | d of clearing | 09 Sep to 0 | 03 Nov 2019 | | |
| Size (I | na); Coordinates | 280 | | -55.70545, -10.08607 | |
| Inside | Forest Code protected areas | Yes | 280 ha inside declared Lega | Reserve and APP | |
| Type | of vegetation | Open Subr | montane Humid Forest | | |
| Legal | Status | | | | |
| Emba | rgoes | No | - | | |
| Enviro | onmental fines | No | - | - | |
| Natur | al Reserves | No | - | | |
| | enous Lands | No | - | | |
| | ty for biodiversity conservation | Extremely | high | | |
| Owne | | | | | |
| _ | eany group | Agropecuária Zonta | | | |
| | linked properties | 17 properties - total 11,466 ha. All in Carlinda (MT) | | | |
| | y Chain | | | | |
| | commodity | Beef and Soy | | | |
| | rmed supply chain relation | Yes | | | |
| Soy | Main traders in municipality | COFCO (10 | | | |
| | | 7 warehouses, e.g.: 2 owned by Armazéns e Cerealista Guarita (38,669 | | | |
| | Warehouses within 50 km radius | | ned by GS Armazéns Gerais (16,690 MT), | and 1 owned by | |
| | | Conab (6,200 MT) | | | |
| - 0 | Supply chain details | - | | 6. (5.4) | |
| Beef | Main traders in municipality | JBS (81%), others (8% | CP Comercial (4%), Vale Grande (4%), Ma 5) | arfrig (3%), and | |
| | | 8 beef pro | cessors sourced cattle from Carlinda in 2 | 019, e.g.: 2 owned by | |
| | Slaughterhouses sourcing from | JBS (Colider and Alta Floresta), 2 owned by Marfrig (Tangará da Serra | | | |
| municipality and Parar | | | atinga), and 2 owned by Vale Grande (Ma | atupá and Nova | |
| | | Canaã do Norte) | | | |
| | | | iria Zonta directly supplied cattle to a JBS | · | |
| | Supply chain details | Florestra (MT) in 2019 and to a Vale Grande plant in Nova Canaã do | | | |
| | | Norte (MT |) in 2018 | | |
| Other | supply chain details | - | | | |

In 2016, Agropecuária Zonta was investigated by the Labor Prosecution Office of Mato Grosso for a working norms violation linked to unproper sanitary and work conditions for its employees (1) and one agreement was signed for the resolution of these irregularities (2).

In July 2017, a police operation found five restricted weapons in Fazenda Zonta (3) and the owner of Agropecuária Zonta was convicted in 2018 for illegal gun bearing (4).

(1)

 $\frac{https://cosmos.mpt.mp.br/sga/seam/docstore/document.seam;jsessionid=TMxFW+3GSMNcvpGxQJDFSBKj?docld=1\&cid=2270332$

- (2) https://cosmos.mpt.mp.br/sga/seam/docstore/document.seam?docId=1&cid=2270351
- $(3) \ \underline{\text{https://tj-mt.jusbrasil.com.br/jurisprudencia/656895856/apelacao-apl-40308420178110007319712018-mt/inteiro-teor-656895866?ref=juris-tabs}$
- (4) http://sistemadje.tjmt.jus.br/publicacoes/10184-2018%20C7%20Comarcas%20-




Yellow border – boundary of Aripuanã (Mato Grosso) / White border – boundary of Fazenda Krupinski / Red dot – location of cleared area



O2-Sep-2019

Source: Sentinel-2 accessed through Global Forest Watch



Source: European Union, contains modified Copernicus Sentinel data 2019, processed with EO Browser

10. Fazenda KrupinskiAripuanã (Mato Grosso)


| Gene | ral Information | | | | | |
|----------------------------|----------------------------------|-----------------------------------------------------------------------------------------------------------------------------------------------------------------------------------------------------------------------------------------------------------------------------------------------------------------------------------------|-----------------------------------------------------------------|------------------------------------|--|--|
| Prope | erty; Registry | Fazenda Kı | rupinski | 9010160396910 | | |
| | na); Coordinates | 1,347 | | -59.26253, -10.64631 | | |
| Land | Clearance | | | | | |
| Perio | d of clearing | 21 Aug to (| 02 Sep 2019 | | | |
| Size (I | na); Coordinates | 201 | | -59.25665 , -10.64980 | | |
| Inside | Forest Code protected areas | Yes | 201 | ha inside declared Legal Reserve | | |
| Туре | of vegetation | Open Subr | nontane Humid Forest | | | |
| Legal | Status | | | | | |
| Emba | rgoes | No | - | | | |
| Enviro | onmental fines | No | - | - | | |
| Natur | al Reserves | No | - | | | |
| Indige | enous Lands | No | - | | | |
| Priori | ty for biodiversity conservation | No | | | | |
| Owne | ership | | | | | |
| Comn | aany group | At least 12 | companies, including l | Krupinski Group and Mercosul | | |
| Comp | any group | Madeiras | | | | |
| Other | linked properties | 7 properties - total 7,716 ha. All in Aripuana (MT): Fazenda Santa Clara (2,373 ha), Fazenda Morena (1,210 ha), Sítio Cruz de Malta (1,985 ha), Lote 67 (363 ha), Chácaras Santo Antônio (244 ha), and Sítio Água Limpa (176 ha). And 2 properties no found records. In Colniza (MT): Fazenda Guariba. In Aripuanã (MT): Fazenda Morena | | | | |
| Suppl | y Chain | | | | | |
| Main | commodity | Beef | | | | |
| Confi | rmed supply chain relation | Yes | | | | |
| Soy | Main traders in municipality | Domestic o | consumption (100%) | | | |
| | Warehouses within 50 km radius | No wareho | ouses within 100 km ra | dius | | |
| | Supply chain details | - | | | | |
| Beef | Main traders in municipality | JBS (37%), | Marfrig (35%), Minerva | a (9%), and others (19%) | | |
| | Slaughterhouses sourcing from | 8 beef pro | cessors sourced cattle | from Aripuanã in 2019, e.g.: 1 | | |
| | municipality | | owned by JBS (Juina), and 1 owned by Marfrig (Tangara da Serra) | | | |
| | Supply chain details | Fazenda Kı (MT) in 20 | | ied cattle to a JBS plant in Juína | | |
| Other supply chain details | | Supplied timber to a sawmill of Madeira Flor do Valle linked to Ditzel & Sanchez that exports wood products to Canadá, Iceland, France, India, Italy, Russia, South Africa, South Korea, Spain and United States | | | | |

In 2013, the farm owner was sued by Madeireira Zeni after allegedly invading 170 hectares of the Gleba Vale de Aripuanã (1). The owner of Krupinski Group is one of the founding members of Cooperativa Agropecuária Morena (Coopamor) (2). Krupinski Group (3) is active in the timber sector in Mato Grosso and Rondônia, and also in Capitão Leônidas Marques and Cascavel in Paraná (4). In 2018, Fazenda Krupinski directly supplied cattle to a JBS plant in Juína (MT) and to Fazenda Morena, which is also a hub for supplying cattle to regional slaughterhouses, including the JBS plant in Juína (MT).

- (1) https://www.escavador.com/diarios/701124/DJMT/comarcas-1-2-e-3-entrancia/2018-08-23?page=538
- (2) http://www.coopamor.com.br/p/sobre-cooopamor.html
- (3) http://mercosulmadeiras.com.br/#
- (4) www.facebook.com/mercosulmadeiras/



Yellow border – boundary of Santa Rita de Cássia (Bahia) / White border – boundary of Fazenda Porto Raso I, II, III, IV, V, VI, VII, VIII / Red dot – location of cleared area



11. Fazenda Porto Raso I,II,III,IV,V,VI,VII,VIII Santa Rita de Cássia (Bahia)

| Gene | ral Information | | | | | | |
|----------------------|--------------------------------------------|-----------------------------------------------------------------------------------------------------------------------------------------------------------------------------------|------------------------|-------------------------|-----------------------|--|--|
| Prope | erty; Registry | Fazenda P | orto Raso I,II,III,IV, | V,VI,VII,VIII | 3010940217926 | | |
| Size (| ha); Coordinates | 8,769 | | | -44.41028, -11.08557 | | |
| Land | Clearance | | | | | | |
| Perio | d of clearing | 02 Sep to 2 | 17 Sep 2019 | | | | |
| Size (| ha); Coordinates | 1,552 | | | -44.40961 , -11.12021 | | |
| Inside | e Forest Code protected areas | No | - | - | | | |
| Туре | of vegetation | Forested S | Savanna | | | | |
| Legal | Status | | | | | | |
| Emba | rgoes | No | - | | | | |
| Envir | onmental fines | No | - | | - | | |
| Natur | al Reserves | Yes | APA do Rio Preto | | | | |
| Indige | enous Lands | No | - | | | | |
| Priori | ty for biodiversity conservation | Extremely | Extremely high | | | | |
| Owne | ership | | | | | | |
| Comp | any group | Vale do Ri | o Preto and Olinda | dos Gerais Agropecuária | 3 | | |
| Other | linked properties | 3 properties in Bahia - total 19,292 ha. In São Desidério: Fazenda Olinda II (133 ha) and Fazenda Tropical III (1,054 ha). In Riachão das Neves: Fazenda Olinda (18,105 ha) | | | | | |
| Suppl | y Chain | | | | | | |
| | commodity | Beef | | | | | |
| Confi | rmed supply chain relation | Yes | | | | | |
| Soy | Main traders in municipality | Bunge (10 | 0%) | | | | |
| | Warehouses within 50 km radius | 1 warehou | use owned by Osvir | no Ricardi (unknown cap | acity) | | |
| | Supply chain details | - | | | | | |
| Beef | Main traders in municipality | JBS (100%) |) | | | | |
| | Slaughterhouses sourcing from municipality | No data | | | | | |
| Supply chain details | | Received cattle from 15 different farms in 2019, including Fazenda Olinda in Riachão das Neves (BA) with 1 environmental embargo and 1 environmental fine | | | | | |
| Other | supply chain details | - | | | | | |
| | | | | | | | |

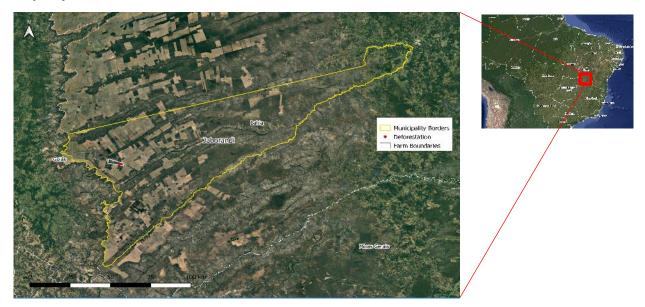
11. Fazenda Porto Raso I,II,III,IV,V,VI,VII,VIII Santa Rita de Cássia (Bahia)

The owner of both companies, Vale do Rio Preto and Olinda dos Gerais Agropecuária, is the former executive director of Companhia Siderurgica Nacional (CSN), Brazil's largest steel manufacturer (1). In 2017, he also became the operations manager of Casa de Pedra mine, in the city of Congonhas (MG). In March 2019, satellite images found cracks in Congonhas' dam, leading the Minas Gerais State Attorney to recommend the removal of 2,500 inhabitants who live nearby the dam (2). The dam in Congonhas is five times larger than Brumadinho's dam, which ruptured and killed 249 people in January 2019 (3). CSN didn't compy with the judicial decision. In November 2019, the State Justice blocked BRL 3 million to guarantee that the company pays for school and nursery for affected communities (4).

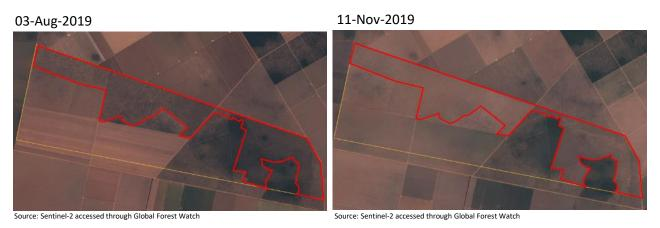
In September 2019, the owner of Vale do Rio Preto, together with three other executives from CSN, was indicted in a Court case by the Federal Attorney General's office for the discharge of industrial residues in the Paraíba do Sul river in Rio de Janeiro (RJ) without the appropriate licenses (5).

CSN is also involved in land conflicts in the Matopiba region through its affiliated company Companhia Florestal do Brasil. In 2016, the group announced a USD 540 million investment in a forestry project in Piauí, converting 175,000 hectares of native Cerrado into soy and eucalyptus plantations (6). A partner in business for two other linked farms in Bahia, Fazenda Olinda in Riachão das Neves and Fazenda Olinda II in São Desidério, appears to be one of the main regional agribusiness actors. Fazenda Olinda received cattle from Fazenda Porto Raso and sent it to the slaughterhouse Frigorífico Regional de Barreiras in Barreiras.

- (1) http://www.focoregional.com.br/Noticia/eneas-diniz-deixa-diretoria-de-producao-da-cs
- (2) https://www.hojeemdia.com.br/horizontes/ap%C3%B3s-negar-retirada-de-moradores-csn-quer-retomar-discuss%C3%B5es-sobre-seguran%C3%A7a-em-congonhas-1.703674
- (3) https://www1.folha.uol.com.br/cotidiano/2019/01/tensao-cresce-em-congonhas-mg-cidade-com-area-urbana-colada-a-barragem.shtml
- (4) https://www.em.com.br/app/noticia/gerais/2019/11/01/interna_gerais,1097855/tj-nega-recurso-e-csn-tera-que-garantir-expediente-de-creche-e-escola.shtml
- (5) https://avozdacidade.com/wp/concluida-para-sentenca-a-denuncia-do-mpf-contra-csn-e-seus-diretores-por-crime-ambiental/
- (6) https://cidadeverde.com/blogdascidades/80555/csn-vai-investir-r-540-milhoes-em-empreendimentos-no-piaui



Yellow border – boundary of Jaborandi (Bahia) / White border – boundary of Fazenda Roberta / Red dot – location of cleared area



12. Fazenda Roberta Jaborandi (Bahia)

| General Information | | | | | | | |
|----------------------------------------|--------------------------------------------|--------------------------------------------------------------------------------------------------------------------------------------------------------------------------------------------------------------------------------------------------------------------------------------------------------------------------------------------------------------------------------------------|-----------------------------------------------------|---|-----------------------|--|--|
| | | Fazenda Roberta | | | 2292290311860 | | |
| Property; Registry | | 2,304 | | | -45.94952, -14.16232 | | |
| Size (ha); Coordinates Land Clearance | | 2,304 -45.94952, -14.16232 | | | | | |
| | | 03 Aug to 11 Nov 2010 | | | | | |
| Period of clearing | | 03 Aug to 11 Nov 2019 924 -45.91604 , -14.46556 | | | | | |
| Size (ha); Coordinates | | | | • | -45.91604 , -14.46556 | | |
| | Forest Code protected areas | No data | | | | | |
| | Type of vegetation | | Forested Savanna | | | | |
| | Status | | | | | | |
| Emba | | No | - | | | | |
| | onmental fines | No | - | | - | | |
| | al Reserves | No | - | | | | |
| Indigenous Lands | | No | - | | | | |
| | Priority for biodiversity conservation | | Extremely high | | | | |
| Owne | ership | | | | | | |
| Comp | Company group | | Estreito Agropecuária and Rio Pratudão Agropecuária | | | | |
| Other linked properties | | 5 properties - total 1,619 ha. In Jacaraú (PB): Fazenda Paulista e Maravilha (611 ha); in Mamanguape (PB): Fazenda Tabu Gleba I e II (154 ha) and Fazenda Jaçanã (408 ha); in Mataracá (PB): Sítio Nicolau (123 ha); and in Pureza (RN): Fazenda Esperança (323 ha). And 2 properties with no found records. In Jaborandi (BA): Fazenda Correntina and Fazenda Rio Pratudão | | | | | |
| Suppl | y Chain | | | | | | |
| Main | commodity | Multiple | | | | | |
| Confi | rmed supply chain relation | No | | | | | |
| Soy | Main traders in municipality | Cargill (57%), Caramuru (10%), Bunge (3%), and domestic consumption (30%). In 2017, ranked 7th in soy production in Bahia. | | | | | |
| | Warehouses within 50 km radius | 18 warehouses, e.g.: 2 owned by Multigrain (22,000 MT) | | | | | |
| | Supply chain details | - | | | | | |
| Beef | Main traders in municipality | JBS (80%) and Frigosul (20%) | | | | | |
| | Slaughterhouses sourcing from municipality | No data | | | | | |
| | Supply chain details | - | | | | | |
| Other supply chain details | | - | | | | | |

12. Fazenda Roberta Jaborandi (Bahia)

Registered in Recife (PE), Rio Pratudão Agropecuária is controlled by José Ranulfo da Costa Queiroz Neto and his brothers-in-law Frederico Meira de Vasconcelos and José Vicente Meira de Vasconcelos Neto. The three businessmen own sugarcane and coconut plantations in the states of Pernambuco, Paraíba and Rio Grande do Norte, and soy and cotton farms in Bahia. In the 1990s they founded the Rota Premium group, the main distributor of Land Rover vehicles in the Northeastern region (1).

In 1997, José Ranulfo was elected president of Sindaçúcar in Pernambuco, one of the main employers' unions in the sugarcane sector (2). He is the main heir of a family of sugar mill landlords. In 1975, his father, Joel de Albuquerque Queiroz, purchased the distillery Usina Salgado, in Ipojuca (PE), with a total plantation area of 14,000 hectares. In 2007, 2,000 workers occupied the distillery protesting for the labor debts held by the company, surpassing BRL 200 million at the time (3).

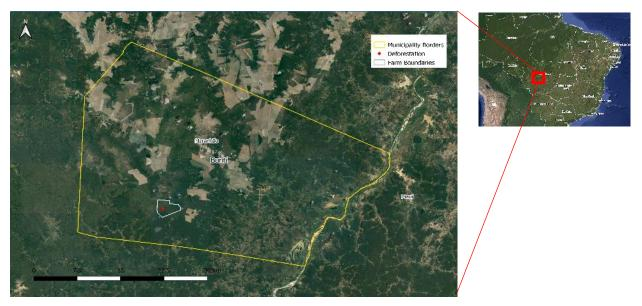
In 2006, 111 workers were rescued from labor conditions similar to slavery in Fazenda Correntina, owned by Rio Pratudão Agropecuária (4). Because of this rescue operation, in 2008, Rio Pratudão was listed by the Brazilian Labor Ministry as a "dirty company for slavery labour" (5). In 2010, after paying its debts to the rescued workers, the company was removed from the Labor Ministry list (6).

In the harvest season between 2013 and 2014, Rio Pratudão Agropecuária estimated revenue from soy and corn plantations in Western Bahia was BRL 23 million (7).


In 2016, José Vicente Meira de Vasconcelos Neto was prosecuted for illegal deforestation of an Atlantic rainforest area in Mamanguape (PB) linked to coconut plantations (8).

- (1) http://www.revistanegociospe.com.br/materia/Rota-de-negocios
- (2) http://www.sindacucar.com.br/ingles/sindacucar.html
- (3) https://www.cptne2.org.br/index.php/publicacoes/noticias/noticias/1772-dois-mil-trabalhadores-ocupam-usina-salgado-em-ipojuca
- (4) https://reporterbrasil.org.br/2006/05/cento-e-onze-trabalhadores-sao-resgatados-no-oeste-baiano/
- (5) https://reporterbrasil.org.br/2008/07/pecuaristas-usineiros-e-carvoeiros-entram-para-a-lista-suja/
- (6) https://reporterbrasil.org.br/2010/07/governo-divulga-atualizacao-da-quot-lista-suja-quot-do-trabalho-escravo/
- (7) http://testes.sistemafaep.org.br/sistemafaep/trabalho-duro-para-enriquecer-com-lavouras
- (8)

https://www.trf5.jus.br/data/2016/04/PJE/08073431320154050000 20160420 70909 40500004088607.pdf



Yellow border – boundary of Buriti (Maranhão) / White border – boundary of Fazenda Belém / Red dot – location of cleared area



| Genera | l Information | | | | | |
|------------------------------|------------------------------|----------------------------------------------------------------------------|-----------------------------------------------------------------------------|----------------------|--|--|
| Property; Registry | | Fazenda Belém | | 1050400032719 | | |
| Size (ha); Coordinates | | 914 | | -43.06947, -3.97637 | | |
| Land Cl | earance | | | | | |
| Period of clearing | | 17 Sep to 17 Oct 2019 | | | | |
| Size (ha); Coordinates | | 724 | | -43.07415 , -3.97668 | | |
| Inside Forest Code protected | | No data | | | | |
| Type of vegetation | | Wooded Savanna | | | | |
| Legal St | tatus | | | | | |
| Embarg | goes | No | - | | | |
| Environmental fines | | No | - | - | | |
| Natural Reserves | | Yes | APA dos Morros Garapenses | | | |
| Indigenous Lands | | No | - | | | |
| Priority for biodiversity | | Very high | | | | |
| Owners | ship | | | | | |
| Company group | | Itapuama Agro Industrial e Serviços / Grupo João Santos | | | | |
| | | 4 properties - total 6,603 ha. In Buriti (MA): Brejão (2,851 ha), Brejão - | | | | |
| Other II | Other linked properties | | Parte 1 (2,685 ha), Brejão - Parte 2 (165 ha), and Belém - Parte 1 (902 ha) | | | |
| Supply | Chain | | | | | |
| Main commodity | | Sugarcane | | | | |
| Confirm | ned supply chain relation | No | | | | |
| Soy | Main traders in municipality | Domestic Consumption (100%). In 2017, ranked 13th in soy production in | | | | |
| l lv | | Maranhão. | | | | |
| V | Varehouses within 50 km | 27 warehouses, e.g.: 1 owned by SLC Agrícola (3,591 MT), 1 owned by | | | | |
| ra | adius | a e Comércio (12,983 MT) | | | | |
| S | supply chain details | - | | | | |
| Beef N | Main traders in municipality | No info | | | | |
| S | laughterhouses sourcing | 1 beef processor (Matadouro Francisco de Changas Machado) sourced | | | | |
| fı | rom municipality | unicipality cattle from Buriti in 2018 | | | | |
| S | supply chain details | - | | | | |
| Other supply chain details | | - | | | | |

13. Fazenda BelémBuriti (Maranhão)

Fazenda Belém is part of Grupo João Santos, a conglomerate that has businesses in nine Northeast Brazilian states. Its main activity is construction/cement, next to sugar and alcohol production, pulp and paper, transportation, mining, and communication (1). Grupo João Santos was once composed of 47 companies, but many of them became inactive after the company's bankruptcy. Out of the 11 factories owned by the group, nine are currently closed (2).

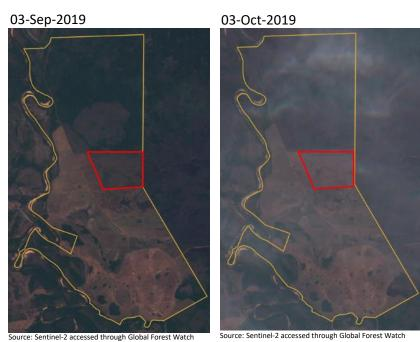
Turnover of Itapuama Agro Industrial e Serviços, owner of Fazenda Belém, was USD 5.16 million in 2018, with 451 employees. Its shareholders are Nassau Administração e Participações Ltda and the brothers Pereira Dos Santos (3). Itapuama is involved with 961 cases of labor infractions (4). Cases include, but are not limited to, the expulsion of landless workers in 2003 (5); the listing on the slave labor list of Fazenda Terra Nova, owned by Itapicuru Agro Industrial in Tuntum (MA) (6); and accusations of delays in employee salaries and vacations in 2016 (7). Since its bankruptcy, the Grupo São João also accumulated debts with its former workers (8, 9). There are indications of land appropriation and insecure land tenure related to the company's sugarcane property Fazenda Brejão in Maranhão (10).

The deforestation alert points to illegal deforestation inside the Natural Reserve (APA) dos Morros Garapenses.

- (1) https://www.istoedinheiro.com.br/noticias/negocios/20100812/disputa-por-imperio/41421
- (2) https://valor.globo.com/empresas/noticia/2018/09/14/briga-entre-herdeiros-acirra-crise-do-grupo-cimenteiro-joao-santos.ghtml
- (3) https://orbis.bvdinfo.com
- (4) https://www.escavador.com/sobre/26668776/itapuama-agro-industrial-e-servicos-ltda
- (5) https://www.social.org.br/relatorio2003/relatorio004.htm
- (6) https://www.cptne2.org.br/index.php/publicacoes/noticias/7-cpt-regional-rondonia.html
- (7) http://www.acheisudoeste.com.br/arquivo/05/2016/18
- (8) http://cmcoelhoneto.ma.gov.br/noticias/noticias/exibe/0019045-vereador-mohabe-branco-reforca-criticas-do-descaso-com-trabalhadores-pelo-grupo-joao-santos
- (9) https://observatoriodoscocais.com/vitoria-trabalhadores-do-grupo-joao-santos-recebem-primeira-parcela-de-acordo-apos-venda-da-fazenda-cajulandia/
- $(10) \ \underline{\text{https://www.brasildefato.com.br/2017/02/10/no-maranhao-posseiros-tem-suas-terras-ameacadas-por-latifundiarios/}$



Yellow border – boundary of Dueré (Tocantins) / White border – boundary of Lotes 7, 9 e 9a, Loteamento Dueré - 1 Etapa / Red dot – location of cleared area



Source: European Union, contains modified Copernicus Sentinel data 2019, processed with EO Browser

14. Lotes 7, 9 e 9a, Loteamento Dueré - 1 Etapa Dueré (Tocantins)

Cerrado biome

| Gene | ral Information | | | | | |
|------------------------------------|----------------------------------|-------------------------------------------------------------------------------|-------------------------------------------------------|-----------------------------|-----------------------|--|
| Property; Registry | | Fazenda Três Irmãos III (Lotes 7, 9 e 9a, Loteamento | | | | |
| | | Dueré - 1 Etapa) | | | 9240240031829 | |
| Size (ha); Coordinates | | 3,069 | | | -49.74433, -11.18630 | |
| Land | Clearance | | | | | |
| Perio | d of clearing | 03 Sep to 03 Oct 2019 | | | | |
| Size (ha); Coordinates | | 155 | | | -49.73894 , -11.18370 | |
| Inside Forest Code protected areas | | Yes | 12 | ha inside declared Legal Re | serve | |
| Type of vegetation | | Savanna Park | | | | |
| Legal | Status | | | | | |
| Emba | rgoes | No | - | | | |
| Environmental fines | | Yes | 1 fine for clearing native vegetation BRL 9,6 million | | | |
| Natur | al Reserves | No | - | | | |
| Indige | enous Lands | No | - | | | |
| Priori | ty for biodiversity conservation | Very high | Very high | | | |
| Owne | ership | | | | | |
| Comp | any group | LH Empreendimentos Imobiliários | | | | |
| | | 4 properties - total 9,516 ha. In Duaré (TO): Lotes 7, 9 e 9a, Loteamento | | | | |
| | | Dueré - 1 Etapa (3 registrations of 3,031 ha, 3,034 and 3,031 ha). In Aliança | | | | |
| | | do Tocantins (TO): Fazenda Três Irmãos (402 ha). And 5 properties with | | | | |
| Other | linked properties | no found records. In Gurupi (TO): Leilo Corte Leilões, Leilão Especial Leio | | | | |
| | | Corte e Agropecuária Paraíso, and Condomínio Três Irmãos. In Dueré | | | | |
| | | (TO): Fazenda Três Irmãos III. In Crixás do Tocantins (TO): Fazenda Três | | | | |
| | | Irmãos | | | | |
| Suppl | y Chain | | | | | |
| Main | commodity | Beef | | | | |
| Confi | rmed supply chain relation | Yes | | | | |
| Soy | Main traders in municipality | Domestic consumption (100%) | | | | |
| | Warehouses within 50 km radius | 25 warehouses, e.g.: 2 owned by Marcelo Pedro de Moraes (552,610 MT), | | | | |
| | | 1 owned by Armazém Gerais Morro da Pedra (68,689 MT), and 1 owned | | | | |
| | | by Cobrape (36,450 MT) | | | | |
| | Supply chain details | - | | | | |
| Beef | Main traders in municipality | | | es de Carne de Gurupi (COO | PERFRIGU) (75%), Boi | |
| | | Brasil (24%), and others (1%) | | | | |
| | Slaughterhouses sourcing from | 3 beef processors sourced cattle from Dueré in 2019, e.g.: 1 owned by | | | | |
| | municipality | | operfrigo (Gurupi) | | | |
| | | Fazenda Três Irmãos III indirectly supplied cattle to a Minerva plant in | | | | |
| | Supply chain details | Araguaina (TO) through Fazenda Esmeralda II in 2018 and through Rancho | | | | |
| | | Alegre in 2 | 019 | | | |
| Other supply chain details | | - | | | | |

The owner of Fazenda Três Irmãos III (under alert) owns three other cattle farms and several other properties (some overlap could exist between properties, which may be registered under different names). Cattle from Fazenda Três Irmãos III indirectly supplied Minerva's slaughterhouse in Araguaina (Tocantins), through Fazenda Esmeralda II and Rancho Alegre in 2018 and 2019 (1). The owner of the farm under alert is also owner of a real estate notary's office in Gurupi (2) and was elected as part of the 2014 Board (alternate fiscal council) of the syndicate of rural landowners of the same city (3). NASA detected fires in the farm under alert in October 2019 (4).

- (1) Cattle transfer data
- (2) https://anoregto.com.br/cartorios-do-tocantins and marlene oficiala.pdf
- (3) http://www.atitudeto.com.br/durante-posse-joao-claudio-fala-sobre-projetos-para-o-sindicato-rural
- (4) https://firms.modaps.eosdis.nasa.gov/active_fire/#firms-shapefile

Glossary

Deforestation and land clearance - Any land use change already classified as loss of native vegetation by deforestation alert systems

Agrarian conflicts - Include conflicts on land tenure, for natural resources (water, forests), slave labor, other crimes, and human right issues

Embargoed areas - Areas where any kind of activity is suspended or not authorized by the Federal Environmental Agency (IBAMA) due to environmental degradation or irregularity

Environmental fines - List of environmental infractions that resulted in fines addressed to the owner of the property where the crimes were found

Forest Code protected areas - Areas defined by the Brazilian Forest Code that have mandatory conservation status in private properties. *Legal Reserves* [80% (Amazonia biome), 35% (Cerrado biome inside Legal Amazon), 20% other areas] and *Permanent Preservation Areas* (*APP*) linked to water and soil conservation (close to river bases, wetlands, slopes, and high hills). The Legal Reserve and APP areas considered in this report are those self-declared within the Environmental Register System "Cadastro Ambiental Rural – CAR". In some cases, the CAR was also used to find information on ownership because even if it is a self-declared document, sometimes, it provides the most recent information on the probable ownership of a property.

Illegal deforestation - Any deforestation event happening without an authorization of the state or federal environmental agency or those that are inside a Legal Reserve or a Permanent Preservation Area (APP)

Natural Reserves - Officially recognized Natural Reserves areas according to the National System of Natural Reserves (SNUC – Sistema Nacional de Unidades de Conservação). The SNUC determines who administrates the area - federal, state or local government, or private owner -, and how the natural resources may be used by whom in each of the natural reserves' categories.

Indigenous lands - Lands under FUNAI (Nacional Foundation for Indigenous People) administration defined as a heritage right of local Indigenous populations where any activity not linked to these groups are not allowed.

Priority for Biodiversity conservation - Brazilian Ministry of Environment (MMA) study listing the Biodiversity hotspots in Brazil and the priority of actions for biodiversity conservation in these areas.

* * * *

The Rapid Response program has received support, in part, from the International Climate and Forest Initiative (NICFI) scheme managed by the Norwegian Agency for Development Cooperation (Norad). This report does not necessarily reflect the standpoints of Norad.

The work of Mighty Earth is supported by Waxman Strategies. Waxman Strategies' work on forest conservation is funded in part by Aidenvironment. Waxman is required under 22 U.S.C. § 614 to disclose that this material is distributed on behalf of the aforementioned organization, working under grant from the Norwegian Agency for Development Cooperation. Additional information is on file with the Department of Justice, Washington, D.C.