



Report 17
September 2020



aidenvironment **Waxman**

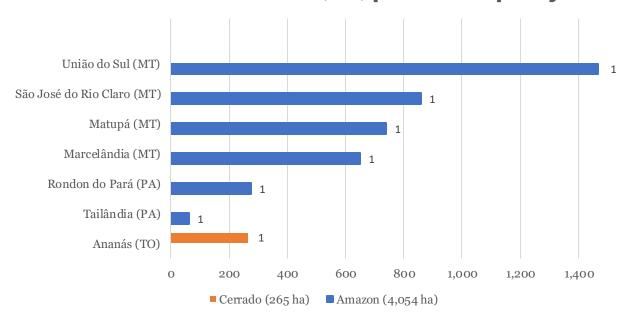
Executive Summary

The seven deforestation cases selected for this Rapid Response report highlight the clearing of native vegetation linked to the cattle supply chain, particularly to the Brazilian meatpacker JBS. All but one case are linked to JBS either directly or indirectly. These findings align with a recent report from Chain Reaction Research on JBS, estimating that JBS's total deforestation footprint may be as high as 200,000 ha in its direct supply chain and 1.5 million ha in its indirect supply chain (1).

One case is located in the Cerrado biome in Tocantins state and in six are located in municipalities in the Amazon biome (in Mato Grosso and Pará state.) The cases cover a total clearance of 4,319 ha of native vegetation (4,054 ha in the Amazon biome and 265 ha in the Cerrado biome.)

The seven cases of native vegetation clearance presented in this report were selected through the analysis of deforestation alerts data from DETER (Brazil's System for Monitoring Deforestation in Real Time) and PRODES (Brazil's Program for Deforestation Calculations) observed between May 24, 2020 and July 21, 2020. Native vegetation clearance alerts considered in this report were visually confirmed.

Cases and clearance (ha) per municipality



(1) https://chainreactionresearch.com/report/jbs-outsized-deforestation-in-supply-chain-covid-19-pose-fundamental-business-risks/

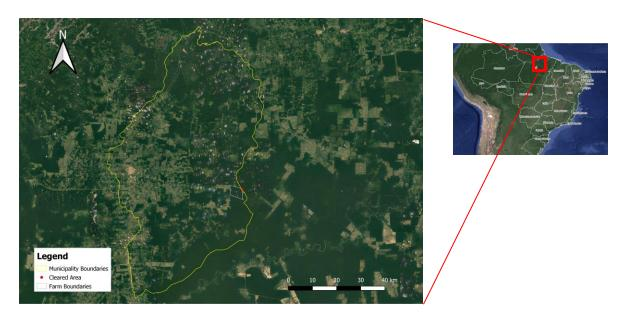
Table of Contents

Amazon biome

1.	Fazenda Arizona I - Tailândia (Pará)	4
2.	Fazenda Santa Edwirgens / Fazenda Rafael Rondon do Pará (Pará)	7
3.	Fazenda Morena - Marcelândia (Mato Grosso)	10
4.	Fazenda Chapadão - Matupá (Mato Grosso)	13
5.	Fazenda Floresta Ramada I, II, III, IV and V (Fazenda Califórnia) - União do Sul (Mato Grosso)	16
6.	Fazenda Timauã - São José do Rio Claro (Mato Grosso)	19
	Cerrado biome	
7.	Fazenda União - Ananás (Tocantins)	22

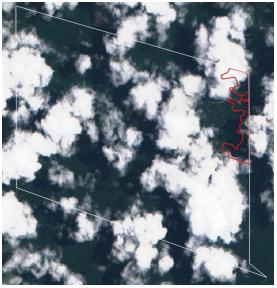
1. Fazenda Arizona I Tailândia (Pará)

Property Location




Y ellow border – boundary of Tailândia (Pará)/White border – boundary of Fazenda Arizona I / Red dot – location of cleared area

26 March 2020



Source: European Union, contains modified Copernicus Sentinel data 2020, processed with EO Browser

08 August 2020



Source: European Union, contains modified Copernicus Sentinel data 2020, processed with EO Browser

1. Fazenda Arizona I Tailândia (Pará)



General I	nformation				
Property; Registry; CAR			nda Arizona I		9999890149073
Property; K	tegistry; CAR	CAR	PA-1507953-DF86D5E9	129D4068BF	35558A3028E35D8
Size (ha); Co	oordinates	2,20	7		-48.55564, -3.01416
Land Clea	rance				
Period of cl	earing	26th	March 2020-8th August 202	20	
Size (ha); Co	oordinates	63			-48.53700, -3.01031
Inside Fore	est Code protected areas	Yes	46 ha insi	de declared L	egal Reserve
Type of veg	etation	Omb	rophilous Dense Forest		
Legal Stat	us				
Embargoes		No	-		
Environme	ntal fines	Yes	1 fine for illegal clearing of n	ativevegetati	ion in 2000 BRL 72,000
Natural Res	serves	No	-		
Indigenous	Lands	No	-		
Priority for	biodiversity conservation	Very	High		
Ownershi	ip				
Company g	roup	Jopa	ım Madeiras		
Other linke	d properties	5 other properties, totaling 15,804 ha. In Tomé-Açu (PA): Fazenda Arizona II (2,178 ha), Fazenda Arizona III (2,318 ha), Fazenda Califórnia (1,387 ha), Fazenda Juariz (5,562 ha). In Tailândia (PA): Unnamed property (4,359 ha)			
Supply Ch	ain		1 1 7 (1,00)		
Main comm	nodity	Beef	and Timber		
Confirmed s certainty, as	supply chain link, level of nd trader	Yes	И	/ledium	JBS, Mercúrio
Soy Main e	exporters (municipality)	Dom	estic consumption (100%)		
Wareh radius			rehouseowned by Cooperation	va Dos Agricu	ıltores da Regiao de
Supply	y chain details	-			
Beef Main e	exporters (municipality)	Merc	cúrio (65%), JBS (2%)		
	eipality	own	fferent meat processors sour ed by Mercúrio (Castanhal - F	PA)	,
Fazenda Arizona I indirectly supplied cattle to one slaughterhowned by Mercúrio (Castanhal - PA) in 2019 through Fazend Viçosa II (Paragominas - PA), Fazenda Joaima (Paragominas Fazenda Rio das Pedras (Mãe do Rio - PA), Fazenda Santa Fé Supply chain details Luzia do Pará - PA) and Fazenda Boa Vista (Floresta do Aragominas Fazenda Boa Vista (Floresta do Aragominas Fazenda Santo Onofre (PA)) and one other slaughterhouse owned by Mercúrio (Casta in 2019 through Fazenda Nazaré and Fazenda Santo Onofre (PA)					nrough Fazenda Viçosa e (Paragominas - PA), cenda Santa Fé (Santa oresta do Araguaia - PA). owned by JBS (Marabá - Iercúrio (Castanhal - PA)
Other supp	ly chain details		oer company Jopam Madeira	s is located in	nside Fazenda Arizona I

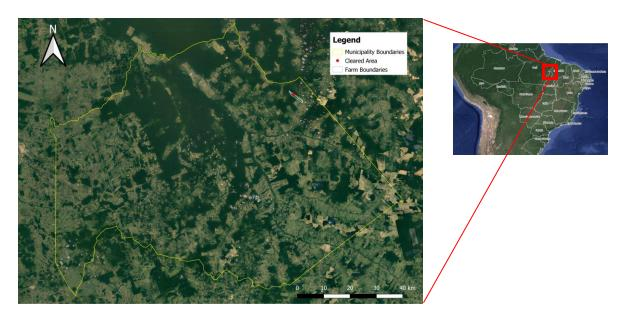
1. Fazenda Arizona I Tailândia (Pará)

This case likely represents legal deforestation as there is government authorization for the deforestation of 187 ha in the northeast border of Fazenda Arizona I in Tomé-Acu, Pará. The authorization is valid until October 2020 (1). Nevertheless, the farm has faced other accusations of illegal deforestation. Fazenda Arizona I is partly owned (50%) by Jaldecy Pancieri, who ran for vice-mayor in the Tomé-Acu district elections (2) and is linked to several environmental violations. In 2012, a federal prosecutor requested the cancellation of a land title associated with Jaldeev and Juracy Pancieri and a plan for forest management in Fazenda Arizona (3). In 2019, a federal court convicted both to pay an BRL 2,470,973 for the illegal deforestation of 1,882 ha on the farm (4). Moreover, there has been a land conflict over the ownership of an unnamed property in Tomé-Acú between Juracy Pancieri and a group who allegedly invaded the land (5). In 2013, Jaldecy, then president of a Timber Producers' Association in Pará (Simava), led demonstrations against Ibama when the environmental agency denounced 182 timber companies for illegal development in the Amazon (6). Jaldecy is the owner of Jopam Madeiras, a timber company based in the same location as Fazenda Arizona I (7). The property under alert also has indirect cattle links to JBS and Mercurio.

- (1) Autorização para supressão vegetal.pdf, retrieved from https://www.semas.pa.gov.br
- (2) http://divulgacandcontas.tse.jus.br/divulga/#/candidato/2008/14422/05592/10143/bens
- (3) https://trf-i.jusbrasil.com.br/jurisprudencia/24813303/conflito-de-competencia-cc-55340320134010000-pa-0005534-0320134010000-trf1/inteiro-teor-112365331?ref=juris-tabs
- (4) https://processual.trfi.jus.br/consultaProcessual/processo.php?proc=200539000084282&secao=3900
- (5) https://www.jusbrasil.com.br/diarios/20153100/pg-517-diario-de-justica-do-estado-do-para-dipa-de-29-09-2010
- $(6) \, https://politica.estadao.com.br/noticias/geral, madeireiros-contestam-dados-de-sonegacao-apontados-pelo-ibama, 2003 1129 p3 6619$
- (7) https://casadosdados.com.br/solucao/cnpj/jopam-madeiras-ltda-05726302000165

2. Fazenda Santa Edwirgens / Fazenda Rafael Rondon do Pará (Pará)

Property Location



Y ellow border – boundary of Rondon do Pará (Pará)/White border – boundary of Fazenda Santa Edwirgens/Fazenda Rafael / Red dot – location of cleared area

07 December 2019



Source: European Union, contains modified Copernicus Sentinel data 2020, processed with EO Browser

29 July 2020



Source: European Union, contains modified Copernicus Sentinel data 2020, processed with EO Browser

2. Fazenda Santa Edwirgens / Fazenda Rafael Rondon do Pará (Pará)



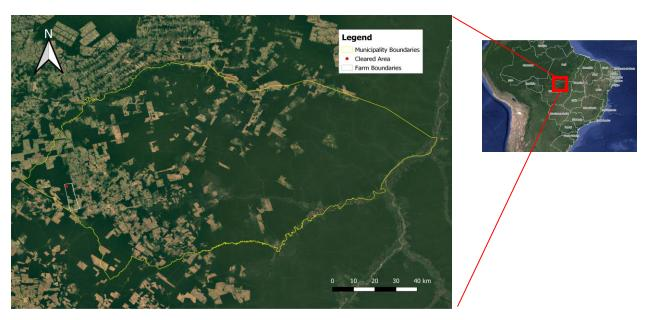
Gene	eral Information						
D	. D GAD	Fazeno	da Santa Edwir	gens / Fa	zenda Rafael	196964479	
Prope	erty; Registry; CAR	CAR PA-1506187-27D89F34759F4D7287			B795D7546B8FBF25		
Size (ha); Coordinates	542				-48.17622, -4.26950	
Land	l Clearance						
Perio	dofclearing	7 th De	cember 2019-2	29th July	2020		
Size (ha); Coordinates	275				-48,18389,-4.26235	
Insid	e Forest Code protected areas	No		-	-		
Type	ofvegetation	Ombro	philous Dense	Forest			
Lega	lStatus						
Emba	irgoes	No		-			
Envir	onmental fines	No		-		-	
Natur	ral Reserves	No		-			
Indig	enous Lands	No		-			
Prior	ity for biodiversity conservation	Extren	nely high				
Own	ership						
Comp	oany group	Agrop	ecuária Bom So	ssego			
Other	Other linked properties		6 other properties, totaling at least 1,302 ha. All in Rondon do Pará (PA): Fazenda Talita (299 ha); Fazenda Monte Cristo (176 ha); Fazenda Rafael (327 ha); Fazenda Santa Edwirgens (205 ha); Fazenda Norte Sul (195 ha) and Fazenda Boa Vista (unknown size)				
Supp	oly Chain						
	<u> </u>	Beef					
	rmed supply chain link, level of inty, and trader	Yes			Medium	JBS, Mercúrio	
		Domes	stic consumpti	on (100%	6)		
	Warehouses within 50 km radius	1 ware	house owned b	y Santo A	Antonio da Ba	rra (20,680 MT)	
	Supply chain details	-					
Beef	Main exporters (municipality)	Mercú	rio (40%), JBS	(16%), M	Iasterboi (3%)	
	Slaughterhouses sourcing from municipality	28 different meat processors sourced from Rondon do Pará in 2019, rome.g. one owned by JBS (Marabá-PA), one owned by Mercúrio (Castanhal - PA), and one owned by Masterboi (Sao Geraldo do Araguaia - PA)					
	Supply chain details	A linked property, Fazenda Norte Sul in Rondon do Pará - PA indirectly supplied one slaughterhouse owned by JBS (Rendenção - PA) and one slaughterhouse owned by Mercúrio (Castanhal - PA) through Fazenda Matolândia (São Domingos do Capim - PA) and Chácara Uberaba (Santana do Araguaia - PA)					
Other	supply chain details	-					

2. Fazenda Santa Edwirgens / Fazenda Rafael Rondon do Pará (Pará)

The owner of the farm under alert, Deodalto José Ferreira, is a politician and doctor. Since 2018, he has been the State Deputy of Rio de Janeiro (1). In 2016, he also ran for mayor in Belford Roxo (RJ) (2). Deodalto declared ownership of six rural properties in Rondon do Pará in the Deputy's election process. Between 2014 and 2018, he doubled his property value, from BRL 241,757 in 2014 to BRL 527,080 in 2018 (3, 4). Deodalto also appears in a federal investigation that identifies deputies of the Rio de Janeiro assembly who are suspected of taking part in a corruption scheme "Rachadinha." In this scheme, staff from Deodalto's Deputy office were allegedly obligated to give part of their wages back to him. His wife is also suspected of taking part in the scheme that collected around BRL 16 million. The same investigation names Flavio Bolsonaro, the son of the current Brazilian President Jair Bolsonaro (5). The Electoral Prosecutor's Office filed a lawsuit against Deodalto for an alleged illegal political campaign in the 2014 elections (6). Deodalto's brother and co-owner of the hospital Belford Roxo, Flávio Campos Ferreira, was elected mayor of Paracambi (RJ) in 2004. He served for only five months before he was prosecuted for bribing voters in exchange for sterilization surgeries in the hospital (7). In 2017, he was nominated as the Secretary of Government of Paracambi (8). Deodalto José Ferreira owns 50 percent of Agropecuária Bom Sossego, a cattle raising company based in Nova Monte Verde (MT) that was closed in 2018 for failing to disclose their financial statements to the tax authorities (9).

- (1) http://www.alerj.rj.gov.br/Deputados/PerfilDeputado/380?AspxAutoDetectCookieSupport=1
- (2) https://extra.globo.com/noticias/rio/doutor-deodalto-quer-priorizar-saude-educacao-se-for-eleito-prefeito-de-belford-roxo-20154858.html
- (3) http://divulgacandcontas.tse.jus.br/divulga/#/candidato/2014/680/RJ/190000002136/bens
- (4) http://divulgacandcontas.tse.jus.br/divulga/#/candidato/2018/2022802018/RJ/190000609011/bens
- (5) https://g1.globo.com/rj/rio-de-janeiro/noticia/2018/12/21/saques-em-dinheiro-de-pessoas-ligadas-a-alerj-chegaram-a-r-7-milhoes-em-2016.ghtml
- (6) https://www.jusbrasil.com.br/diarios/93265251/tse-05-06-2015-pg-100?ref=serp
- (7) https://pgr.jusbrasil.com.br/noticias/143481022/pre-rj-flavio-campos-e-deodalto-ferreira-sao-denunciados-por-captação-ilicita-de-sufragio
- ${\bf (8) https://gl.globo.com/rj/rio-de-janeiro/noticia/2019/02/01/deputado-que-toma-posse-no-rj-foi-socio-de-clinica-condenada-por-erro-medico.ghtml}$
- (9) http://cnpj.info/Agropecuaria-Bom-Sossego-Ltda-Nova-Monte-Verde-MT

Property Location



Y ellow border – boundary of Marcelândia (Mato Grosso)/ White border – boundary of Fazenda Morena / Red dot – location of cleared area



3. Fazenda Morena Marcelândia (Mato Grosso)

Gene	eral Information						
D	. D GAD	Fazen	da Morena			9020981255120	
Prope	erty; Registry; CAR	CAR MT-5105580-344117F8707A442090F0E8C7F1C6334E					
Size (ha); Coordinates	5,236				-54.67999, -11.04530	
Land	l Clearance						
Perio	d of clearing	26th F	ebruary 2020-5	th July 2	020		
Size (ha); Coordinates	650	-54.69	818, -11.0	00336		
Insid	e Forest Code protected areas	Yes	650 ha inside d	leclared I	Legal Reserve	e and APP	
Туре	ofvegetation	Ombrophilous Forest transition					
Lega	lStatus						
Emba	rgoes	No		-			
Envir	onmental fines	No		-		-	
Natui	ral Reserves	No		-			
Indig	enous Lands	No		-			
Prior	ity for biodiversity conservation	No					
Own	ership						
Comp	oany group					Morro Alto (both registered in Ponta	
Other	Other linked properties		3 other properties, totaling 14,030 ha. In Cotriguaçu (MT): Fazenda Stringhetta (1,040 ha). In Marcelândia (MT): Fazenda Morro Alto (2,990 ha). In Colider (MT): Fazenda Ranchão (10,000 ha)				
Supp	oly Chain						
Main	commodity	Beef a	nd Timber				
	rmed supply chain link, level of inty, and trader	Yes			High	JBS, Vale Grande	
Soy	Main exporters (municipality)	COFC) (100%)				
	Warehouses within 50 km radius	3 warehouses, e.g. 1 ownedby COFCO (84,450 MT)					
	Supply chain details	Fazenda Ranchão in Colíder-MT (similar ownership) supplied so COFCO in 2019 and soy to Bunge and Cargill in 2018					
Beef	Main exporters (municipality)	JBS (7	7%), Marfrig (69	%), Vale C	Grande (4%)		
	Slaughterhouses sourcing from municipality	6 different meat processors sourced from Marcelandia in 2010 e.g.					
	Supply chain details	The property is registered for cattle production. Fazenda Mor directly supplied two slaughterhouses owned by JBS (Colider Floresta) and one slaughterhouse owned by Vale Grande (Ma 2018/2019					
Other supply chain details		timbe Castro Ltda, I Alves Feros De Ar	r to the followin o Brites Eireli - E Pérola Indústria De Souza E Lima walza Indústria I tefatos De Made	g sawmill pp, V.S.I , Comérci a Ltda - Ej E Comérc iras Eirel	s in July and Indústria E C io E Exportaç pp, Madeirei io Ltda Epp, I i, Guarnieri I	da Morena supplied August 2020: Denis omércio De Madeiras ão De Madeiras Ltda, ra Guaraciaba Ltda Epp, Porta Da Frente Indústria ndustrial Madeireira dos Mato Grosso Ltda	

3. Fazenda MorenaMarcelândia (Mato Grosso)

Fazenda Morena cleared 650 ha in a Legal Reserve and APP area between 26th February 2020 and 5th July 2020 and is registered for cattle and timber production. In 2018/2019, the farm directly supplied two slaughterhouses owned by JBS (Colider and Alta Floresta) and one slaughterhouse owned by Vale Grande (Matupa.) Moreover, in July and August 2020, the farm supplied timber to numerous sawmills, including Laminados Mato Grosso Ltda (1). This latter company supplied Compewit Compensados and Schlindwein in 2020. In 2019, Compewit exported timber to US companies like Richmond International Forest Products and Northwest Hardwoods Inc. Schlindwein is the largest door manufacturer and its products can be found in leading retail chains like Magazine Luiza (2). Moreover, the owners of the farm under alert own another property, Fazenda Ranchão in Colíder-MT, that supplied soy to COFCO in 2019 and soy to Bunge and Cargill in 2018 (3). One of the owners of Fazenda Morena was the co-founder of Macrofertil, a fertilizer distributor based in Ponta Grossa, Paraná (4). In 2011, the company was acquired by Louis Drevfus Commodities (LDC), leading the French multinational to jump from 3 to nearly 10 percent of market share in fertilizer distribution in Brazil (5). Furthermore, the owners of the farm under alert are partners in several companies, such as a logistics company called Velobras/Fertimodal based in Paraná (6) (7).

- (1) Invoices from undisclosed source
- (2) https://www.magazineluiza.com.br/marcas/Schlindwein/
- (3) Invoices from undisclosed source
- (4) https://www.gazetadopovo.com.br/economia/setor-comemora-data-com-eventos-em-todo-o-estado-ahnzoi7q8hy3ip4m1g431v426/
- (5) https://www.gazetadopovo.com.br/economia/ldc-compra-macrofertil-e-passa-a-fabricar-fertilizantes-56s2vcz6waexio63h94rezlu6/
- (6) https://cnpis.rocks/cnpi/08603423000108/morro-alto-investimentos-ltda.html
- (7) http://velobras.com.br/

Property Location



Y ellow border – boundary of Matupá (Mato Grosso)/ White border – boundary of Fazenda Chapadão / Red dot – location of cleared area



4. Fazenda Chapadão Matupá (Mato Grosso)

Amazon biome

Cono	ralInformation						
Gene	rai i i i i orii auoii	Fazanda Cha	nadão			0060040040070	
Prope	rty; Registry; CAR	Fazenda Chapadão 9260940342079 CAR MT-5105606-CFC3E916337C42DBA02204043115666D					
	na); Coordinates	5,525			-54.	04951, -9.76341	
	Clearance						
	dofclearing		20-14th August 202				
	na); Coordinates	740		00,-9.80003			
	e Forest Code protected areas	Yes 740 ha inside declared Legal Reserve and APP					
	ofvegetation	Ombrophilo	us Open Forest				
	Status	h -					
Emba	rgoes	No	-		. ~ 1		
	onmental fines	Yes (other links)	1 fine in a linked pr Norte - MT for ille vegetation in 2002	gal clearing of		BRL 113,250	
	al Reserves	No	-				
	enous Lands	Yes	Next to TI Paraná				
	ty for biodiversity conservation	No					
Own	ership						
Comp	any group	different citi bankruptcy)	.grícola, Boa Espera es, under bankrupto / Grupo Bom Jesus	cy), Bom Jesus	Agropecuá	ária (under	
Other	linked properties	Grupo Bom Jesus and Guimarães Agrícola own at least 330,000 ha in Mato Grosso and Bahia. Linked owners' family members own 9 other properties, totaling at least 5,430 ha. In Matupá (MT): Fazenda Sorriso (unknown size). In Sorriso (MT): Fazenda Pirapó (unknown size), Fazenda Santa Luzia (unknown size). In Lucas do Rio Verde (MT): Fazenda Guimarães (480 ha), Fazenda Cedro I, II, II, IV (3,810 ha). In Peixoto de Azevedo (MT): Fazenda Santa Margarida (unknown size). In Tapurah (MT): Fazenda Divina Dourada (530 ha). In Nova Ubiratã (MT): Fazenda JPI (260 ha). In Poxoréu (MT): Fazenda Santa Cruz (350 ha).					
Supp	ly Chain						
	commodity	Beef and Soy					
Confir	rmed supply chain link, level of	Yes		High	IRC Mino	erva, Marfrig	
certai	nty, and trader	1 68		Tilgii	JDS, MIIIIC	riva, maring	
Soy	Main exporters (municipality)), Amaggi (36%)				
	Warehouses within 50 km radiu	s-					
	Supply chain details	2019	padão directly supp	·			
Beef	Main exporters (municipality)		6), JBS (21%), Vale				
	Slaughterhouses sourcing from municipality	4 different meat processors sourced from Matupá in 2019, e.g. two owned by JBS (Colider - MT, Diamantino - MT), two owned by Vale Grande (Matupá - MT, Nova Canaã do Norte - MT)					
	Supply chain details	indirectly sur Sorriso (Mat slaughterhou slaughterhou	y is registered for ca pplied, through two upá - MT) and Faze uses owned by JBS (use owned by Miner uses owned by Marf	farms under s nda Pirapó (So Diamantino, F va (Várzea Gra	similar own orriso – MT Barra do Ga ande), and t	ership: Fazenda '), cattle to two rças), one two	
Other	supply chain details	Fazenda Chapadão is also registered for crop production (soy, rice, and corn). The farm supplied timber to the following sawmills in 2020: Léo Madeiras Eireli - Me, Indústria E Comércio De Madeiras Madelotto Eireli, Fenikys Madeiras Eireli, Suprema Esquadrias De Madeira Ltda - Epp, and Serraria E Comércio B - 3 Ltda					

4. Fazenda ChapadãoMatupá (Mato Grosso)

Fazenda Chapadão is involved in crop, timber, and cattle production. The farm indirectly supplied cattle to JBS, Minerva, and Marfrig in 2018/2019, transferring the cattle through two farms under similar ownership. Moreover, it directly supplied soy to Bunge, Amaggi, and Cargill in 2019, and timber to several sawmills in 2020 (1). One of them, Léo Madeiras Eireli, supplied timber waste to FS Bioenergia's ethanol plant in Sorriso (MT). This company is a joint venture between the Summit Agricultural Group (USA) and Tapajós Participações (Brazil), the first Brazilian ethanol producer using corn instead of sugarcane (2). Fazenda Chapadão has a valid permit for timber extraction until April 2021 (3). The owner of the farm under alert owns agribusiness company Boa Esperança Agropecuária, which is part of Grupo Bom Jesus. The company went bankrupt from 2016 to 2019, after accumulating debts of BRL 2.6 billion. Grupo Bom Jesus own 240,000 ha in Mato Grosso and Bahia (4, 5). They also own Guimarães Agrícola, the official distributor of Massey Ferguson agricultural machinery in Mato Grosso (6). This group owns 12 properties, totaling 89,000 ha (7, 8). There are several lawsuits filed by different banks (Itaú, Banco do Brasil, Santander) against the owner of Fazenda Chapadão, due to credit-related issues (9, 10, 11). In addition, there is a lawsuit with Noble Brasil, part of COFCO International Brasil, linked to credit-related issues as well (12). He was the founder of Cooperativa Agroindustrial do Centro Oeste (COABRA) and secretary of the Association of Producers of Cotton (AMPA) (13).

- (1) Invoices from undisclosed source
- (2) https://www.reuters.com/article/us-brazil-ethanol-corn/brazil-u-s-venture-to-build-second-corn-ethanol-plant-in-mato-grosso-idUSKCN1G42NO
- (3) Autorização Para Exploração Florestal, retrieved from https://www.semas.pa.gov.br
- (4) https://www.folhamax.com/economia/com-faturamento-de-r-2-5-bilhoes-por-ano-grupo-em-mt-pede-recuperacao/86042
- (5) https://valor.globo.com/agronegocios/noticia/2019/11/21/grupo-bom-jesus-sai-da-recuperacao-judicial.ghtml
- (6) https://www.guimaraesagricola.com.br/empresa/#
- (7) https://www.youtube.com/watch?v=T6xESp8gIJk
- (8) https://www.guimaraesagricola.com.br
- (9) https://www.jusbrasil.com.br/diarios/74099451/djmt-06-08-2014-pg-609?ref=previous_button
- $(10) \, \underline{https://www.jusbrasil.com.br/diarios/41249587/djmt-08-10-2012-pg-303?ref=serp. \\ \underline{https://www.jusbrasil.com.br/diarios/41249587/djmt-08-10-2012-pg-303/djmt-08-10-2012-pg-303/djmt-08-10-2012-pg-303/djmt-08-10-$
- $(11) \underline{\text{https://www.jusbrasil.com.br/diarios/92469893/djmt-22-05-2015-pg-1224?ref=previous_button}$
- (12) https://www.jusbrasil.com.br/diarios/55163832/dimt-05-06-2013-pg-93?ref=next_button
- (13) https://www.camaralucasdorioverde.mt.gov.br/fotos_downloads/fotos_downloads/5490.pdf

5. Fazenda Floresta Ramada I, II, III, IV and V União do Sul (Mato Grosso)

Property Location




Y ellow border – boundary of União do Sul (Mato Grosso) / White border – boundary of Fazenda Floresta Ramada I, II, III, IV and V / Red dot – location of cleared area

13 February 2020



Source: European Union, contains modified Copernicus Sentinel data 2 020, processed with EO Browser

11 August 2020



Source: European Union, contains modified Copernicus Sentinel data 2020, processed with EO Browser

5. Fazenda Floresta Ramada I, II, III, IV and V União do Sul (Mato Grosso)

Gen	eral Information						
		Fazenda Floresta Ramada I, II, III, IV and V 9501902680898 and					
Prop	Property; Registry; CAR		(Fazenda Califórnia) 9501902679962				
		CAR	MT-5	108303-C36C91E27	7BE4D9BAF9063201166F52D		
Size (ha); Coordinates	11,320			-54.21910,-11.38947		
Land	l Clearance						
Perio	d of clearing	13th Fe	bruar	y 2020-11th August :	2020		
Size (ha); Coordinates	1,468 -54.24911, -11.40142					
Insid	e Forest Code protected areas	Yes 1,060 ha inside declared Legal Reserve and AF					
	ofvegetation	Ombro	ohilot	is Forest transition	Ğ		
	ll Status						
	irgoes	No		-			
	onmental fines	No		-	-		
Natu	ral Reserves	No		-			
Indig	enous Lands	No		-			
	ity for biodiversity conservation	Extrem	ely hi	gh			
	ership						
	oany group	Grupo S	Scheff	er/Bom Futuro, reg	stered in Sapezal (MT)		
					to ha. In Rondonópolis (MT):		
					la Santa Rosa (470 ha); Fazenda		
					a (330 ha); Fazenda Ouro Branco		
					a (500 ha); Fazenda Nova Esperança I		
					xá(1,230 ha); Fazenda Água Limpa		
0.1	1. 1 1				60 ha); Fazenda Paraíso (4,230 ha).		
Other	linked properties				enda Nova Kênia (3,000 ha). In		
					88 ha); Fazenda Salvador (929 ha);		
		Fazenda Delta (684 ha); Fazenda JR (1,210 ha); Fazenda Caravelas					
		(67 6 ha); Fazenda Santa Maria I e II (960 ha); Fazenda Santa					
		Terezinha (670 ha); Fazenda Erva Doce (683 ha). In São Desidério					
				a Campo Grande II (
Supp	oly Chain						
Main	commodity	Timber	, Beef	and Soy			
	rmed supply chain link, level of	Yes	T T1-	/]/ - 1:	G		
certa	inty, and trader	res	High	/ Medium	Cargill / Vale Grande, JBS		
Soy	Main exporters (municipality)	Domest	ic cor	nsumption (100%)			
	Warehouses within 50 km	o vivo mole		dh	COFCO (84,450 MT)		
	radius	9 waren	iouses	s, e.g. one owned by	COFCO (84,450 MT)		
		Fazenda Floresta Ramada directly supplied soy to Cargill in 2020.					
		Fazenda	a Imb	u, Fazenda Sol Nasc	ente and Fazenda Planalto (all similar		
	Supply chain details	owners	hip) d	irectly supplied soy	to COFCO, ADM and Bunge in 2018		
		and 201	9. Fa	zenda Água Limpa (s	similar ownership) supplied soy to		
		Cargill i	n 201	8 and 2019			
Beef	Main exporters (municipality)	JBS (76	%), M	arfrig (22%), others	(2%)		
	Slaughterhouses sourcing from	3 differe	ent be	efprocessors source	ed cattle from União do Sul in 2019,		
	municipality	e.g. two owned by JBS (Colider-MT and Diamantino-MT)					
		Fazenda	a Flor	esta (similar owners	hip) in União do Sul (MT) directly		
			supplied a Vale Grande's slaughterhouse in Matupá (MT) in 2019, and				
	Supply chain details	indirectly a slaughterhouse owned by JBS, in Colider (MT), after cattle					
		passed through two other farms in Marcelândia (MT) – one that					
		directly supplied JBS					
					y supplied soy to Cargill in 2020.		
					ente, and Fazenda Planalto (all		
Other	supply chain details				ied soy to COFCO, ADM, and Bunge		
		in 2018 and 2019. Fazenda Água Limpa (similar ownership) supplied					
		soy to Cargill in 2018 and 2019					
		-					

5. Fazenda Floresta Ramada I, II, III, IV and V União do Sul (Mato Grosso)

Amazon biome


In addition to the recent clearing of 1,468 ha on the farm under alert Fazenda Floresta Ramada I, II, III, IV and V, Rapid Response noted deforestation of 855 ha of native vegetation between 13 February and 28 April 2020 (1). In response to Rapid Response report #12, Cargill confirmed supplier relationships with this property. Fazenda Floresta Ramada I, II, III IV, V and VI have valid authorizations for timber extraction. All of them except Fazenda Floresta Ramada III also received 2020 permits for deforestation. The three owners of the farm and their relatives also own 9,814 ha in Western Bahia where they produce coffee (2). In 2012, one of the owners, was fined for labor infractions on a coffee farm in Bahia. Infractions included child labor and having workers without formal contracts housed in poor conditions and exposed to pesticides use (3). In 2019, the three owners were prosecuted by the Public Attorney of Mato Grosso (MPMT) for an environmental crime committed on Fazenda Floresta Ramada I, II and VI (4), and signed a Conduct Adjustment Term (TAC) in 2019 (5, 6). In 2016, one of the owners was prosecuted for "causing pollution in levels that resulted in damage to human health or provoked death of animals and destruction of flora." A conditional suspension of the process was negotiated, and the case was archived in 2019 (7). One of the owners also coowns the property Fazenda Nova Kênia, in Novo Santo Antônio (MT), together with Eraí Maggi Scheffer (8). Eraí is known as the "King of Soy" and has links to Grupo Scheffer/Bom Futuro and to his well-known cousin Blairo Borges Maggi (9). The listed company "Eraí Maggi Scheffer e Outros" is headquartered in Brazil and operates farms with soybean production (10). Since Senator Selma Arruda had her mandate revoked in April 2020, Eraí Maggi now supports Carlos Fávaro, former president of the Association of Soy Producers (Aprosoja), in his campaign to fill the vacant seat in the Senate in the December 2020 elections (11, 12). Eraí has also been allegedly seeking a relationship with President Jair Bolsonaro, who refused to meet with him due to criticisms of his cousin Blairo Maggi (13).

- (1) http://www.mightvearth.org/wp-content/uploads/RR Report 12 April 2020 Revised.pdf
- (2) http://www.seagri.ba.gov.br/noticias/2009/12/03/caf%C3%A9-os-melhores-do-cerrado-baiano-revelados-na-abertura-do-ix-encontro-da
- (3) www.mpf.mp.br/atuacao-tematica/ccr2/publicacoes/boletins/documentos/boletins-2013/boletim-46/votos-na-integra/5001.pdf
- (4) https://mpmt.mp.br/transparencia/includes/simpweb-det-view.php?action=consultar&protocolo=000694-097/2019
- (5) https://www.jusbrasil.com.br/diarios/251496863/doemt-15-07-2019-pg-11
- (6) https://www.jusbrasil.com.br/diarios/256839307/doemt-16-08-2019-pg-76
- (7) https://www.sistemadje.tjmt.jus.br/publicacoes/10626-2019%20C5%20Comarcas%20-%20Primeira%20Entr%C3%A2ncia.pdf
- (8) https://sigef.incra.gov.br/geo/parcela/detalhe/a9ee3b3b-670e-4a28-96cd-798765cba72f
- (9) http://www.globo.com/GloboRural/0,6993,EEC1709662-2886,00.html
- (10) https://www.bloomberg.com/profile/company/6179759Z:BZ
- (11) https://www.folhamax.com/entrelinhas/erai-faz-tudo-por-eleicao-de-favaro/269831
- (12) https://www.olhardireto.com.br/noticias/exibir.asp?id=474246¬icia=favaro-articula-reuniao-com-erai-e-oferece-su plencia-a-iulio-campos-para-tirar-dem-de-nilson-leitao&edicao=2
- (13) https://www.rdnews.com.br/blog-do-romilson/conteudo/conteudos/132086

Property Location



Y ellow border – boundary of São José do Rio Claro (Mato Grosso)/ White border – boundary of Fazenda Timauã / Red dot – location of cleared area



Gen	eral Information						
Property: Registry: CAR		Fazen	da Timauã		95	500684551642	
•		CAR	MT-5107305-960926E5	75064E8CAE			
	ha); Coordinates	1,696			-56.80	184, -13.10062	
	d Clearance						
	dofclearing		bruary 2020-6th June 20				
	ha); Coordinates	858	-56.7973	34, -13.09660			
	e Forest Code protected areas	Yes 858 ha inside declared Legal Reserve and APP					
	ofvegetation	Semidecidual Seasonal Forest					
Lega	ıl Status						
Emba	argoes	Yes	3 embargoes for illegal clearing of native vegetation, of which were filed in 2008 and 1 in 2015. One embargo for illegal clearing of native vegetation on a linked farm in Nova Maringá (MT) in 2019				
Envi	conmental fines	Yes	One fine for illegal clear in 2015 and one fine for vegetation on a linked fa (MT) in 2019	illegal clearin	gofnative	BRL 67 0,000	
Natu	ral Reserves	No	-				
	genous Lands	No	-				
	ity for biodiversity conservation	Very l	High				
Own	ership						
Comj	pany group		pecuária Uberaba, Agroflo porte, Colonizadora Tapo		do Tapajós	s, Hervalense	
Other linked properties			Claro (MT): Fazenda Guadalupe (3,380 ha), São Roque, Fazenda Timauã I (5,405 ha), Fazenda Tapayunas (1,070 ha), Fazenda Tapayunas II (unknown size), Fazenda Buriti (1,180 ha). In Diamantino (MT): Fazenda Hervalense I, II, III, IV, V, VI, VII (4,770 ha), Fazenda São Judas Tadeu (840 ha), Ramos I, II (420 ha), Colorado (740 ha). In Santarém (PA): Gleba Mamaru - Título nº 090, Lote 26, Setor I (1,496 ha in Projecto Integrado Trairão)				
	oly Chain						
	commodity	Timbe	er, Beefand Soy				
	rmed supply chain link, level of inty, and trader	Yes High		High	Marfrig		
Q		ADM	(98%), Bunge (2%)				
	Warehouses within 50 km radius	23 wa	rehouses, e.g. 2 owned by	y COFCO (38,	133 MT)		
	Supply chain details	Fazenda Hervalense (similar ownership) in Diamantino-MT supplied soy to ADM, Glencore, COFCO and Bunge in 2019					
Beef	Main exporters (municipality)		va (36%), JBS (34%), Ma				
	Slaughterhouses sourcing from municipality	11 different meat processors sourced from São José do Rio Claro in					
	Supply chain details	The property is registered for cattle production. Directly supplied cattle to one slaughterhouse owned by Marfrig (Várzea Grande - MT) in 2019					
			roperty is registered for c rized for timber extractic llowing sawmills in 2020 rcio De Madeiras Guaxup ireira Rio Arinos Ltda - E	on. FazendaTi : A R De Souz oé Ltda - Epp,	mauã supp a Eireli, Ind R. De Fátir	llied timber to dústria E na Kissel - Me,	

6. Fazenda Timauã São José do Rio Claro (Mato Grosso)

Fazenda Timauã raised cattle that was directly sent for slaughter to Marfrig's slaughterhouse in Várzea Grande (MT) in 2019. Moreover, Fazenda Timauã supplied timber to the sawmills A R De Souza Eireli and L.C Vicente Madeiras – Me in 2020, which in turn supplied timber waste to the ethanol Producer Destilaria De Álcool Libra Ltda. It also supplied Indústria E Comércio De Madeiras Guaxupé in 2020, which supplied timber waste to the ethanol Producer Inpasa Bioenergia S/A(1). Fazenda Timauã has a valid authorization for timber extraction (2). Another farm with the same ownership in Diamantino (MT) had trading linkages to ADM, Glencore, COFCO and Bunge in 2019 (3). The farm under alert was embargoed in 2008 and 2015 for illegal clearing of native vegetation (4). The main co-owner of Fazenda Timauã (although his wife is the one officially registered) is a known grain producer in Mato Grosso and he produces about 11,500 ha of corn and 17,500 ha of soy (5). There is a lawsuit filed by the Federal Government against his son and another co-owner of the farm under alert for unpaid taxes on their harvest (6). The grain producer was part of the Sustainable Agriculture Project, intended to reduce the carbon footprint of the 2016 Olympic Games in Rio de Janeiro (7).

- (1) Invoices from undisclosed source
- (2) Autorização Para Exploração Florestal, retrieved from https://www.semas.pa.gov.br
- (3) Invoices from undisclosed source
- (4) https://servicos.ibama.gov.br/ctf/publico/areasembargadas/Consulta Publica AreasEmbargadas.php
- (5) https://g1.globo.com/mato-grosso/noticia/com-safra-recorde-de-milho-mt-deve-liderar-producao-de-graos-no-pais.ghtml
- (6) https://www.jusbrasil.com.br/processos/176235116/processo-n-0000056-6620134013604-do-trf-1
- (7) https://www.dinheirorural.com.br/secao/agrotecnologia/os-atletas-do-campo



Property Location



Y ellow border – boundary of Ananás (Tocantins)/ White border – boundary of Fazenda União / Red dot – location of cleared area

Alert Imagery (before and after clearance)

02 February 2020



Source: European Union, contains modified Copernicus Sentinel data 2020, processed with EO Browser

06 June 2020



Source: European Union, contains modified Copernicus Sentinel data 2020, processed with EO Browser

7. Fazenda União Ananás (Tocantins)



Conc	eral Information					
Gene	erai i intormation	Fazenda Ur	.;ã.		9501656010985	
Prope	erty; Registry; CAR	CAR		doelarad	9501050010905	
Size (ha); Coordinates	CAR No CAR declared -97.48115,-6				
	l Clearance	2,401			97.40113, 0.30040	
	d of clearing	and Fahrua	ry 2020-15th Augu	ct		
			11 y 2020-15tii Augu	St.	45.05541 (.01500	
	ha); Coordinates	265 N-			-47.97541, -6.31792	
	<u>*</u>	No	<u> </u>	<u>-</u>		
	ofvegetation	Woody-gra	ss Savanna			
	lStatus					
Emba	rgoes	No	-			
Envir	onmental fines	Yes (other links)	1 fine for illegal cle vegetation in 2001 Pequizeiro (TO)			
Natui	ral Reserves	No	-			
Indig	enous Lands	No	-			
Prior	ity for biodiversity conservation	No	•			
Own	ership					
Comp	oany group	JW Investi Bovinos	mentos e Participaç	ões, Cantão A	grícola e Criação de	
Other	· linked properties	Fazenda Do Fazenda Sã Colinas do Z	perties, totaling at l vis Irmãos (unknow o Domingos Lote 7, Focantins (TO): Chá dia (TO): Fazenda C	n size). In Ber and 19 - 21, a cara Verde (ι	rnardo Sayão (TO): nd 23 (945 ha). In inknown size). In	
Supp	oly Chain					
Main	commodity	Beef				
	rmed supply chain link, level of inty, and trader	Yes		Medium	Minerva, JBS	
Soy	Main exporters (municipality)	-				
	Warehouses within 50 km radius	1 warehous	e owned by Pingo A	gronegócio (1	4,619 MT)	
	Supply chain details	-				
Beef	Main exporters (municipality)	Minerva (8	8%), Masterboi (10	%)		
	Slaughterhouses sourcing from 3 different meat processors sourced from Ananás in 2019, e.g. one					
	municipality	owned by JBS (Goiânia - GO)				
	Supply chain details	Fazenda São Domingos (similar ownership) in Bernardo Say ão - TO directly supplied cattle to one slaughterhouse owned by JBS in 2018 and to one slaughterhouse owned by Minerva in 2020, both located in Araguaína - TO				
Other	supply chain details	-				

7. Fazenda UniãoAnanás (Tocantins)



The owner of this 2,401-ha farm Fazenda União also operates four other cattle farms in Tocantins. One of them, Fazenda São Domingos, in the municipality Bernardo Sayão, directly supplied cattle to JBS in 2018 and Minerva in 2020, both located in Araguaína in Tocantins. In May 2019, the Environmental Agency of the State of Tocantins imposed a fine of BRL 154,000 on the owner of the farm under alert due to illegal deforestation of 184 ha of native vegetation (1). In 2011, the owner implemented a writ of mandamus against a decision by the Ministry of Economy that claimed for the payment of four notes payable (2). In 2017, he was sued by the Confederation of Agriculture and Livestock (CNA Brasil) (3), the reason could not be confirmed. Linked companies to the owners of the farm, JW Investimentos e Participações and Cantão Agrícola e Criação de Bovinos, are involved in real estate, cattle raising, and soy cultivation (4, 5).

⁽¹⁾ https://doe.to.gov.br/diario/3919/download

⁽²⁾ https://stj.jusbrasil.com.br/jurisprudencia/893844713/mandado-de-seguranca-ms-17103-df-2011-0128618-0

⁽³⁾ https://www.escavador.com/processos/72348188/processo-0000932-3020175100861-do-trt-da-10-regiao?ano=2017#movimentacao-284046978

⁽⁴⁾ https://cnpjs.rocks/cnpj/14629967000141/jw-investimentos-e-participacoes-ltda.html

⁽⁵⁾ http://cnpj.info/CANTAO-AGRICOLA-E-CRIACAO-DE-BOVINOS-LTDA



Deforestation and land clearance - Any land use change classified as loss of native vegetation by deforestation alert systems

Agrarian conflicts - Includes conflicts regarding land tenure, natural resources (water, forests), slave labor, and other human rights violations

Embargoed areas - Areas where any kind of activity is suspended or unauthorized by the Federal Environmental Agency (IBAMA) oftentimes due to environmental degradation

Environmental fines - List of environmental infractions that resulted in fines addressed to the owner of the property

Forest Code protected areas - Areas defined by the Brazilian Forest Code that have mandatory conservation status on private properties. These include <code>LegalReserves</code> [80% Amazonia biome, 35% Cerrado biome inside Legal Amazon, 20% other areas] and <code>Permanent Preservation Areas</code> (APP) linked to water and soil conservation (close to river bases, wetlands, slopes, and high hills.) The Legal Reserve and APP areas considered in this report are those self-declared within the Cadastro Ambiental Rural (CAR) system – Brazil's environmental registration system. In some cases, the CAR was also used to find information on ownership because even if it is a self-declared document, sometimes, it provides the most recent information on the probable ownership of a property

Illegal deforestation - Any deforestation event occurring without authorization from the state or Federal Environmental Agency, or any deforestation that is inside a Legal Reserve or Permanent Preservation Area (APP)

Natural Reserves - Officially recognized Natural Reserves according to the National System of Natural Reserves (SNUC – Sistema Nacional de Unidades de Conservação). The SNUC determines jurisdiction of the area - federal, state or local government, or private owner - and how the natural resources may be used by whomin each of the natural reserves' categories

Indigenous lands - Lands under FUNAI (Nacional Foundation for Indigenous People) where local Indigenous populations have customary rights to the land and outside development is prohibited

Priority for biodiversity conservation - Brazilian Ministry of Environment (MMA) lists the biodiversity hotspots in Brazil and the priority of actions for biodiversity conservation in these areas

* * *

The Rapid Response program has received support, in part, from the International Climate and Forest Initiative (NICFI) scheme managed by the Norwegian Agency for Development Cooperation (Norad). This report does not necessarily reflect the standpoints of Norad.

The work of Mighty Earth is supported by Waxman Strategies. Waxman Strategies' work on forest conservation is funded in part by Aidenvironment. Waxman is required under 22 U.S.C. § 614 to disclose that this material is distributed on behalf of the aforementioned organization, working under grant from the Norwegian Agency for Development Cooperation. Additional information is on file with the Department of Justice, Washington, D.C.