



Report 16
August 2020



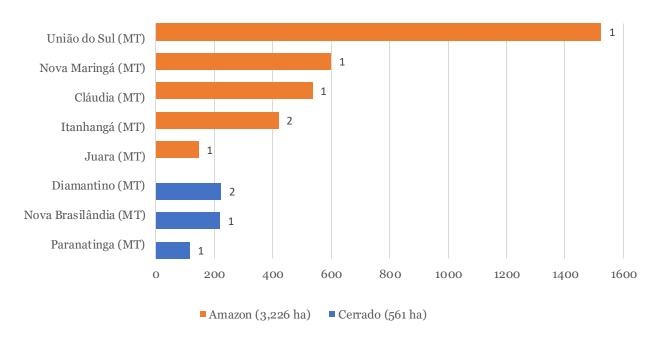
aidenvironment **Waxman**

Executive Summary

This Rapid Response report highlights 10 cases of deforestation within 3 municipalities in the Cerrado biome and 5 municipalities in the Amazon biome. All of the cases are located in Mato Grosso state. Four of the selected cases are in the Cerrado biome and six are in the Amazon biome. The cases in this report cover clearance of a total of 3,787 ha of native vegetation (3,226 ha in the Amazon biome and 561 ha in the Cerrado biome.)

The 10 cases of native vegetation clearance presented in this report were based on alerts data from DETER (System for Monitoring Deforestation on Real Time) and PRODES (Program for Deforestation Calculation) observed between January 15, 2020 and June 13, 2020. Land clearing alerts considered in this report were visually confirmed. To select the cases of focus, we considered properties in Mato Grosso state where illegal deforestation linked to soy cultivation was identified in the period between 2012 and 2017 (1).

Cases and clearance (ha) per municipality



(1) http://resources.trase.earth/documents/issuebriefs/TraseIssueBrief4_EN.pdf

Table of Contents

Amazon biome

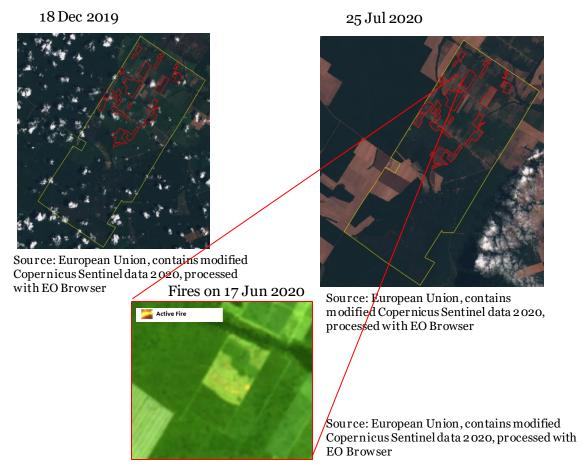
1.	Fazenda Dona Mercedes Sede II - Lote São José União do Sul (Mato Grosso)	4
2.	Fazenda Nossa Senhora Aparecida / Fazenda Nossa Senhora Aparecida II - Juara (Mato Grosso)	7
3.	Fazenda Kara José I - Parte A1 (Fazenda Piúva) Nova Maringá (Mato Grosso)	10
4.	Fazenda Primavera - Cláudia (Mato Grosso)	13
5.	Fazenda São Roque - Área A (Fazenda Dalla Rosa) Itanhangá (Mato Grosso)	16
6.	Fazenda Alan - Itanhangá (Mato Grosso)	19
	Cerrado biome	
7•	Fazenda Estrela do Campo - Paranatinga (Mato Grosso)	22
8.	Fazenda Monique 6 (Gleba Mazargão III) Nova Brasilândia (Mato Grosso)	24
9.	Fazenda Bananal - Diamantino (Mato Grosso)	26
10	Fazenda Santo Antônio - Diamantino (Mato Grosso)	28

1. Fazenda Dona Mercedes Sede II - Lote São José Amazon União do Sul (Mato Grosso) **biome**

Property Location



Y ellow border – boundary of União do Sul (Mato Grosso)/ White border – boundary of Fazenda Dona Mercedes Sede II – Lote São José / Red dot – location of cleared area



1. Fazenda Dona Mercedes Sede II - Lote São José Amazon União do Sul (Mato Grosso) **biome**

General Information							
	Fazenda Da	na Marcadas - Soc	de II I ote São José	_			
Property; Registry; CAR	Fazenda Dona Mercedes - Sede II Lote São José -						
1 37 37	CAR MT-5	CAR MT-5108303-8D06038B582C4992A2ABAFC2D6AC258E					
Size (ha); Coordinates	7,606		-5	4.52011, -11.59312			
Land Clearance							
Period of clearing	18 Dec 201	9 to 25 Jul 2020					
Size (ha); Coordinates	1,523			4.54105, -11.58758			
Inside Forest Code protected areas	Yes		eclared Legal Reser	ve			
Type of vegetation	Ombrophil	ous Forest transit	ion				
Legal Status							
Embargoes	Yes (other links)	Fazenda Dona Me (bordering prope	nked properties: 2 e ercedes Sede II - Lo rty), in 2014 in 2015 Verde, in 2014, 201	te São Paulo 5, and 3 embargoes			
Environmental fines	Yes	7 environmental f deforestation and in União do Sul bo 2016	fire in properties	BRL 18,100,000			
Natural Reserves	No	-					
	nous Lands No -						
Priority for biodiversity conservation	Extremely	high					
Ownership							
Company group	Not identif						
Other linked properties	3 other properties, totaling at least 9,542 ha. In União do Sul (MT): adjacent farm Fazenda Dona Mercedes Sede II - Lote São Paulo (9,542 ha); Fazenda Ouro Verde (ha unknown); Fazenda São Francisco (ha unknown)						
Supply Chain							
Main commodity	Timber and	lsoy					
Confirmed supply chain link, level of certainty, and trader	Yes	Medium	Cláud Gerai	lia Armazéns s			
Soy Main exporters (municipality)	[Domestic	consumption (100	%)]				
Warehouses within 50 km radius	24 warehouses, , e.g., Cargill (720,000 MT), COFCO (48,000 MT						
Supply chain details	The property supplied soy to Cláudia Armazéns and Sinoverde Agronegócios (not in operation since 2018), in 2017						
Beef Main exporters (municipality)	ality) JBS (76%), Marfrig (22%)						
Slaughterhouses sourcing from municipality							

1. Fazenda Dona Mercedes Sede II - Lote São José AmazonUnião do Sul (Mato Grosso) **biome**

The deforestation under alert largely falls within a property that a CAR declaration refers to as Fazenda Dona Mercedes Sede II - Lote São José (7,606 ha.) The Federal CAR System shows that this CAR declaration is not fully approved (required documents have not been fully met), but in the Mato Grosso CAR System, it appears this registration is "suspended" (not officially approved) (1). The deforestation under alert also partly falls within the property Sítio Brasil II with no official ownership registration. A bordering property, Fazenda Dona Mercedes Sede II – Lote São Paulo (9,542 ha), registered to the same owners of Fazenda Dona Mercedes Sede II - Lote São José, contains an embargoed area. In 2012, the owner reported theft of wood from his five properties in União do Sul (2, 3), indicating that this producer was at that time involved in logging. In 2016-2017, soy was planted at Fazenda Dona Mercedes Sede II - Lote São José.

⁽¹⁾ https://monitoramento.sema.mt.gov.br/simcar/tecnico.app/publico/car

⁽²⁾ http://g1.globo.com/mato-grosso/noticia/2012/10/policia-investiga-roubo-de-toras-em-propriedades-de-fazendeiro-em-mt.html

⁽³⁾ http://www.pjc.mt.gov.br/noticia.php?id=10228

2. Fazenda Nossa Senhora Aparecida / Fazenda Nossa Senhora Aparecida II - Juara (Mato Grosso)

Property Location



Y ellow border – boundary of Juara (Mato Grosso)/ White border – boundary of Fazenda Nossa Senhora Aparecida - Fazenda Nossa Senhora Aparecida II / Red dot – location of cleared area



Source: Mapbiomas with Planet images

2. Fazenda Nossa Senhora Aparecida / Fazenda Amazon Nossa Senhora Aparecida II - Juara (Mato Grosso) biome

General Information						
Property; Registry; CAR		Fazenda Nossa Senhora Aparecida / Fazenda Nossa Senhora Aparecida II				
	CAR	AR MT-5105101-0F8CD40563AE41DCB395564685781D				
Size (ha); Coordinates	4,774		-57.80403, -11.38843			
Land Clearance						
Period of clearing	06 Dec 2	019 to 29 Apr 2020				
Size (ha); Coordinates	147		-57 .81145, -11.40948			
Inside Forest Code protected areas	Yes	147 ha inside declared	Legal Reserve			
Type of vegetation	Forested	d Savanna				
Legal Status						
Embargoes	Yes	1 embargo for deforestation of 178 in 2008	ha of native vegetation			
Environmental fines	No	-	-			
Natural Reserves	No	-				
Indigenous Lands	No	-				
Priority for biodiversity conservation	Extreme	ely high				
Ownership						
Company group	Semente	es Quintana Master				
Other linked properties	1 other property in Juara (MT): Fazenda Cachoeira (1,109 ha)					
Supply Chain						
Main commodity	Beef and	Soy				
Confirmed supply chain link, level of certainty, and trader	Yes	Amaggi / JBS				
Soy Main exporters (municipality	(Domest	ic consumption (100%)]				
Warehouses within 50 km radius	7 warehouses, , e.g., Goiazem Armazéns Gerais (37,000 MT)					
Supply chain details	Leaseholders of the property supplied soy to Amaggi and Agrocat in 2018					
Beef Main exporters (municipality	y)JBS (56%), Marfrig (25%), Minerva (6%)					
Slaughterhouses sourcing from municipality	ent meat processors sourced cattle f by JBS (Juara - MT, Juina - MT, Dia rig (Tangará da Serra - MT), 1 owned MT)	amantino - MT), 1 owned				
Supply chain details	ly supplied a JBS slaughterhouse in n Agroprudente Agropecuária in Tab	-				
Other supply chain details	-					

2. Fazenda Nossa Senhora Aparecida / Fazenda Nossa Senhora Aparecida II - Juara (Mato Grosso)

Amazon biome

The property under alert is linked to Sementes Quintana Master (1). Previously, this company was prosecuted by Banco do Brasil for a debt linked to a rural loan agreement and was convicted to pay BRL 242,000 to the bank (2, 3). The company is also being prosecuted by Banco Bradesco for similar reasons (4). In total, the company has a tax debt of BRL 678,000 (5). The property under alert is leased to at least three different people. One of the leaseholders is being prosecuted by the Federal Government for tax evasion linked to FunRural, a pension fund for rural workers (6). Another leaseholder is being prosecuted by COFCO International for breaking a supply contract for soy with an advanced payment of USD 300,000 linked to another farm, Fazenda São José, in São José do Rio Claro (MT) (7).

⁽¹⁾ https://cnpis.rocks/cnpi/07651083000128/sementes-quintana-master-ltda.html

⁽²⁾ https://www.jusbrasil.com.br/processos/237055911/processo-n-0000943-4620198260553-do-tjsp

⁽³⁾ https://esaj.tisp.jus.br/cpopg/show.do?processo.codigo=FD0000N780000&processo.foro=553&processo.numero=0000 9.43-46.2019.8.26.0553&uuidCaptcha=saicaptcha f72c98570ef24d21b7d8f7046833175e

⁽⁴⁾ http://www.radaroficial.com.br/d/6376771008069632

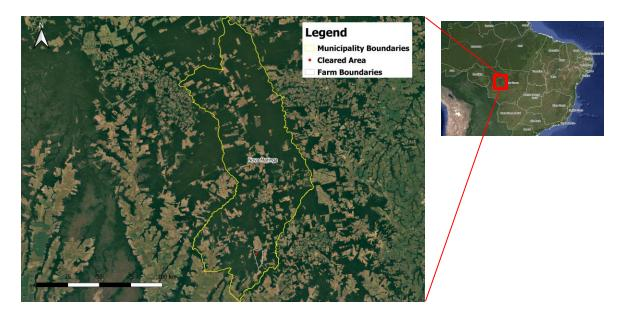
⁽⁵⁾ https://www.listadevedores.pgfn.gov.br/

⁽⁶⁾ https://www.jusbrasil.com.br/processos/100187381/processo-n-0007385-7220164010000-do-trf-1

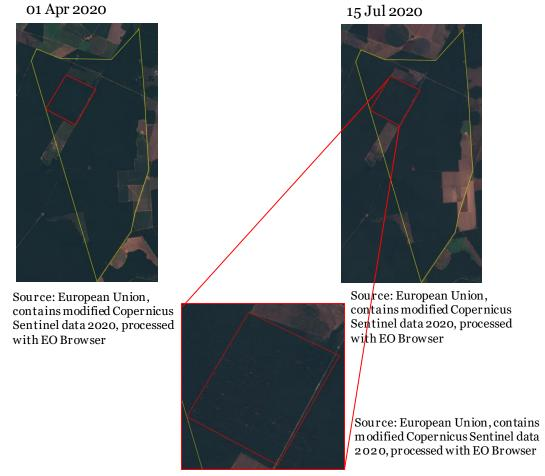
⁽⁷⁾https://esaj.tjsp.jus.br/cpopg/show.do?processo.codigo=2S001864L0000&processo.foro=100&processo.numero=101980 3-45.2020.8.26.0100&uuidCaptcha=sajcaptcha_afa09320938548e7a29dacfbcb517f17

3. Fazenda Kara José I - Parte A1 (Fazenda Piúva) Amazon Nova Maringá (Mato Grosso)

Property Location



Yellow border - boundary of Nova Maringá (Mato Grosso)/ White border - boundary of Fazenda Kara José I - Parte A1 (Fazenda Piúva) / Red dot - location of cleared area



3. Fazenda Kara José I - Parte A1 (Fazenda Piúva) Amazon Nova Maringá (Mato Grosso)

biome

Gene	ral Information						
		Fazenda	a Kara José I - Pa	arte A1 (Fazenda	00101000===============================		
Dropo	erty; Registry; CAR	Piúva)			9010400077060		
Prope.		CAR		5108907-			
		CAR	6C1	F64CBECA845C3	8DCDF606FA02F427		
		7,432			-57.14283, -13.47318		
	Clearance						
	lofclearing	_	to 15 Jul 2020				
	a); Coordinates	600		1	-57.10613,-13.44811		
	Forest Code protected areas	Yes		ha inside declare	d Legal Reserve		
	ofvegetation	Ombroj	philous Forest t	ansition			
Legal	Status		1 0		1 (
Embaı	rgoes	Yes	in 2017, and 1 6	mbargo for defore	5 ha of native vegetation estation of 206 ha of ,, Fazenda Kara José III		
Enviro	onmental fines	No	-		-		
Natura	al Reserves	No	-				
Indige	enous Lands	No	-				
Priority for biodiversity conservation Extremely high							
Owne	ership						
Compa	any group		Kara José		ha. In Nova Maringá		
Other	linked properties	(MT): Fazenda Kara José I - Parte A2 (704 ha); Fazenda Kara José I - Parte B (270 ha); Fazenda Kara José III (unknown area). In São José do Rio Claro (MT): Fazenda Kara José I (8,050 ha). In Juara (MT): Fazenda N Kara I/II (unknown area); Fazenda Cedros (unknown area). In Novo Horizonte do Norte (MT): Fazenda São Gabriel (unknown area)					
Supp	ly Chain	i azena	on out of the contract of the	ikiiowii ai ca)			
	commodity	Beef an	d Sov				
Confir	mad gunnly abain link lavel of	Yes	Low / Medium	Bunge, Amaggi,	Cargill, COFCO / JBS		
Soy	Main exporters (municipality)	COFCO	(10%), [Domest	ic consumption (9	00%)]		
	Warehouses within 50 km radius	51 warehouses, , e.g., Bunge (50,000 MT), ADM (111,000 MT), Amaggi (95,000 MT), Cargill (43,000 MT), COFCO (37,000 MT)					
	Supply chain details						
Beef	Main exporters (municipality)			·			
	Slaughterhouses sourcing from municipality	17 different meat processors sourced cattle from Nova Maringá i 2019, e.g., 2 owned by JBS (Dimantino and Juara - MT), 1 owned by Marfig (Tangará da Serra - MT), and 1 owned by Minerva (Várzea Grande - MT)					
	Supply chain details	3 linked properties directly supplied a slaughterhouse owned by JBS (Juara - MT) in 2019					
Other	supply chain details	The pro	perty supplied t	imber to Madeirei	ira Medianeira in 2020		

3. Fazenda Kara José I - Parte A1 (Fazenda Piúva)Nova Maringá (Mato Grosso)

Amazon

A family member linked to Grupo Kara José (1), José Kara José, is the founder of the municipality of Novo Horizonte do Norte (MT), and through a linked colonization company, Imobiliária Mato Grosso – Imagrol, promoted the migration of families from Maringá (PR) to Mato Grosso (2). His background includes a tax debt of BRL 3,400,000 (3).

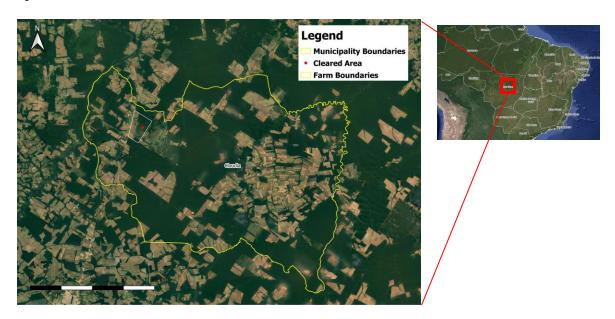
One of the sons of José Kara José, Ary Kara José, deceased in 2019, was a Brazilian politician who served as national deputy between 1986-1988 and 1991-2003, and was Secretary of Agriculture of the State of São Paulo between 1987 and 1991 (4). Another son, Newton Kara José, is a nationally well-known ophthalmologist and cattle farmer (5,6). He is a partner of Fértil Empreendimentos Imobiliários, a real estate company (7).

The area where the deforestation under alert occurred has a CAR registration for the property Fazenda Piúva linked to Sônia Martins (8). In March 2020, the Environmental Agency of Mato Grosso suspended an authorization requested by Sonia Martins to implement a Sustainable Forest Management Plan in the area (9).

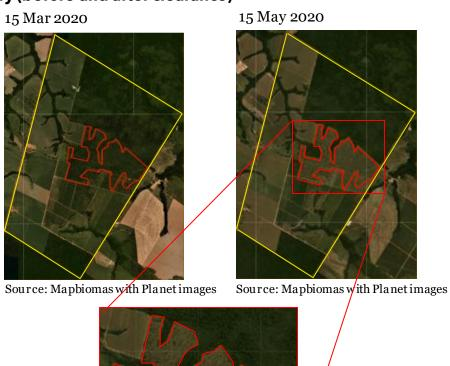
- (1) https://polibiobraga.blogspot.com/2019/09/grupo-paulista-kara-ja-pode-investir-r.html
- (2) https://biblioteca.ibge.gov.br/index.php/biblioteca-catalogo?id=32953&view=detalhes
- (3) https://www.listadevedores.pgfn.gov.br/resultado
- (4) https://www.agoravale.com.br/noticias/Politica/morre-nesta-sexa-feira-o-ex-deputado-federal-ary-kara-jose
- $(5) \ https://www.showdenoticias.com.br/noticia/juara-e-regiao/jbs-entrega-premio-ao-pecuarista-newton-kara-jose-pelomelhor-lote-abatido-em-dezembro-de-2017$
- (6) https://www.jusbrasil.com.br/diarios/120760404/dom-sp-normal-16-07-2016-pg-123
- (7) https://cnpj.biz/46127809000180
- (8) https://monitoramento.sema.mt.gov.br/simcar/tecnico.app/publico/car
- (9) http://www.giromt.com.br/wp-content/uploads/2020/03/diario_oficial_2020-03-20_completo.pdf

4. Fazenda Primavera Cláudia (Mato Grosso)

Property Location



Y ellow border – boundary of Cláudia (Mato Grosso)/ White border – boundary of Fazenda Primavera / Red dot – location of cleared area



Source: Mapbiomas with Planet images

4. Fazenda Primavera Cláudia (Mato Grosso)



Property; Registry; CAR Fazenda Prima CAR MT-510	vera -					
Property: Registry: CAR	Ciu					
	3056-4A97424AAE3043FD9AA9AE27B504F7A9					
Size (ha); Coordinates 4,361	-55.30321,-11.32437					
Land Clearance						
Period of clearing 16 Feb to 15 Jul	2020					
Size (ha); Coordinates 536	536 -55.29136, -11.32658					
Inside Forest Code protected areas No	No					
Type of vegetation Ombrophilous	Forest transition					
Legal Status						
Embargoes Yes 2019 for	farm in Cláudia, likely the farm under alert					
Environmental fines Vas 3 of whi	onmental fines since 2008, ch were from 2018 and BRL 2,231,500 (only in infiltrating the Amazon 2018 and 2019)					
Natural Reserves No -						
Indigenous Lands No -						
Priority for biodiversity conservation Very high						
Ownership						
Company group Coura Comérci Serraria Prima	Coura Comércio de Madeiras, Primavera Indústria Madeireira and Serraria Primavera					
Other linked properties Other linked properties Agropecuária V Santa Rosa (2,0	4 other properties, totaling at least 11,538 ha. In Marcelândia (MT): Fazenda Sorriso (unknown size). In União do Sul (MT): Agropecuária Vale do Xingu (7,299 ha). In Itaúba (MT): Fazenda Santa Rosa (2,039 ha). In Feliz Natal (MT): Fazenda Maringá e Maringá I (2,200 ha)					
Supply Chain						
Main commodity Multiple						
Confirmed supply chain link, level of certainty, and trader Low / M	edium Amaggi, Cargill, COFCO / JBS					
Soy Main exporters (municipality) Cargill (45%), C	OFCO (44%), Bunge (9%)					
	o MT), COFCO (69,000 MT), Amaggi (110,000 MT),					
Supply chain details -						
Beef Main exporters (municipality) JBS (56%), Mar	frig (32%)					
from municipality e.g., 2 owned by	8 different meat processors sourced cattle from Cláudia in 2019, e.g., 2 owned by JBS (Diamantino - MT, Juara - MT), 2 owned by Vale Grande (Nova Canaã do Norte - MT, Matupá - MT)					
Supply aboin datails Aparecida in Pe	Fazenda Primavera only supplied Estancia Nossa Senhora Aparecida in Pedra Preta - MT in 2018, who in turn supplied numerous cattle ranchers and slaughterhouses including JBS in 2018 and 2019					

4. Fazenda Primavera Cláudia (Mato Grosso)

A family member was arrested in March 2015 during the Federal Police operation Jurupari. He was accused of stealing wood from and deforesting Indigenous lands and had BRL 8.2 million blocked by Brazilian Justice, but the case was rejected by the Federal Court (1, 2). One of his farms in the municipality of Colniza was involved in agrarian conflicts with peasant communities (3, 4). In 2014, the linked company Sentinela Serviços e Obras de Terraplenagem was accused of trading 14,800 square meters of illegal wood. The company dissolved on September 11th, 2018 for "omitting product declarations" (5). In 2013, the family of the owners was sued by land broker Raul Krapf for failing to pay his commission for the sale of an unnamed rural property in Mato Grosso (6). In 2001, Ibama found 17 trucks transporting wood without proper documents and three of them were the property of a family member (7).

- (1) https://www.midianews.com.br/politica/bens-sequestrados-pela-justica-somam-r-16-bilhao-veja-relacao/23786
- (2) https://www.sonoticias.com.br/politica/trf-libera-todos-os-presos-na-operaçao-jurupari/
- (3) https://www.sonoticias.com.br/geral/conflito-fundiario-comeca-ser-resolvido-em-colniza/
- (4) https://www.olhardireto.com.br/noticias/exibir.asp?id=67057¬icia=homem-invade-casa-e-executa-a-tiros-dois-funcionarios-da-fazenda-bauru
- (5) https://transparencia.mpmt.mp.br/includes/simprec-download.php?reg=1937334
- (6) http://www.radaroficial.com.br/d/5102657001750528
- (7) http://www.diariodecuiaba.com.br/detalhe.php?cod=64505

5. Fazenda São Roque - Área A (Fazenda Dalla Rosa) Amazon Itanhangá (Mato Grosso) biome

Property Location



Y ellow border – boundary of Itanhangá (Mato Grosso)/ White border – boundary of Fazenda São Roque – Área A (Fazenda Dalla Rosa)/ Red dot – location of cleared area



5. Fazenda São Roque - Área A (Fazenda Dalla Rosa) Amazon Itanhangá (Mato Grosso) biome

Gene	ral Information						
Property; Registry; CAR		Fazenda Rosa)	Fazenda São Roque - Área A (Fazenda Dalla Rosa) 901075038569				
		CAR N	CAR MT-5104542-7E0A396DD1F34461A1F8E19A2BA8781B				
Size (h	a); Coordinates	3,117		-56.79963,-11.97129			
Land	Clearance						
	lofclearing	18 Dec 20	019 to 16 May 2020				
	a); Coordinates	313		-56.80093, -12.00360			
	Forest Code protected areas	Yes	313 ha inside declared Legal R	leserve			
	ofvegetation	Ombropl	nilous Forest transition				
	Status						
Embai		No	-				
	onmental fines	No	-	-			
	al Reserves	No	-				
	enous Lands	No	-				
	ty for biodiversity conservation	Very higl	า				
Owne	ership						
Compa	any group	Agropecuária Tirloni and Indústria e Comércio de Madeiras Tirloni					
Other linked properties		5 other properties, totaling 8,236 ha. In Tapurah (MT): Fazenda Tirloni e Filhos - Parte 1 (2,575 ha); Fazenda Graciosa do Pires (2,533 ha); Fazenda dos Pires - Part 1 (2,294 ha); Fazenda Sydney - Part 1 (834 ha); Fazenda Tirloni e Filhos - Lote 7 (unknown area)					
Suppl	ly Chain						
Main c	commodity	Beef and	Soy				
Confir certai	med supply chain link, level or nty, and trader	^f Yes	Low/ Low	Amaggi, COFCO / JBS			
Soy	Main exporters (municipality)	COFCO (93%), Fertimig Fertilizantes (5%)			
	Warehouses within 50 km radius	32 wareh	ouses, , e.g., COFCO (69,000 MT	Γ)			
	Supply chain details	Register for soy production (2017) in a linked farm in Tapurah - MT					
Beef	Main exporters (municipality)	JBS (97%)					
	Slaughterhouses sourcing from municipality	6 different meat processors sourced cattle from Itanhanga in 2019, e.g., 2 owned by JBS (Diamantino - MT, Juara - MT), 1 owned by Vale Grande (Matupá - MT)					
	Supply chain details	Fazenda São Roque supplies cattle to a linked farm, Fazenda Tirloni e Filhos - Lote 7, in Tapurah - MT, who in turn supplies several regional/local slaughterhouses					
Other	supply chain details		ed for corn production (2018) at a sold corn to Amaggi in 2017	a linked farm in Tapurah			

5. Fazenda São Roque - Área A (Fazenda Dalla Rosa) Amazon Itanhangá (Mato Grosso) biome

The linked company, Agropecuária Tirloni, owns soy warehouses and is involved in soy production and soy wholesale trade (1). Two family members linked to the property are voting members of Aprosoja-MT (3) and received insurance for soy and corn production from 2016-2018 (4). In 2019, the property was included in Mato Grosso's Rural Development Program for tax benefits (5).

In 2010, family members linked to the company signed a commitment with the Environmental Agency of the State of Mato Grosso to restore an environmental reserve that was illegally cleared in Fazenda dos Pires, in Tapurah (MT) (5). In 2017, a family member sued the Environment Agency of Mato Grosso arguing the agency took an unjustified amount of time to issue a land clearance license from the year prior (6).

⁽¹⁾ http://cnpi.info/Agropecuaria-Tirloni-Ltda-Agropecuaria-Tirloni-Filhos

⁽²⁾ http://www.aprosoja.com.br/download.php?tipo=editor-

html&arquivo=produtor/servicos/files/ASSOCIADOS APTOS A VOTAREM NO N CLEO DE TAPURAH.pdf

⁽³⁾ https://www.gov.br/agricultura/pt-br/assuntos/riscos-seguro/seguro-rural/produtores-beneficiados/mato-grosso-atualizado-iun2020.xlsx

 $[\]textbf{(4)} http://app1.sefaz.mt.gov.br/Sistema/Legislacao/legislacaotribut.nsf/7c7b6a9347c50f55032569140065ebbf/205119cf2338d57184258474005167be?OpenDocument \\$

⁽⁵⁾ https://www.jusbrasil.com.br/diarios/7318451/pg-36-diario-oficial-do-estado-do-mato-grosso-doemt-de-12-03-2010?ref=serp

⁽⁶⁾ https://www.jusbrasil.com.br/processos/267345388/processo-n-0003290-3220168110082-do-tjmt

Property Location



Y ellow border – boundary of Itanhangá (Mato Grosso)/ White border – boundary of Fazenda Alan / Red dot – location of cleared area

Alert Imagery (before and after clearance)

01 Feb 2020



Source: European Union, contains modified Copernicus Sentinel data 2020,

processed with EO Browser



25 Jul 2020



Source: European Union, contains modified Copernicus Sentinel data 2020, processed with EO Browser

Fires on April 1st, 2020

Source: European Union, contains modified Copernicus Sentinel data 2020, processed with EO Browser

6. Fazenda Alan Itanhangá (Mato Grosso)

Gene	eral Information						
D	D CA D	Fazenda Alan 9030781049734					
Prope	erty; Registry; CAR	CAR MT-5104542-B05CD034859B48CE925461818FDA34C0					
Size (ha); Coordinates	820		-56.57816, -12.03176			
Land	l Clearance						
	d of clearing	01 Feb to 25	5 Jul 2020				
	ha); Coordinates	107		-56.58510, -12.02709			
	e Forest Code protected areas	No					
	ofvegetation	Forested Sa	vanna				
Lega	lStatus						
Emba	urgoes	Yes	2 embargoes: 1 embargo for illunknown area of native vegeta embargo for illegal clearing of vegetation in 2016	tion in 2012, and 1			
Envir	onmental fines	Yes (other links)	4 environmental fines since 20 linked farms, Fazenda André a Fazenda Letícia in Lucas do Ri Verde (MT) for failing to adher environmental embargoes and illegal clearing of native vegeta	ond o re to for			
Natui	ral Reserves	No	-				
Indig	enous Lands	No	-				
	ity for biodiversity conservation	Very high					
Own	ership						
Comp	oany group		Carvão e Reflorestamento				
	· linked properties	(MT): Fazeı Fazenda Saı	perties, totaling at least 2,045 h nda Itanhagá II (170 ha); Fazen nta Elvira (247 ha); Fazenda San nknown); Fazenda São Lucas -	da Santo André (637 ha); ntiago (247 ha); Fazenda			
	oly Chain						
	commodity	Beef and So	У				
certa	rmed supply chain link, level of inty, and trader	No	-	-			
Soy	Main exporters (municipality)	COFCO (93%), Fertimig Fertilizantes (5%)					
	Warehouses within 50 km radius	66 warehouses, , e.g., COFCO (69,000 MT), ADM (50,000 MT), Amaggi (88,000 MT)					
	Supply chain details	-					
Beef	Main exporters (municipality)	JBS (97%)					
	Slaughterhouses sourcing from municipality	6 different meat processors sourced cattle from Itanhanga in 2019 , e.g., 2 owned by JBS (Diamantino - MT, Juara - MT), 1 owned by Vale Grande (Matupá - MT)					
	Supply chain details	Linked farn	n, Fazenda Leticia in Lucas do R 18 for fattening and reproductio				
Other	supply chain details	-	- ·				

6. Fazenda Alan Itanhangá (Mato Grosso)

In 2012, slave labour was caught on the property under alert — Fazenda Alan. Seven workers were rescued while producing charcoal for the company Terra Viva Carvão e Reflorestamento, who was operating on the farm (1). Therefore, deforestation during this time period likely relied on a workforce operating under slave-like conditions. During this same time period, Ibama had verified a total of 150,28 hectares of illegally deforested area on the property during the "Operação Soberania Nacional" (National Sovereignty Operation) (2).

Members of the family linked to the property are named in several lawsuits mainly against Ibama (3). The Public Prosecutor's Office of Mato Grosso began a new prosecution against multiple family members in 2016 for illegal clearance of native vegetation on linked farms, which was postponed several times (4). A family member also faces lawsuits due to debts with Banco do Brasil and DLL/Rabobank (5).

⁽¹⁾ https://reporterbrasil.org.br/wp-content/uploads/2018/04/CADASTRO_DE_EMPREGADORES_2018-04-10_publicacao_semestral_ordinaria_DETRAE_abril-2018.pdf

⁽²⁾ https://www.jusbrasil.com.br/diarios/128266725/dimt-14-10-2016-pg-459?ref=previous_button

⁽³⁾ https://www.jusbrasil.com.br/processos/nome/61058028/osvaldecir-statzmann

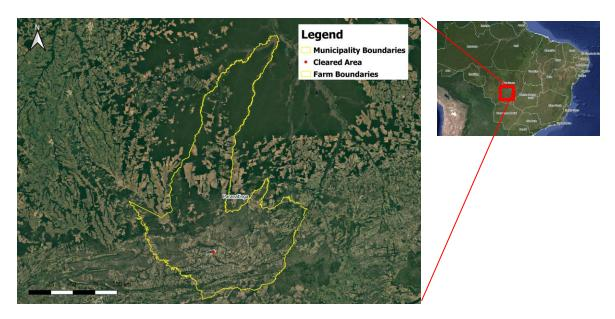
⁽⁴⁾ https://transparencia.mpmt.mp.br/includes/simpweb-det-view.php?action=consultar&protocolo=000830-086/2016

⁽⁵⁾ https://www.jusbrasil.com.br/diarios/29028300/pg-379-diario-de-justica-do-estado-do-mato-grosso-dimt-de-15-03-2011?ref=serp

7. Fazenda Estrela do CampoParanatinga (Mato Grosso)

Cerrado

Property Location



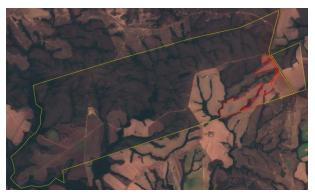
Y ellow border – boundary of Paranatinga (Mato Grosso)/ White border – boundary of Fazenda Estrela do Campo/ Red dot – location of cleared area

19 Jan 2020



Source: European Union, contains modified Copernicus Sentinel data 2020, processed with EO Browser

27 Jul 2020



Source: European Union, contains modified Copernicus Sentinel data 2020, processed with EO Browser

7. Fazenda Estrela do Campo

Paranatinga (Mato Grosso)



General Information					
	Fazenda Estrela do Campo 9011560036110				
Property; Registry; CAR	CAR MT-5106307-3E7B1210C569450190210B828D938E07; MT-5106307-C4334C84CDB241388428C0A7C177F73F				
Size (ha); Coordinates	3,509)			-54.24145, -14.23296
Land Clearance					
Period of clearing	19 Ja	n to 27 Jul 20	20		
Size (ha); Coordinates	117				-54.21179, -14.23425
Inside Forest Code protected areas	Yes		37 hain	side declared	Legal Reserve
Type of vegetation	Savaı	nna Park			
Legal Status					
Embargoes	No		-		
Environmental fines	No		-		-
Natural Reserves	No		-		
Indigenous Lands	No		-		
Priority for biodiversity conservation	Very	high			
Ownership					
Company group	Agrisa Engenharia Rural				
Other linked properties	No ot	her propertie	s identifi	ed	
Supply Chain					
Main commodity	Soy				
Confirmed supply chain link, level of certainty, and trader	NO			-	-
Soy Main exporters (municipality)	Louis (67 %), Bunge ((24%), [Dome	estic consumption
Warehouses within 50 km radius	14 wa	rehouses,, e.	g., Agríco	ola Alvorada (33,000 MT)
Supply chain details	-				
Beef Main exporters (municipality)	Marfrig (58%), JBS (24%), Minerva (7%), Frigosul (2%)				
Slaughterhouses sourcing from municipality	14 different meat processors sourced cattle from Paranatinga in 2019, e.g., 3 owned by JBS (Água Boa - MT, Diamantino - MT, Pedra Preta - MT), 3 owned by Marfrig (Nova Xavantina - MT, Paranatinga - MT, Várzea Grande - MT), 1 owned by Minerva (Paranatinga - MT)				
Supply chain details	-				
Other supply chain details	-				

Fazenda Estrela do Campo was registered as a cattle ranch with the Mato Grosso Finance Secretary, but its authorization has been inactive since 2013 (1). In 2011, the property had requested an authorization for controlled burning on-farm, but no evidence could be found that this was granted (2). Also, in 2011, the owners of the property signed an agreement to restore a degraded permanent protection area (APP) on the farm (2).

in 1995, the linked company Agrisa Engenharia Rural, registered in Cuiabá (MT), implemented a project in partnership with Sadia Holding (current BRF), the government of Mato Grosso, and Banco do Brasil to install infrastructure for poultry operations for smallholders. The project, however, was unsuccessful and Agrisa ended its Cuiabá operations (3, 4).

- (1) http://www.sintegra.gov.br/
- (2) http://monitoramento.sema.mt.gov.br/simlam/
- (3) http://diariodecujaba.com.br/cidades/prejujzo-superior-a-r-125-mil-em-cada-lote/73775
- (4) http://diariodecuiaba.com.br/cidades/procuradoria-investiga-parceria/37624

8. Fazenda Monique 6 (Gleba Mazargão III)

Nova Brasilândia (Mato Grosso)



Property Location



Y ellow border – boundary of Nova Brasilândia (Mato Grosso)/ White border – boundary of Fazenda Monique 6 (Fazenda Marzagão III)/ Red dot – location of cleared area

Alert Imagery (before and after clearance)

02 Mar 2020 25 Jul 2020



Source: European Union, contains modified Copernicus Sentinel data 2020, processed with EO Browser



Source: European Union, contains modified Copernicus Sentinel data 2020, processed with EO Browser



Source: European Union, contains modified Copernicus Sentinel data 2020, processed with EO Browser

8. Fazenda Monique 6 (Gleba Mazargão III) Nova Brasilândia (Mato Grosso)



General Information						
	Fazenda Monique 6 (Gleba Mazargão III) -					
Property; Registry; CAR	CAR	MT-5106208-033280399FB64FD48071FDF0C4EDB8B7				
Size (ha); Coordinates	9,130	-55.49675, -14.82266				
LandClearance						
Period of clearing	02 Mar	to 25 Jul 2020				
Size (ha); Coordinates	220	-55.50813, -14.81667				
Inside Forest Code protected areas	Yes	207 ha inside declared Legal Reserve and APP				
Type of vegetation	Foreste	ed Savanna				
Legal Status						
Embargoes	No	-				
Environmental fines	No					
Natural Reserves	Yes	Área de Proteção Ambiental das Cabeceiras do Rio Cuiabá				
Indigenous Lands	No	-				
Priority for biodiversity conservation	Extrem	ely high				
Ownership						
Company group	Not ide:	ntified				
Other linked properties	1 other property in Barão de Melgaço (MT): Chacara Japuira II / Perimetro (52 ha)					
Supply Chain		())				
Main commodity	Soy and	l Beef				
Confirmed supply chain link, level of certainty, and trader		High / Medium COFCO / JBS, Marfrig				
Soy Main exporters (municipality)	[Domes	tic consumption (100%)]				
Warehouses within 50 km radius	6 warel	nouses, , e.g., AgroBR (8,000 MT)				
Supply chain details	Fazenda Monique 6 supplied soy to COFCO in 2017					
Beef Main exporters (municipality)		a (78%), JBS (10%), Marfrig (7%)				
Slaughterhouses sourcing from municipality	16 different meat processors sourced cattle from Nova Brasilândia in 2019, e.g., 3 owned by JBS (Barra do Garças - MT, Diamantino - MT, Pedra Preta - MT), 2 owned by Minerva (Várzea Grande - MT, Paranatinga - MT), 2 owned by Marfrig (Várzea Grande - MT, Paranatinga - MT)					
Supply chain details Indirect supplied cattle to JBS (Alta Floresta-MT) and (Várzea Grande-MT), among others						
Other supply chain details	-					

The owner of Fazenda Monique 6 was federal deputy in the House of Representatives (1990-1994) and mayor of the municipality Pedra Preta (elected in 2004 and 2011) (1). In his second term as mayor, he resigned due to accusations of political campaign violations (2). Similar circumstances occurred when he was a federal deputy in the 1990s (3).

⁽¹⁾ http://fgv.br/cpdoc/acervo/dicionarios/verbete-biografico/augustinho-freitas-martins

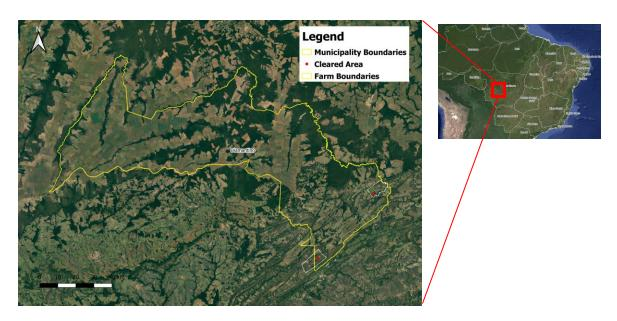
⁽²⁾ https://agoramt.com.br/rondonopolis/augustinho-freitas-renuncia-ao-cargo-de-prefeito/1475

⁽³⁾ https://www.sonoticias.com.br/politica/prefeito-de-pedra-preta-renuncia-por-motivos-pessoas-mas-admite-decepcoes/

9. Fazenda BananalDiamantino (Mato Grosso)



Property Location



Y ellow border – boundary of Diamantino (Mato Grosso)/ White border – boundary of Fazenda Bananal / Red dot – location of cleared area

Alert Imagery (before and after clearance)

01 Apr 2020



Source: European Union, contains modified Copernicus Sentinel data 2020, processed with EO Browser

25 Jun 2020



Source: European Union, contains modified Copernicus Sentinel data 2020, processed with EO Browser

9. Fazenda Bananal

Diamantino (Mato Grosso)



General Information						
Generalinformation	Foron	la Bananal		000010000054		
Property; Registry; CAR	razen		9030190002054			
(AR MT-5105903-9121CB00CFC64CDEB427778005454BF				
Size (ha); Coordinates	7,912			-56.37511, -14.64671		
Land Clearance						
Period of clearing	01 Ap	to 25 Jun 2020				
Size (ha); Coordinates	128			-56.35525, -14.63270		
Inside Forest Code protected areas	No					
Type of vegetation	Forest	ed Savanna				
Legal Status						
Embargoes	No	-				
Environmental fines	No	-		-		
Natural Reserves	Yes	Área de Proteção Ambient	al Nascent	es do Rio Paraguai		
Indigenous Lands	No	-				
Priority for biodiversity conservation	Extre	nely high				
Ownership						
Company group	Not id	entified				
Other linked properties	No other properties identified					
Supply Chain						
Main commodity	Beef a	nd Soy				
Confirmed supply chain link, level of	Yes	High / Medi	ium	Bunge / Minerva		
certainty, and trader		<u> </u>		bunge / Willer v u		
		46%), Bunge (23%), Amag		'((} 7 m)		
Warehouses within 50 km radius		rehouses, , e.g., ADM (31,0	00 MT), Ar	naggi (67,000 MT),		
Supply chain details		(34,000 MT) da Bananal supplied soy to	Rungoino	015 0017 and 0018		
Beef Main exporters (municipality)		1%), Minerva (17%), Marfr		015, 201/ and 2016		
beer main exporters (municipanty)		erent processors sourced be		iamantino in 2010 e σ		
Slaughterhouses sourcing fron						
municipality da Serra - MT, Várzea Grande - MT), 1 owned by Minerva (Vá						
Grande - MT)						
Fazenda Bananal potentially supplied cattle to Minerva (Vá						
Supply chain details	Grande - MT), through indirect cattle transfers between 3 farms of					
	the sa	ne ownership				
Other supply chain details	-					

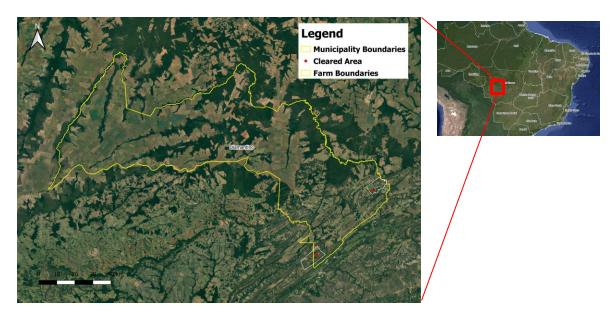
Fazenda Bananal was involved in a land dispute between Deudet Alves de Souza and a group of occupants who demanded the ownership of part of the farm (1). There was debate around the exact location of the farm - in Diamantino or in Alto Paraguai (MT) (2). According to official information available on the TJ-MT (Justice of Mato Grosso) website, the group of occupants bought 100 hectares of Fazenda Bananal; however, the area was part of the farm's legal reserve (3). In November 2019, a judge ordered the occupants to vacate the area. Deudet Alves de Souza won the rights to the property, but was prosecuted for environmental violations in 2016 (4,5).

- (1) https://www.jusbrasil.com.br/diarios/51009043/djmt-19-02-2013-pg-392?ref=previous_button
- (2) https://www.jusbrasil.com.br/diarios/183864345/djmt-tribunal-justica-27-03-2018-pg-161?ref=next_button
- (3) https://transparencia.mpmt.mp.br/includes/simpweb-det-view.php?action=consultar&protocolo=002051-022/2016
- (4) https://www.jusbrasil.com.br/diarios/134667745/doemt-20-01-2017-pg-10
- (5) http://www.radaroficial.com.br/d/6437144182652928

10. Fazenda Santo AntônioDiamantino (Mato Grosso)

Cerrado biome

Property Location



Y ellow border – boundary of Diamantino (Mato Grosso)/ White border – boundary of Fazenda Santo Antônio / Red dot – location of cleared area

Alert Imagery (before and after clearance)

02 Mar 2020 25 Jul 2020



Source: European Union, contains modified Copernicus Sentinel data 2020, processed with EO Browser



Source: European Union, contains modified Copernicus Sentinel data 2 020, processed with EO Browser

10. Fazenda Santo AntônioDiamantino (Mato Grosso)



General Information						
	Fazen	Fazenda Santo Antônio				9010670013926
Property; Registry; CAR	CAR	CAR MT-5103502-5400CD3213524A08				891BBCD6F6F472A42
Size (ha); Coordinates	5,731					-56.04452, -14.27501
Land Clearance						
Period of clearing	02 Ma	r to 25 J	ul 20	20		
Size (ha); Coordinates	96					-56.06780,-14.29968
Inside Forest Code protected areas	No			-	-	
Type of vegetation	Savan	na Park				
Legal Status						
Embargoes	No			-		
Environmental fines	No			-		-
Natural Reserves	No			-		
Indigenous Lands	No			-		
Priority for biodiversity conservation	Veryh	igh				
Ownership						
Company group	Not id	entified				
Other linked properties	No oth	No other properties identified				
Supply Chain						
Main commodity	Soy					
Confirmed supply chain link, level of certainty, and trader	Yes High		Cargill			
Soy Main exporters (municipality)	ADM (46%), B	unge	(23%), A	maggi (16%)	
Warehouses within 50 km radius	58 warehouses, , e.g., ADM (144,000 MT), Amaggi (67,000 MT), Bunge (34,000 MT), Cargill (53,000 MT)					
Supply chain details	Fazenda Santo Antônio supplied soy to Cargill in 2013 and 2014					
Beef Main exporters (municipality) Slaughterhouses sourcing from municipality	JBS (41%), Minerva (17%), Marfrig (16%) 12 different processors sourced beef from Diamantino in 2019, ne.g., 1 owned by JBS (Diamantino - MT), 2 owned by Marfrig (Tangara da Serra - MT, Várzea Grande - MT), 1 owned by Minerva (Várzea Grande - MT)					
Supply chain details	-					
Other supply chain details	-					



Deforestation and land clearance - Any land use change classified as loss of native vegetation by deforestation alert systems

Agrarian conflicts - Includes conflicts regarding land tenure, natural resources (water, forests), slave labor, and other human rights violations

Embargoed areas - Areas where any kind of activity is suspended or unauthorized by the Federal Environmental Agency (IBAMA) oftentimes due to environmental degradation

Environmental fines - List of environmental infractions that resulted in fines addressed to the owner of the property

Forest Code protected areas - Areas defined by the Brazilian Forest Code that have mandatory conservation status in private properties. These include $Legal\,Reserves$ [80% Amazonia biome, 35% Cerrado biome inside Legal Amazon, 20% other areas] and $Permanent\,Preservation\,Areas$ (APP) linked to water and soil conservation (close to river bases, wetlands, slopes, and high hills.) The Legal Reserve and APP areas considered in this report are those self-declared within the Cadastro Ambiental Rural (CAR) system – Brazil's environmental registration system. In some cases, the CAR was also used to find information on ownership because even if it is a self-declared document, sometimes, it provides the most recent information on the probable ownership of a property

Illegal deforestation - Any deforestation event occurring without authorization from the state or Federal Environmental Agency, or any deforestation that is inside a Legal Reserve or Permanent Preservation Area (APP)

Natural Reserves - Officially recognized Natural Reserves according to the National System of Natural Reserves (SNUC – Sistema Nacional de Unidades de Conservação). The SNUC determines jurisdiction of the area - federal, state or local government, or private owner - and how the natural resources may be used by whomin each of the natural reserves' categories

Indigenous lands - Lands under FUNAI (Nacional Foundation for Indigenous People) where local Indigenous populations have customary rights to the land and outside development is prohibited

Priority for biodiversity conservation - Brazilian Ministry of Environment (MMA) lists the biodiversity hotspots in Brazil and the priority of actions for biodiversity conservation in these areas

* * *

The Rapid Response program has received support, in part, from the International Climate and Forest Initiative (NICFI) scheme managed by the Norwegian Agency for Development Cooperation (Norad). This report does not necessarily reflect the standpoints of Norad.

The work of Mighty Earth is supported by Waxman Strategies. Waxman Strategies' work on forest conservation is funded in part by Aidenvironment. Waxman is required under 22 U.S.C. § 614 to disclose that this material is distributed on behalf of the aforementioned organization, working under grant from the Norwegian Agency for Development Cooperation. Additional information is on file with the Department of Justice, Washington, D.C.