



Report 11 April 2020

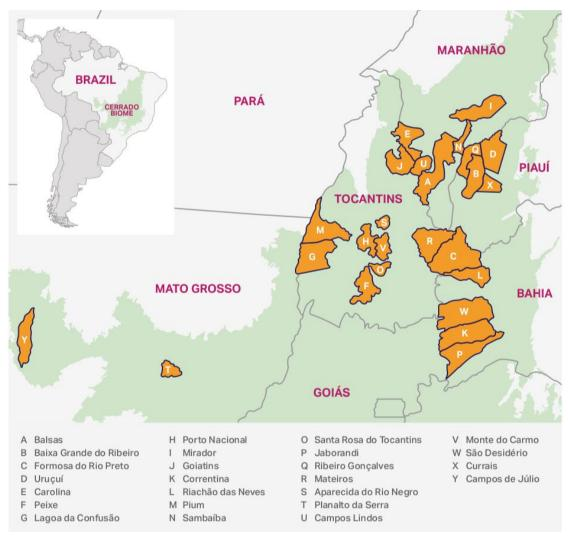


aidenvironment **Waxman**

Executive Summary

This Rapid Response report highlights 13 cases of deforestation within high-deforestation risk municipalities in the Cerrado, as prioritized by the members of the World Business Council for Sustainable Development's (WBCSD) Soft Commodities Forum (SCF). In June 2019, six major soy traders — Archer Daniels Midland (ADM), Bunge, Cargill, COFCO International, Glencore Agriculture, and Louis Dreyfus Company (LDC) — identified 25 priority municipalities in Brazil's Cerrado for targeted interventions to address native vegetation conversion to soy (1). These municipalities (Figure 1) were selected on the basis of: 1) location within the Cerrado biome; 2) relevance to soy planting; 3) where soy is driving native vegetation conversion; and 4) where multiple SCF members are operating.

Soft Commodity Forum prioritization of 25 high-risk municipalities



Map Source: SCF Progress Report December 2019,

https://docs.wbcsd.org/2019/12/WBCSD_Soft_Commodities_Forum_progress_report.pdf

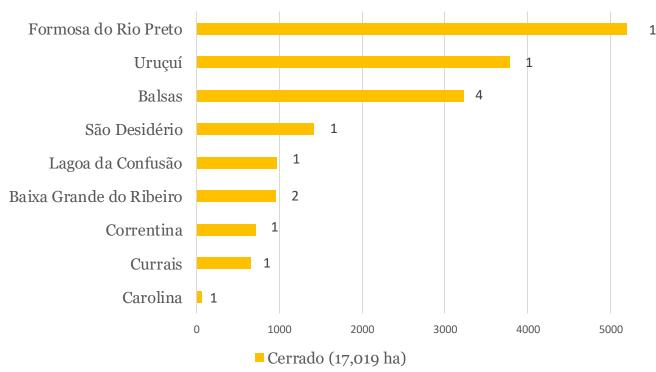
(1) https://www.wbcsd.org/Programs/Food-and-Nature/Food-Land-Use/Soft-Commodities-Forum/News/members-publish-first-common-reports-on-soy-supply-chains

Executive Summary (continued)

We identified and selected the majority of deforestation cases in Formosa do Rio Preto, Correntina, and Balsas, municipalities with the largest deforested area within the Cerrado according to the Brazilian National Institute for Space Research's recently released deforestation data (2). Additional cases of deforestation were selected in the municipalities Lagoa da Confusão, Baixa Grande do Ribeiro, Currais, Uruçuí, and São Desidério.

Since its launch in June 2019, the SCF has not yet implemented any interventions in the 25 high-risk municipalities. The SCF has said that it will being targeted action in 2020, and approaches may include financial incentives to protect native vegetation from legal deforestation, intensified soy and livestock productivity, supporting Forest Code implementation, and facilitating soy expansion in degraded areas. However, concrete details on what these activities would entail are still absent (3).





⁽²⁾ http://terrabrasilis.dpi.inpe.br/app/dashboard/alerts/biomes/cerrado/daily/

⁽³⁾ https://docs.wbcsd.org/2019/12/WBCSD Soft Commodities Forum progress report.pdf

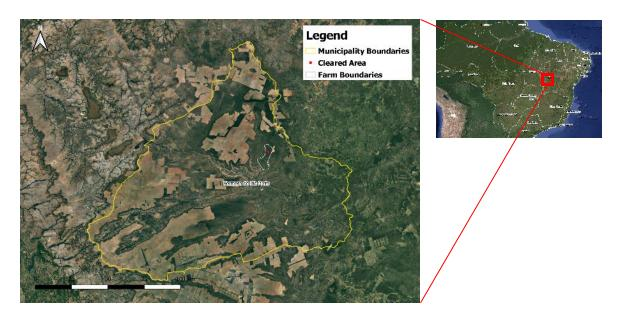
Table of Contents

Cerrado biome

1.	(Formosa do Rio Preto, Bahia)	5
2.	Fazenda Serra Branca I / Fazenda Piquizeiro / Fazenda Berwanger II - Part 1 (Uruçuí, Piauí)	8
3 ·	Vão do Uruçú (Balsas, Maranhão)	11
4.	Fazenda Rio Grande / Fazenda Rio Bonito e Outras (São Desidério, Bahia)	13
5 ·	Fazenda Dois Rios (Lagoa da Confusão, Tocantins)	16
6.	Fazenda Integrada (Fazenda Cabeceira Grande II / Fazenda Capão Bonito) (Correntina, Bahia)	19
7•	Fazenda Santa Anitta (Currais, Piauí)	21
8.	Fazenda Chapada do Gulim II, III and IV (Baixa Grande do Ribeiro, Piauí)	23
9.	Fazenda Condomínio Laranjeira Lotes 01-02-03-07-09- 10-11-12-14-15 (Baixa Grande do Ribeiro, Piauí)	26
10.	Fazenda do Morro (Balsas, Maranhão)	29
11.	Fazenda Lima (Balsas, Maranhão)	31
12.	Fazenda São José (Balsas, Maranhão)	33
13.	Fazenda Paraíso (Carolina, Maranhão)	35

1. Fazenda Bom Jardim e Outras (Fazenda Parceiro) Cerrado (Formosa do Rio Preto, Bahia) biome

Property Location



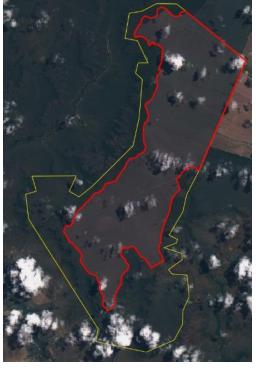
Y ellow border – boundary of Formosa do Rio Preto (Bahia) / White border – boundary of Fazenda Bom Jardim e Outras / Red dot – location of cleared area

25 Jan 2020



Source: European Union, contains modified Copernicus Sentinel data 2019, processed with EO Browser

30 Mar 2020



Source: European Union, contains modified Copernicus Sentinel data 2019, processed with EO Browser

1. Fazenda Bom Jardim e Outras (Fazenda Parceiro) Cerrado (Formosa do Rio Preto, Bahia) **biome**

Camana	l Information					
Genera	Imformation	Eaganda Dom Jandi	m o Outrog (For	zanda	l	
Property: Registry		Fazenda Bom Jardim e Outras (Fazenda Parceiro)		zenua	9501812502796	
Size (ha)	; Coordinates	9,120		-45.	49176, -10.83894	
Land Cl	earance					
Period of	fclearing	25 Jan 2020 to 30 I	Mar 2020			
Size (ha):	; Coordinates	5,200		-45.4	47565, -10.80030	
Inside Fo	orest Code protected areas	No				
Type of v	egetation	Wooded Savanna				
Legal St	atus					
Embargo	oes	No	-			
Environ	mental fines	No	-		-	
Natural I	Reserves	Yes	Área de Prote Preto	eção An	nbiental do Rio	
Indigeno	ous Lands	No	-			
Priority f	for biodiversity conservation	Extremely high	•			
Owners	hip					
Company	y group	SLC Agrícola				
Other lin	ked properties	16 properties in 6 different states, reportedly totaling 47 4,924 ha (owned by SLC Agrícola, SLC LandCo, or leased)				
Supply	Chain					
Main cor		Soy				
Confirme	ed supply chain relation	Yes				
Soy	Main traders in municipality	Bunge (27 %), Horit Cargill (6%) and Do				
	Warehouses within 50 km radius	11 warehouses, e.g.: 1 warehouse owned by Cargill Agricola (50,000 MT), 1 warehouse owned by Bunge Alimentos (50,000 MT) and 1 warehouse owned by ALZ Grãos (50,000 MT)				
	Supply chain details	SLC Agrícola's cust Grãos (formerly An				
Beef	Main traders in municipality	JBS (100%)				
	Slaughterhouses sourcing from municipality	7 different regional Formosa do Rio Pre		s sourc	ed cattle from	
	Supply chain details	-				

1. Fazenda Bom Jardim e Outras (Fazenda Parceiro) Cerrado (Formosa do Rio Preto, Bahia) **biome**

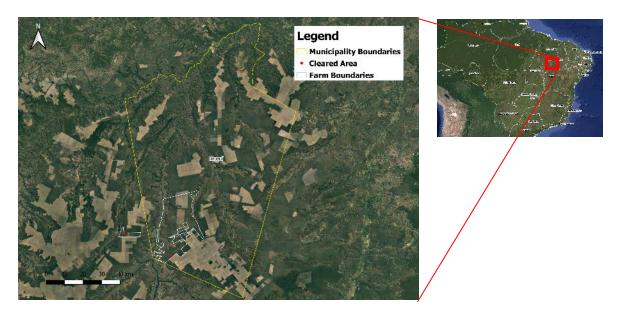
Between 25 January and 30 March 2020, a total of 5,200 hectares has been cleared on Fazenda Bom Jardim e Outras (Fazenda Parceiro), which is owned by SLC Agrícola, the largest listed soy bean producer in Brazil (1). SLC Agrícola had previously cleared 1,355 hectares of native vegetation on this farm between March 7, 2019 and May 5, 2019 (2). Fazenda Parceiro consists of five areas and is used for soy production. One of these areas, totalling 10,830 hectares, is leased from a third party. The other areas are either owned outright by SLC Agrícola (27,564 ha) or owned through SLC LandCo (3,680 ha), its farmland investment joint venture with UK-based Valiance Fund (2, 3). According to SLC Agrícola's 2019 Management Report, the companies' clients include Cargill, Bunge and ALZ Grãos (former Amaggi & LD Commodities), jointly accounting for 58.1 percent of the company's net revenue (4).

The CAR confirms SLC Agrícola as the current manager of Fazenda Parceiro (5). The company Tebex Empeendimentos Ltda is likely involved with the property, since it is registered in the government cadastre system (SIGEF) under Fazenda Bom Jardim e Outros, an aggregate of Fazenda Bom Jardim I, Fazenda Bom Jardim Remanescente, Fazenda Jefforson and Fazenda Soraya, all owned by Tebex Empeendimentos Ltda (6). This company, with a turnover of USD 2.06 m in 2018, is involved with land investment, soy and sugarcane production, and cattle rearing (7,8).

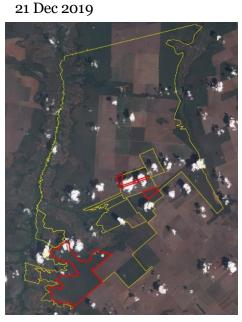
- (1) https://www.slcagricola.com.br/en/nossas-fazendas/fazenda-parceiro/
- (2) https://chainreactionresearch.com/the-chain-slc-agricola-clears-1355-hectares-of-cerrado-vegetation-despite-customer-zero-deforestation-commitments/
- (3) http://ri.slcagricola.com.br/ptb/2854/20745_745135..pdf
- (4) http://ri.slcagricola.com.br/ptb/2854/20745_745135.pdf
- (5) http://geobahia.inema.ba.gov.br
- (6) https://sigef.incra.gov.br
- (7) https://orbis.bvdinfo.com
- (8) https://cnpjs.rocks/cnpj/68238401000118/tebex-empreendimentos-ltda.html

2. Fazenda Serra Branca I / Fazenda Piquizeiro Cerrado / Fazenda Berwanger II - Part 1 (Uruçuí, Piauí) biome

Property Location



Y ellow border – boundary of Uruçuí (Piauí) / White border – boundary of Fazenda Serra Branca; Fazenda Piquizeiro; Fazenda Berwanger II – Part 1 / Red dot – location of cleared area



Source: European Union, contains modified Copernicus Sentinel data 2019, processed with EOB rowser



2. Fazenda Serra Branca I / Fazenda Piquizeiro Cerrado / Fazenda Berwanger II - Part 1 (Uruçuí, Piauí) biome

Gene	eral Information				
		Fazenda Serra Bra			1280310080604/
Prope	erty; Registry	Piquizeiro / Fazenda Berwanger II - 9501901164241 /			
a: a		Part 1			9500503267808
	ha); Coordinates	52,950 -44.73196, -8.100			-44.73196, -8.1003
_	Clearance	_			
	dofclearing	21 Dec 2019 to 30	Mar 2020		
	ha); Coordinates	3,784			-44.75537, -8.25290
	e Forest Code protected areas	No			
	ofvegetation	Wooded Savanna			
_	lStatus				
Emba		No	-		
	onmental fines	No	-		-
	ral Reserves	No	-		
	enous Lands	No	-		
J J		No			
Own	ership				
		Serra Branca Agrícola (Grupo Tomazini, Nutriza/Friato			
r r y S - r		Alimentos)			
		7 other properties totalling 30,272 ha. All in Uruçuí:			
		Fazenda Planalto do Uruçuí (26,297 ha), Fazenda Fortuna (1,690 ha), Fazenda Pinheiro (476 ha), Fazenda Gameleira			
Other	linked properties	(1,690 ha), Fazenda Pinneiro (476 ha), Fazenda Gameieira (569 ha), Fazenda Água Branca II (960 ha), Fazenda Nova			
		ou Bonita / Part 1 (200 ha) and Fazenda Berwanger II - Part			
		2 (80 ha)			
Supp	oly Chain	2 (60 lia)			
	commodity	Soy			
	rmed supply chain relation	No			
Soy			(21%) Risa (12%)	Bunge (3%), Domestic
Doj	Main traders in municipality	Consumption (529			zange (370), zomesta
		13 warehouses, e.g.: 1 warehouse owned by farm under ale			
	Warehouses within 50 km	Serra Branca Agricola (5,385 MT), 1 warehouse owned by			
	radius				varehouse owned by
		ALS Grãos (53,729 MT)			
	Supply chain details	-			
Beef	Main traders in municipality	Meridional Meats	(89%) and Pa	ımpa F	Foods (9%)
	Slaughterhouses sourcing from municipality	1 local beef proces	sor sourced c	attle fi	rom Uruçuí in 2018
	Supply chain details	Three owners of th (mainly in GO)	ne farm under	r alert	operate cattle farms
Other	supply chain details	-			

2. Fazenda Serra Branca I / Fazenda Piquizeiro Cerrado / Fazenda Berwanger II - Part 1 (Uruçuí, Piauí) biome

Serra Branca Agrícola is a project of Grupo Tomazini, Nutriza/Friato for integrated operations in Uruçuí, Piauí (1). Serra Branca Agrícola's activities include corn, soy, and animal feed production and operating warehouses and poultry slaughterhouses.

Nutriza/Friato operates 30,000 hectares of soy plantations and 20,000 hectares of corn plantations (2). These plantations are used to feed 35,000 animals in 500 poultry farms (3). Nutriza/Friato poultry products are exported to Asia, Africa, the Middle East, and Russia (4).

Grupo Tomazini is associated with a case of illegal land grabbing (grilagem de terras). In 2017, land grabber João Batista Fernandes (known as JB) bought Terra Imóveis for a paltry price and shortly afterwards sold it to the Tomazini Group for BRL 80 million (5). There is also an active lawsuit against Serra Branca Agrícola filed by José Maria Martins de Sousa in which he declares that an inherited farm from his parents was illegally occupied by Serra Branca Agrícola's crop plantations (6).

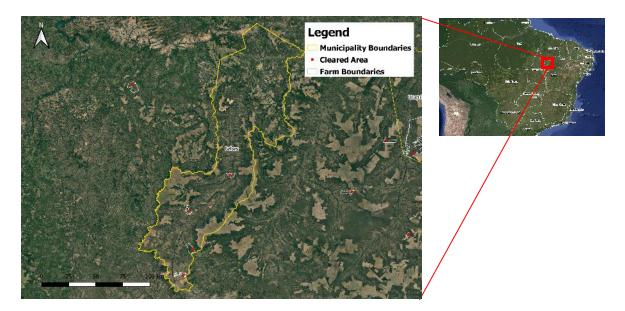
The Tomazini family started investing in farmlands in the 1980s through the company Agropecuária Ipuã. The family expanded its operations through Nutriza/Friato Alimentos in Pires do Rio (GO), Fazenda Santa Maria in Caldas Novas (GO), Armazéns Gerais Ipuã in Ipameri (GO), and Serra Branca Agrícola in Uruçuí (PI). In 2016, the group announced an investment of BRL 1 billion in its operations in Piauí, including the establishment of a chicken slaughterhouse plant in partnership with Mitsubishi (7) (8), apparently not yet completed.

From 1995-1999, Francisco Roberto Tomazini, the CEO of Grupo Tomazini, was state deputy in Goiás (9). His wife, Cida Tomazini was may or for three mandates of Pires do Rio, where Friato Alimentos is headquartered, and recently launched her candidacy for the 2020 municipal elections (10).

- (1) https://www.voutube.com/watch?v=4zEthCu691M
- (2) https://www.jornalopcao.com.br/ultimas-noticias/presidente-da-friato-diz-que-o-brasil-precisa-de-um-lider-com o-m arconi-perillo-119381/
- (3) https://revistagloborural.globo.com/Colunas/melhores-do-agronegocio/noticia/2018/10/mercado-ampliado.html
- (4) https://www.youtube.com/watch?time_continue=232&v=rT212zLacsU&feature=emb_logo
- (5) http://www.portalgilbues.com.br/2017/03/advogados-revelam-que-ha-gente-poderosa.html
- (6) https://tj-pi.jusbrasil.com.br/jurisprudencia/340154801/agravo-de-instrumento-ai-5263820158180042-pi-201600010033001/inteiro-teor-340154812?ref=serp
- $(7) \quad \underline{https://180 graus.com/pedro-alcantara/grupo-promete-investir-r-1-bilhao-e-gerar-3-mil-empregos-diretos-no-piaui}$
- (8) https://cidadeverde.com/noticias/230545/japao-pode-investir-r-1-bilhao-em-abate-de-aves-no-piaui
- (9) https://portal-legado.al.go.leg.br/deputado/perfil/deputado/1607
- (10) https://diariodegoias.com.br/pre-candidata-em-pires-do-rio-cida-tomazini-se-filia-ao-podemos/

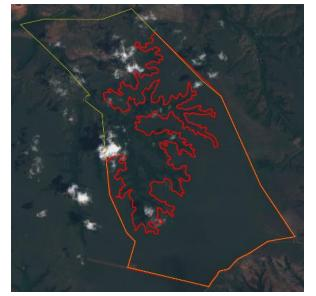


Property Location

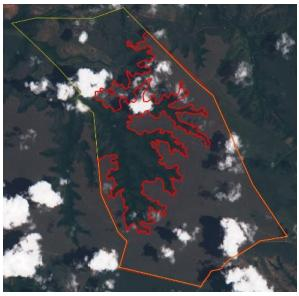


Y ellow border – boundary of Balsas (Maranhão) / White border – boundary of Vão do Uruçú / Red dot – location of cleared area





Source: European Union, contains modified Copernicus Sentinel data 2019, processed with EO Browser



Source: European Union, contains modified Copernicus Sentinel data 2019, processed with EO Browser

3. Vão do Uruçú (Balsas, Maranhão)



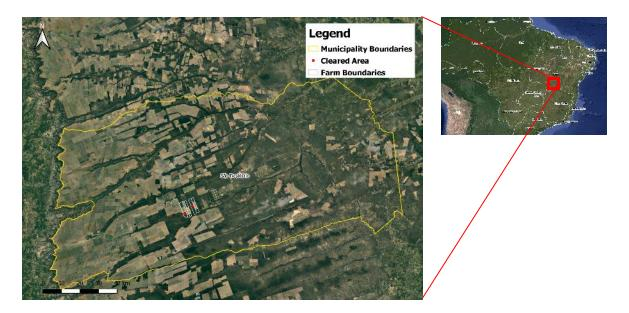
G 1:	T C				
	Information	TT 1 TT /			0.0
Property;		Vão do Uruçú			1090880131101
	Coordinates	4,427			-46.63219, -9.05567
LandCle					
Period of o		24 Nov 2019 to 22 Feb	2020		
	Coordinates	2,643		-46.61407, -	
	rest Code protected areas	Yes	86 ha	inside	declared Legal Reserve
Typeofve		Forested Savanna			
LegalSta					
Embargoe		No	-		
Environm	entalfines	No	-		-
Natural R	eserves	No	-		
Indigenou	ıs Lands	No	-		
Priority fo	or biodiversity conservation	Extremelyhigh			
Ownersh	nip				
Company	group	Agroflorestal Alvorada	1		
Other linked properties		11 properties totalling: hectares), Fazenda Boa (1,175 ha), Fazenda No Raimundo (1,026 ha), Roça (572 ha), Fazenda Gleba São Pedro (278 l	a Esperança (ssa Senhora A Fazenda São a Uruçú (507)	1,816 ha), Faz Aparecida (1, José (981 ha) ha), Fazenda	zenda São Guilherme 098 ha), Fazenda São), Fazenda Brejo da 1 Parnaíba (401 ha),
Supply C	hain				
Main com		Soy			
Confirmed	d supply chain relation	No			
Soy	Main traders in municipality	ALZ Commodities (219 Cargill (13%), Bunge (5	5%), ADM (49	6) and others	s(10%)
	Warehouses within 50 km radius	9 warehouses, e.g. three warehouses owned by Agrinvest Brasil (61,94 MT) and three warehouses owned by Weisul Agricola (997,161 MT)			
	Supply chain details	-			
Beef	Main traders in municipality	No data			
	Slaughterhouses sourcing from municipality	12 different regional be	eefprocessors	ssourcedcat	tle from Balsas in 2018
	Supply chain details	-			
Other sup	ply chain details	-			

The property Vão do Uruçú is registered under different ownership in different property registration systems. In SIGEF, the land is registered under Alfredo and Odair Schreiber (1), while under the SNCR system, the farm is registered under Agroflorestal Alvorada, an agribusiness company with soy production as its main economic activity (2). In 2009, the company presented a project to deforest 5,180 hectares of native vegetation in the Cerrado in Alto Parnaíba and Balsas to implement a charcoal project (3). While the ownership of Vão do Uruçú remains unclear, charcoal may link Agroflorestal Alvorada with the other supposed owners of the farm, the Schreiber family. The Schreiber family was formerly involved in a land repossession issue with Agropecuária Caracol, Euclides de Carli and Maria Cecília Prata de Carli (4). Euclides de Carli is an accused land grabber (5) who passed away in June 2019 (6). The conflict between the Schreiber family, Agropecuária Caracol, and the de Carli family was dismissed in July 2019 as neither the Schreiber family nor the other claimants were present to proceed with the lawsuit (7).

- (1) https://sigef.incra.gov.br/submissao/submissao/1298726/
- (2) https://www.empresascnpj.com/s/empresa/agroflorestal-alvorada-ltda/08117819000145
- (3) https://www.gp1.com.br/colunistas/audiencia-publica-discute-projeto-de-desmatamento-no-cerrado-4146.html
- 4) https://www.jusbrasil.com.br/diarios/documentos/728709998/andamento-do-processo-n-1065-8420098100026-reintegracao-05-07-2019-do-tima?ref=feed
- (5) https://reporterbrasil.org.br/2018/09/empresario-euclides-de-carli-acusado-mortes-roubo-terras-nordeste
- (6) http://sindag.org.br/nota-de-pesar-falecimento-do-1 o-presidente-do-sindag-euclides-de-carli
- (7) https://www.jusbrasil.com.br/diarios/documentos/728709998/andamento-do-processo-n-1065-8420098100026-reintegracao-05-07-2019-do-tima?ref=feed

4. Fazenda Rio Grande / Fazenda Rio Bonito e Outras (São Desidério, Bahia)

Property Location



Y ellow border – boundary of São Desidério (Bahia) / White border – boundary of Fazenda Rio Grande; Fazenda Rio Bonito e Outras / Red dot – location of cleared area



4. Fazenda Rio Grande / Fazenda Rio Bonito e Cerrado Outras (São Desidério, Bahia)



Gene	eral Information				
Prope	erty; Registry	Fazenda Rio Grande / Fazend Outras (Fazenda Eliane)	o e 9500767493032 / 9500257007540		
Size (ha); Coordinates	7,449	-45.62217, -12.93761		
Land	l Clearance				
Perio	dofclearing	16 Dec 2019 to 19 Feb 2020			
Size (ha); Coordinates	1,419		-45.62281, -12.93624	
Insid	e Forest Code protected areas	No -		-	
Туре	ofvegetation	Forested Savanna			
	lStatus				
	rgoes	No -			
Envir	onmental fines	No -		-	
Natur	al Reserves	No -			
Indig	enous Lands	No -			
	ity for biodiversity	V/ l. ! _ l.			
	ervation	Very high			
Own	ership				
Comp	oany group	Grupo Eliane (Agropecuária Eliane, Sementes Eliane, Sementes e Algodoeira Eliane)			
Other linked properties		Four other properties totaling 5,146 ha. All in São Desidério: Fazenda Rio Bonito e Outras consists of Fazenda Boa Sorte Gleba A (1,668 ha), Fazenda Cachoeirinha Gleba A (1,465 ha), Fazenda Omar (966 ha) and Fazenda Rio Bonito (1,047 ha). Other sources (Reuters) point to a total of 13,000 ha.			
Supp	oly Chain				
	commodity	Multiple			
	rmed supply chain relation	Yes			
Soy	Main traders in municipality	ADM (23%), Multigrain (17%) (9%), Cargill (8%), COFCO (4 and others (1%)			
	Warehouses within 50 km radius	67 warehouses, e.g.: 2 warehouses owned by Bunge (85,810 MT), 5 warehouses owned by the Kurek family that owns Grupo Eliane (69,233 MT), and 5 warehouses owned by Grato Agropec S/C (approximately 1,000,000 MT)			
	Supply chain details	Soy bean seeds are sold to soy producers (e.g. SLC Agrícola) and soy traders (Reuters)			
Beef	Main traders in municipality	JBS (100%)			
	Slaughterhouses sourcing from municipality	17 different regional beef prod Desidério in 2017	cessors sou	rced cattle from São	
	Supply chain details	-			
Other	supply chain details	-			

4. Fazenda Rio Grande / Fazenda Rio Bonito e Cerrado Outras (São Desidério, Bahia)

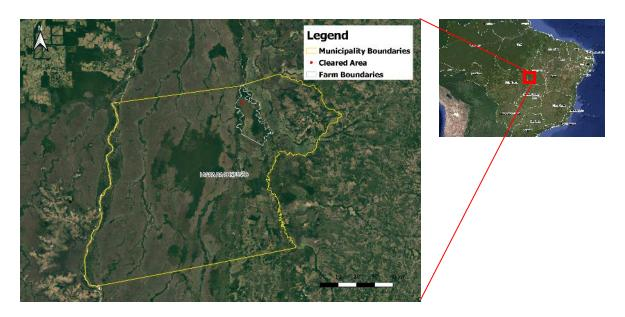
biome

Fazenda Rio Grande and Fazenda Rio Bonito e Outras (part of Fazenda Eliane) are owned by members of the Kurek and Seifert families and linked to Agropecuária Eliane Ltda, part of Grupo Eliane, an agribusiness company active in soy, cotton, and corn production (1, 2). Grupo Eliane 'invoices BRL 60 million per year' and 'saw a revenue jump up to 20 percent in 2018' due to good harvest results (3). Grupo Eliane reportedly grows soy on 4,300 hectares and dedicates a similar area to both cotton and corn production, and one of the group's companies, Sementes Eliane, provides seeds to soy producers such as SLC Agrícola and Synagro Comercial Agrícola (3, 4). Sementes Eliane is also part of the consortium "Soja Livre," which gathers producers of non-GMO soybeans (5).

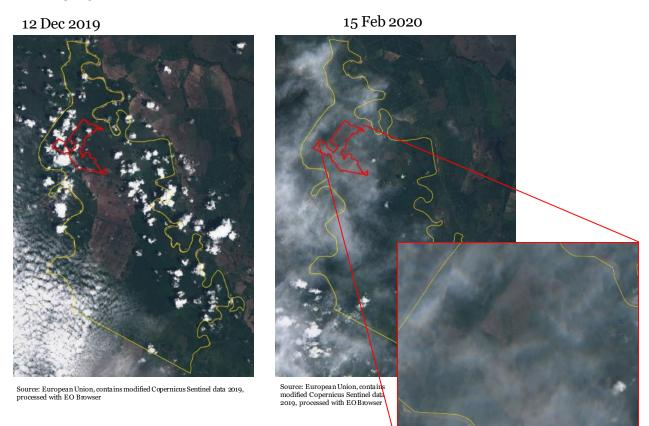
In 2014, the president of Grupo Eliane sold cotton to Glencore and CGG Trading (6). In 2018, he was among the farmers that benefited from the Cotton Plantation Incentive Programme (PROALBA) (7).

- (1) http://www.sintegra.gov.br
- (2) https://cnpi.services/23750968000130/agropecuaria-eliane-ltda
- (3) https://br.reuters.com/article/businessNews/idBRKBN1GY3BQ-OBRBS
- (4) http://sementeseliane.com.br/
- (5) http://diadecampo.com.br/zpublisher/materias/Materia.asp?id=34282&secao=Not%EDcias
- (6) https://www.conab.gov.br
- (7) https://aiba.org.br/wp-content/uploads/2016/11/informaiba-nov-16-online.pdf

Property Location



Y ellow border – boundary of Lagoa da Confusão (Tocantins) / White border – boundary of Fazenda Dois Rios / Red dot – location of cleared area



5. Fazenda Dois Rios

(Lagoa da Confusão, Tocantins)



General Information					
Property; Registry	Fazend	la Dois Rios	No registration		
Size (ha); Coordinates	29,739		-49.90396,-10.74254		
Land Clearance					
Period of clearing	12 Dec	2019 to 15 Feb 2020			
Size (ha); Coordinates	969		-49.94822,-10.65841		
Inside Forest Code protected areas	No	-	-		
Type of vegetation	Woody	-grass Savanna			
Legal Status					
Embargoes	No	-			
Environmental fines	No	_	-		
Natural Reserves	Yes	Reserva Particular do Patri Javaés	mônio Natural Bico Do		
Indigenous Lands	No	-			
Priority for biodiversity	Vonych	iah			
conservation	Veryh	ıgn			
Ownership					
Company group	Fazenda Dois Rios Ltda, D.M. Exploração Agropecuária				
Other linked properties	Three other properties registered under Auke Dijkstra e Outros totalling 15,530 ha. In Ribeiro Gonçalves: Fazenda Boa Esperança – Gleba 01 - Part 1 and 2 (15,415 ha). In Ponta Grossa: Fazenda Tapera Part 1 (65 ha). In São José dos Quatro Marcos: Fazenda Mapasaje Part 1 (50 ha)				
Supply Chain					
Main commodity	Multip	le			
Confirmed supply chain relation	No				
Soy Main traders in municipality	Glenco	re (56%) and Domestic Cons	sumption (44%)		
Warehouses within 50 km radius	28 warehouses, e.g.: one warehouse owned by farm under alert Fazenda Dois Rios Ltda (39,560 MT), two warehouse owned by Marcelo Pedro de Moraes (522,000 MT) and on warehouse owned by Armazem Gerais Morro da Pedra Ltd (68,689 MT)				
Supply chain details	-				
Beef Main traders in municipality	Gurupi and otl	rativa dos Produtores de Car (78%), Boi Brasil (18%), Fri 1ers (1%)	gorífico Paraíso (3%)		
Slaughterhouses sourcing from municipality		o different beef processors sourced cattle from Lagoa da onfusão in 2019, e.g.: 1 owned by Cooperfrigo (Gurupi- O)			
Supply chain details	-				
Other supply chain details	-				

5. Fazenda Dois Rios

(Lagoa da Confusão, Tocantins)



The area under alert, where nearly 1,000 hectares of native vegetation was cleared between 12 Dec 2019 and 15 Feb 2020, is not registered in the Brazilian rural cadaster systems SIGEF or SNCI. In the CAR system, the property is self-declared under the name of Fazenda Dois Rios Ltda (1). Fazenda Dois Rios is a joint-venture headed by Auke Dijkstra and Juarez Slaviero Miro Guimarães in partnership with Two Rivers Farm/Harvest Capital Asset Management LLC, a US-based company. Fazenda Dois Rios grows soy in the dry season and rice in the wet season (2, 3).

Juarez Slaviero Miro Guimarães owns several companies in the timber and agribusiness sectors in the states of Paraná, Mato Grosso and Tocantins (4).

Harvest Capital Asset Management LLC invested USD 32 million in Fazenda Dois Rios Farm (5). It also invests in Paraíso Agroflorestal Ltda, owner of Fazenda Paraíso, in Lambari d'Oeste (MT) (6).

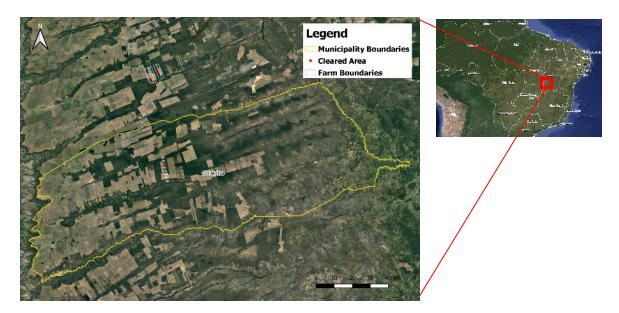
There are several 'reforestation agreement terms' (TECORDA, in Portuguese) between Fazenda Dois Rios and the Tocantins State Environment Office (Processo: 468-2005; 465-2005; 469-2005, 462-2005). The agreements were established due to illegal deforestation in the mandatory environmental reserve of the farm (7,8).

The State Prosecutor's Office in Tocantins is investigating Fazenda Dois Rios for its impacts on the Formoso River linked to a dam supporting the company's activities (9).

- $(1) \quad \underline{h\ ttp://site.sigcar.com.br/tocantins/pesquisa_publica/inicio.jh\ tml}$
- (2) https://chainreactionresearch.com/report/brazilian-state-of-tocantins-a-hotspot-for-cerrado-deforestation
- (3) http://www.paginarural.com.br/noticia/58702/tocantins-fazenda-dois-rios-recebe-22-colheitadeiras-1175-john-deere
- (4) https://www.consultasocio.com/q/sa/juarez-slaviero-miro-guimaraes
- (5) https://www.planetaarroz.com.br/noticias/3,777/Arroz_irrigado_no_Norte_atrai_capital_americano
- (6) https://www.consultasocio.com/q/sa/harvest-capital-asset-management-llc
- (7) https://www.jusbrasil.com.br/diarios/49931179/doeto-17-01-2013-pg-73?ref=serp
- (8) https://www.jusbrasil.com.br/diarios/49931178/doeto-17-01-2013-pg-72?ref=serp
- (9) Procedimento Investigatório Criminal 2019.0004023, consulted at https://mpto.mp.br/cidadao/ejud-search and https://www.oeco.org.br/reportagens/24833-riziculturas-drenam-lagos-no-araguaia/


6. Fazenda Integrada (Fazenda Cabeceira Grande Cerrado II / Fazenda Capão Bonito) (Correntina, Bahia) biome

Property Location



Y ellow border – boundary of Correntina (Bahia) / White border – boundary of Fazenda Integrada (Fazenda Cabeceira Grande II / Fazenda Capão Bonito) / Red dot – location of cleared area

31 Dec 2019



modified Copernicus Sentinel data 2019, processed with EOBrowser

24 Feb 2020



Source: European Union, contains modified Copernicus Sentinel data 2019, processed with EO Browser

6. Fazenda Integrada (Fazenda Cabeceira Grande Cerrado II / Fazenda Capão Bonito) (Correntina, Bahia) biome

Gener	ral Information				
Proper	ty; Registry	Fazenda Integrada (Fazen		Grande II 90 10751001965 / 90 10751002007	
•		and Fazenda Capão Bonito			
	a); Coordinates	2,029		-45.578788,-13.43490	
	Clearance				
	ofclearing	31 Dec 2019 to 24 Feb 202	0		
	a); Coordinates	7 24		-45.58922, -13.40979	
	Forest Code protected areas	No	-	-	
	fvegetation	Forested Savanna			
	Status		_		
Embar		No	-		
	nmentalfines	No	-	-	
	al Reserves	No	-		
Indige	nous Lands	No	-		
Priorit	y for biodiversity conservation	Extremelyhigh			
Owne	rship				
Company group		No group name identified but related companies include Hendrikx Transporte e Comércio de Cereais and Luziana Embutidos e Defumados			
Other linked properties		Three other properties totalling 2,278 ha. In Correntina: Fazenda Brasholanda II (1,605 ha), Fazenda Integrada I (450 ha). In Lapa: Fazenda São Francisco (223 ha)			
Suppl	y Chain				
Main c	ommodity	Soy			
Confir	med supply chain relation	Yes			
Soy	Main traders in municipality	ADM (46%), ALZ Commod (3%)	lities (29%), M	Iultigrain (22%) and Bunge	
	Warehouses within 50 km radius	43 warehouses, e.g.: 14 warehouses owned by Sérios Agropecuária (around 1,000,000 MT), five warehouses owned by Grato Agropec S/C (991,000 MT) and one warehouse owned by SLC Agrícola (25,039 MT)			
	Supply chain details	-			
Beef	Main traders in municipality	JBS (100%)			
	Slaughterhouses sourcing from municipality Supply chain details	16 different regional beef p in 2017	rocessors so u	rced cattle from Correntina	
Others	supply chain details	Relative in nearby farm Fa LDC Brasil, Cargill, and Se			

Fazenda Integrada consists of two integrated farms: Fazenda Cabeceira Grande II and Fazenda Capão Bonito. William Vidal Hendrikx owns the farm, while Wanderley Nentwig manages the farm (1). The latter received rural insurance for soy production in 2018 (2) and was included by the Treasury Department of the State of Bahia in the Cotton Plantation Incentive Programme (PROALBA) in 2013, receiving fiscal benefits (3). Roberto Vidal Hendrikx, brother of William Vidal Hendrikx, runs a different farm in Correntina (Fazenda Integrada III) that supplied cotton to LDC Brasil, Cargill, and Serrana Textil Ltda in 2014 (4). Both Hendrikx brothers received rural insurance for soy production in the past (2). William operates Hendrikx Transporte e Comércio de Cereais and Luziana Embutidos e Defumados, two companies concentrated in Lapa (PR) that are mainly involved in distribution and wholesale, including soy and cotton. He was fined in 2016 for violating an environmental embargo in Fazenda Santa Cruz in Correntina (BA), located 5 km away from Fazenda Integrada (5).

- (1) https://www.beefpoint.com.br/conheca-as-21-propriedades-finalistas-do-iv-premio-produzindo-certo/
- (2) https://www.gov.br/agricultura/pt-br/assuntos/riscos-seguro/seguro-rural/produtores-beneficiados
- (3) https://vdocuments.net/lista-de-empresas-incentivadas-13-08-18-sefazbagovbr-tipo-cnpicpf-razao.html
- (4) https://www.conab.gov.br
- (5) http://dadosabertos.ibama.gov.br/dataset/termos-de-embargo

7. Fazenda Santa Anitta (Currais, Piauí)



Property Location



Y ellow border – boundary of Currais (Piauí) / White border – boundary of Fazenda Santa Anitta / Red dot - location of cleared area



Source: European Union, contains modified Copernicus Sentinel data 2019, processed with EO Browser

24 Feb 2020



7. Fazenda Santa Anitta (Currais, Piauí)



General Information						
Property; Registry	Fazenda Santa Ani	tta	9999209968150			
Size (ha); Coordinates	762	762 -44				
Land Clearance	,					
Period of clearing	31 Dec 2019 to 24 I	Feb 2020				
Size (ha); Coordinates	662	662 -44.79860, -8.9328				
Inside Forest Code protected ar	eas No	-	-			
Type of vegetation	Wooded Savanna					
Legal Status						
Embargoes	No	-				
Environmental fines	No	-	-			
Natural Reserves	No	-				
Indigenous Lands	No	-				
Priority for biodiversity conservation	No	No				
Ownership						
Company group	Cem-Indústria e Co	omércio de Produtos	Plásticos			
Other linked properties	One other property (1,889 ha)	vin Currais: Fazenda	a São Pedro / São Pedro			
Supply Chain	<u> </u>					
Main commodity	Soy					
Confirmed supply chain relation	n No					
Soy Main traders in municipality	Domestic Consum	otion (93%) and Oleo	plan (7%)			
Warehouses within 50 k radius	(62,358 MT), 1 war	17 warehouses, e.g.: 2 warehouses owned by Bunge Alimentos (62,358 MT), 1 warehouse owned by Agrex do Brasil (25,986 MT) and 1 warehouse owned by Ceagro Agronegocios (25,986 MT)				
Supply chain details	-	-				
Beef Main traders in municipality	No data					
Slaughterhouses sourcing from municipality	ng No data					
Supply chain details	-					
Other supply chain details	-					

Nearly 700 ha of native vegetation was cleared in Fazenda Anitta between 31 Dec 2019 and 24 Feb 2020. Its owner received rural insurance for soy production in 2016 (1). In March 2016, he requested the Environment Secretariat of Piauí to transfer operation licenses and deforestation authorization from Fazenda Pirajá to Fazenda Santo Antônio and Fazenda Anitta in Currais (PI) (2). There is a lawsuit filed by Monsanto against the owner of Fazenda Anitta due to the property's debt (3). The owner of Fazenda Anitta also seems to own a plastics company in Bahia (4).

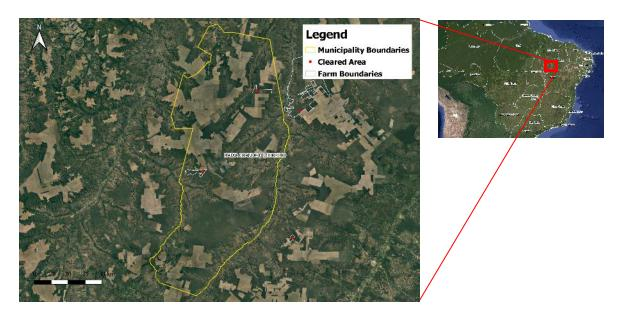
- (1) https://www.gov.br/agricultura/pt-br/assuntos/riscos-seguro/seguro-rural/produtores-beneficiados
- (2) www.diariooficial.pi.gov.br/diario/201603/DIARIO31_edb3057bd3.pdf
- (3) https://www.jusbrasil.com.br/processos/219495076/processo-n-0800760-7120188180077-do-tipi
- (4) https://www.consultasocio.com/q/sa/marcelo-jose-marchesan

8. Fazenda Chapada do Gulim II, III and IV

(Baixa Grande do Ribeiro, Piauí)



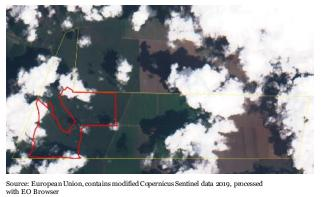
Property Location



Y ellow border – boundary of Baix a Grande do Ribeiro (Piauí) / White border – boundary of Fazenda Chapada do Gulim II, III and IV / Red dot - location of cleared area

Alert Imagery (before and after clearance)

10 Jan 2020



30 Jan 2020



Source: European Union, contains modified Copernicus Sentinel data 2019, processed with EO Browser

8. Fazenda Chapada do Gulim II, III and IV

(Baixa Grande do Ribeiro, Piauí)



General Information						
Property; Registry	Fazenda Chapada do Gu	ılim II, III aı	nd IV	9501652760815		
Size (ha); Coordinates	3,202					
Land Clearance				, , ,		
Period of clearing	10 Jan to 30 Jan 2020					
Size (ha); Coordinates	566	566 -44.98871, -8.14504				
Inside Forest Code protected area	Yes 38 ha inside declared Legal Reserve					
Type of vegetation	Wooded Savanna					
Legal Status						
Embargoes	No	-				
Environmental fines	No	-		-		
Natural Reserves	No	-				
Indigenous Lands	No	-				
Priority for biodiversity conservation	No					
Ownership						
Company group	Terras Imóveis Empreendimento, JB Carbon, JB Equipamentos Agrícolas					
Other linked properties	Three properties totalling at least 4,428 ha. In Redenção					
Supply Chain						
Main commodity	Real estate					
Confirmed supply chain relation	No					
Soy Main traders in municipality	Bunge (22%), CHS (18% ADM (4%), ALZ Comm (8%) and others (19%)					
	(0/0) and others (19/0)					
Warehouses within 50 km radius	18 warehouses, e.g. two owned by Risa SA (50,8 Agroindustrial Ltda (53	366 MT) and				
	18 warehouses, e.g. two owned by Risa SA (50,8	366 MT) and				
radius	18 warehouses, e.g. two owned by Risa SA (50,8 Agroindustrial Ltda (53	366 MT) and				
radius Supply chain details Beef Main traders in municipality Slaughterhouses sourcing from municipality	18 warehouses, e.g. two owned by Risa SA (50,8 Agroindustrial Ltda (53	366 MT) and				
radius Supply chain details Beef Main traders in municipality Slaughterhouses sourcing	18 warehouses, e.g. two owned by Risa SA (50,8 Agroindustrial Ltda (53 - No data	366 MT) and				

8. Fazenda Chapada do Gulim II, III and IV

(Baixa Grande do Ribeiro, Piauí)



Fazenda Chapada do Gulim II, III and IV is registered under the company Terras Imóveis e Empreendimentos, a real estate company that is owned by alleged land grabber João Batista Fernandes, a.k.a. JB(1, 2). He is also linked to two other cases in this Rapid Response report: Fazenda Serra Branca (case two) and Fazenda Condomínio Laranjeira Lotes 01-02-03-07-09-10-11-12-14-15 (case nine). JB's name also appears in land grabbing cases in Bom Jesus, Ribeiro Gonçalves and Gilbués (3).

JB also owns JB Carbon, a company that is linked to illegal deforestation in the Serra Vermelha Park, a 300,000 ha forest park in south Piauí. JC Carbon produces charcoal from native vegetation, and the company ran an authorized deforestation project called "Energia Verde" that supplied many companies, including Bunge's processing unit in Uruçui (Piauí) (4). According to Rede Ambiental do Piauí, a network of environmental organizations, the Energia Verde area was located outside of the perimeter in which the Serra Vermelha conservation unit was deemed to be expanded, and therefore the company illegally deforested native Cerrado vegetation (5). The company denied being involved with illegal deforestation in a public hearing of the Brazilian Congress (6), and the investigative process is still ongoing in state courts. Besides environmental offenses, JB Carbon settled an agreement in 2007 with the Federal Labor Prosecutor's Office to stop using slave and child labor in its deforestation activities. The company agreed to pay a BRL 50,000 fine to avoid a lawsuit (4).

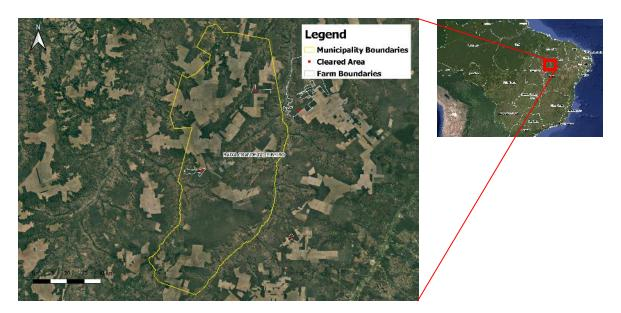
- (1) http://servicos.receita.fazenda.gov.br
- $(2) \ \ http://www.portalgilbues.com.br/2017/03/advogados-revelam-que-ha-gente-poderosa.html$
- (3) http://www.folhadomeio.com.br/fma_nova/noticia.php?id=3244
- (4) https://rollingstone.uol.com.br/edicao/19/a-devastacao-do-piaui/
- (5) https://www.gp1.com.br/noticias/rede-ambiental-do-piaui-denuncia-escandalo-para-manter-projeto-na-serra-vermelha-
- (6) https://www2.camara.leg.br/atividade-legislativa/comissoes/comissoes-permanentes/cmads/audiencias-publicas/audiencia-publica-2015/09-09-2015-criacao-de-unidade-de-conservacao-na-serra-vermelha-no-estado-dopiaui/videos/joao-batista-fernandes-presidente-da-jb-carbon-s-a

9. Fazenda Condomínio Laranjeira Lotes 01-02- Cerrado 03-07-09-10-11-12-14-15

(Baixa Grande do Ribeiro, Piauí)



Property Location



Y ellow border – boundary of Baix a Grande do Ribeiro (Piauí) / White border – boundary of Fazenda Condomínio Laranjeira Lotes 01-02-03-07-09-10-11-12-14-15 / Red dot - location of cleared area

Alert Imagery (before and after clearance)

11 Nov 2019



Source: European Union, contains modified Copernicus Sentinel data 2019, processed with EO Browser

04 Feb 2020



Source: European Union, contains modified Copernicus Sentinel data 2019, processed with EO Browser

9. Fazenda Condomínio Laranjeira Lotes 01-02-03-07-09-10-11-12-14-15 Cerrado



(Baixa Grande do Ribeiro, Piauí)

Gener	val Information				
	ty; Registry	Fazenda Condomínio Laranjeira Lotes 01-02- 03-07-08-09-10-11-12-14-15			9501304535956
Size (ha	a); Coordinates	2,862 -45.32104, -8.58			.32104, -8.58073
Land	Clearance				
Period	ofclearing	11 Nov 2019 to 04 Feb 202	0		
Size (ha	a); Coordinates	392		-45	5.27790,-8.57617
Inside l	Forest Code protected areas	No	-	-	
Type of	fvegetation	Wooded Savanna			
Legal	Status Status				
Embarg	goes	No	-		
Enviro	nmental fines	No	-		-
Natura	l Reserves	No	-		
Indiger	nous Lands	No -			
Priority	y for biodiversity	No			
conser	servation				
Owner	rship				
Compa	ny group	Cooperativa Agroindustrial do Cerrado Piauiense (Coopercerrado)			
Other li	inked properties	Not identified			
Supply	y Chain				
Main co	ommodity	Unknown			
Confirm	ned supply chain relation	No			
Soy	Main traders in municipality	Bunge (22%), CHS (18%), ((4%), ALZ Commodities (3 others (19%)			
	Warehouses within 50 km radius	11 warehouses, e.g. one owned by Bunge (29,898 MT), two owned by IPE Agroindustrial (53,643 MT) and two owned by Ernest Milla e Outros (39,570 MT)			
S	Supply chain details	-			
Beef I	Main traders in municipality	No data			
	Slaughterhouses sourcing From municipality	No data			
	Supply chain details -				
S	Supply chain details supply chain details	-			

9. Fazenda Condomínio Laranjeira Lotes 01-02- Cerrado 03-07-09-10-11-12-14-15

biome

(Baixa Grande do Ribeiro, Piauí)

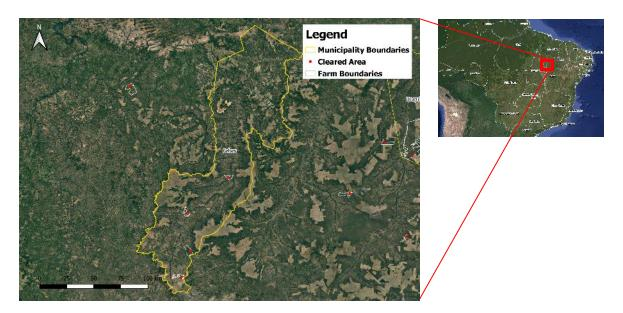
The owner of Fazenda Condomínio Laranjeira, Rogério Rizzardi, is originally from Cascavel, Paraná. He is the coordinator of the Show Rural Coopavel (Cooperativa Agroindustrial de Cascavel), the largest agribusiness event in the region, with around 300,000 attendees (1, 2). Rizzardi is also the director of the Cooperativa Agroindustrial do Cerrado Piauiense (Coopercerrado), whose main activity is wholesale of agricultural raw materials and live animals (3). In 2010, he facilitated a meeting between Grupo Globoaves and the governor of Piauí to discuss plans for installing a poultry slaughterhouse in Baixa Grande do Ribeiro, but so far, the plant has not been built (4, 5). Owned by Roberto Kaefer, Globoaves went bankrupt in 2016, with debts escalating up to BRL 500 million (6).

Rogério Rizzardi is involved in a long and still ongoing tense land dispute in the area of Condomínio Laranjeira with the companies Terra Imóveis and Agroimóveis, both owned by alleged land grabber João Batista Fernandes (a.k.a. JB) (7,8). The same land dispute also involves Insolo Agroindustrial, a company linked to farmland investments of Harvard University (9,10) and with trading links to Bunge and Cargill (11,12).

- (1) https://showrural.com.br/destagues/show-rural-coopavel-tema-de-2020-e-incentivo-para-agricultor-se-reinventar/
- (2) https://opresenterural.com.br/show-rural-recebe-298-910-pessoas-e-movimenta-r-25-bilhoes-em-negocios
- (3) https://www.cnpi.world/empresa/cooperativa-agroindustrial-do-cerrado-piauiense/07413796000153
- (4) https://www.aviculturaindustrial.com.br/imprensa/globoavesvai-investir-em-avicultura-no-piaui/20100308-105400-
- (5) http://www.piaui2008.pi.gov.br/materia.php?id=38358
- (6) https://www.cantuemfoco.com.br/2018/02/globoaves-plano-de-recuperacao-judicial.html
- (7) http://www.tjpi.jus.br/themisconsulta/processo
- (8) https://www.youtube.com/watch?v=OVlx8FSxC4s
- (9) https://www.grain.org/en/article/6008-o-fiasco-agricola-bilionario-da-universidade-de-harvard#sdfootnote30sym
- (10) https://www.social.org.br/files/pdf/PT_FINAL_PDF_Harvard.pdf
- (11) https://www.aviculturaindustrial.com.br/imprensa/soja-no-mapito/20110411-085143-e131
- (12) https://odr.chalmers.se/bitstream/20.500.12380/300087/1/F2019_106.pdf



Property Location



Y ellow border – boundary of Balsas (Maranhão) / White border – boundary of Fazenda do Morro / Red dot – location of cleared area

Alert Imagery (before and after clearance)

14 Dec 2019



 $Source: European\,Union, contains\,modified\,Copernicus\,Sentinel\,\,data\,\,2019,\,processed\,with\,\,EO\,\,Browser$



Source: European Union, contains modified Copernicus Sentinel data 2019, processed with EO Browser

10. Fazenda do Morro (Balsas, Maranhão)



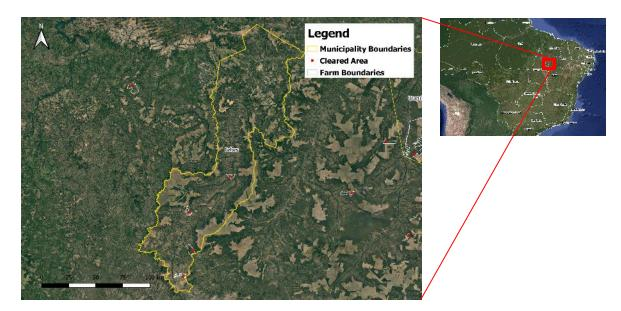
Size (ha); Coordinates 1,887 -46.29471, -8.2 Land Clearance Period of clearing 14 Dec 2019 to 18 Mar 2020 Size (ha); Coordinates 266 -46.29842, -8.43739 Inside Forest Code protected areas Yes 4 hainside declared Legal Reserve Type of vegetation Wooded Savanna Legal Status Embargoes No - Environmental fines No - Natural Reserves No - Indigenous Lands No - Priority for biodiversity conservation Ownership Company group Casa dos Cereais One other property in Balsas: Fazenda Taboca / Taboca One other properties to talling 2,190 ha link the owner of Casa dos Cereais					
Land Clearance Period of clearing 14 Dec 2019 to 18 Mar 2020 Size (ha); Coordinates 266 -46.29842, -8.43739 Inside Forest Code protected areas Yes 4 ha inside declared Legal Reserve Type of vegetation Wooded Savanna Legal Status Embargoes No - Environmental fines No - Natural Reserves No - Indigenous Lands No - Priority for biodiversity conservation Ownership Company group Casa dos Cereais One other property in Balsas: Fazenda Taboca / Taboca Company group Balsas: Fazenda Taboca / Taboca Company group Casa dos Cereais Other linked properties B (1,870 ha). Another 14 properties totalling 2,190 ha link the owner of Casa dos Cereais	43526				
Period of clearing 14 Dec 2019 to 18 Mar 2020 Size (ha); Coordinates 266 -46.29842,-8.43739 Inside Forest Code protected areas Yes 4 ha inside declared Legal Reserve Type of vegetation Wooded Savanna Legal Status Embargoes No - Environmental fines No - Natural Reserves No - Indigenous Lands No - Priority for biodiversity conservation Ownership Company group Casa dos Cereais One other property in Balsas: Fazenda Taboca / Taboca Company group Balsas: Fazenda Taboca / Taboca Company group Casa dos Cereais One other 14 properties to talling 2,190 ha link the owner of Casa dos Cereais					
Size (ha); Coordinates 266 -46.29842, -8.43739 Inside Forest Code protected areas Yes 4 ha inside declared Legal Reserve Type of vegetation Wooded Savanna Legal Status Embargoes No Environmental fines No No Indigenous Lands Priority for biodiversity conservation Ownership Company group Casa dos Cereais One other property in Balsas: Fazenda Taboca / Taboca Company group Other linked properties B (1,870 ha). Another 14 properties totalling 2,190 ha link the owner of Casa dos Cereais					
Inside Forest Code protected areas Yes 4 ha inside declared Legal Reserve Type of vegetation Wooded Savanna Legal Status Embargoes No - Environmental fines No - Natural Reserves No - Indigenous Lands No - Priority for biodiversity conservation Ownership Company group Casa dos Cereais One other property in Balsas: Fazenda Taboca / Taboca Company and the owner of Casa dos Cereais					
Type of vegetation Legal Status Embargoes No Environmental fines No Indigenous Lands Priority for biodiversity conservation Ownership Company group Casa dos Cereais One other property in Balsas: Fazenda Taboca / Taboca C B (1,870 ha). Another 14 properties totalling 2,190 ha link the owner of Casa dos Cereais					
Legal Status Embargoes No - Environmental fines No - Natural Reserves No - Indigenous Lands No - Priority for biodiversity conservation Ownership Company group Casa dos Cereais One other property in Balsas: Fazenda Taboca / Taboca Company and the owner of Casa dos Cereais					
Embargoes No - Environmental fines No - Natural Reserves No - Indigenous Lands No - Priority for biodiversity conservation Ownership Company group Casa dos Cereais One other property in Balsas: Fazenda Taboca / Taboca C B (1,870 ha). Another 14 properties totalling 2,190 ha link the owner of Casa dos Cereais					
Environmental fines No					
Natural Reserves Indigenous Lands No Priority for biodiversity conservation Ownership Company group Casa dos Cereais One other property in Balsas: Fazenda Taboca / Taboca C B (1,870 ha). Another 14 properties totalling 2,190 ha link the owner of Casa dos Cereais					
Indigenous Lands Priority for biodiversity conservation Ownership Company group Casa dos Cereais One other property in Balsas: Fazenda Taboca / Taboca C B (1,870 ha). Another 14 properties totalling 2,190 ha link the owner of Casa dos Cereais					
Indigenous Lands Priority for biodiversity conservation Company group Casa dos Cereais One other property in Balsas: Fazenda Taboca / Taboca C B (1,870 ha). Another 14 properties totalling 2,190 ha link the owner of Casa dos Cereais					
Priority for biodiversity conservation Ownership Company group Casa dos Cereais One other property in Balsas: Fazenda Taboca / Taboca C B (1,870 ha). Another 14 properties totalling 2,190 ha link the owner of Casa dos Cereais					
Conservation Ownership Company group Casa dos Cereais One other property in Balsas: Fazenda Taboca / Taboca C B (1,870 ha). Another 14 properties totalling 2,190 ha link the owner of Casa dos Cereais					
Company group Casa dos Cereais One other property in Balsas: Fazenda Taboca / Taboca C B (1,870 ha). Another 14 properties totalling 2,190 ha link the owner of Casa dos Cereais	Extremely high				
One other property in Balsas: Fazenda Taboca / Taboca C Other linked properties B (1,870 ha). Another 14 properties totalling 2,190 ha link the owner of Casa dos Cereais					
One other property in Balsas: Fazenda Taboca / Taboca C Other linked properties B (1,870 ha). Another 14 properties totalling 2,190 ha link the owner of Casa dos Cereais	Casa dos Cereais				
Supply Chain	One other property in Balsas: Fazenda Taboca / Taboca Gleba B (1,870 ha). Another 14 properties totalling 2,190 ha linked to				
Main commodity Other					
Confirmed supply chain relation No					
Soy Main traders in municipality ALZ Commodities (21%), CHS (19%), Glencore (15%), Agr (13%), Cargill (13%), Bunge (5%), ADM (4%) and others (
Warehouses within 50 km radius 25 warehouses, e.g.: one warehouse owned by Bunge Alimentos (12,823 MT), five warehouses owned by SLC Agrícola - Faz Parnaiba S/A (64,812 MT), and two warehouse owned by ABC-Industriae Comercio (95,791 MT)	25 warehouses, e.g.: one warehouse owned by Bunge Alimentos (12,823 MT), five warehouses owned by SLC Agrícola - Faz Parnaiba S/A (64,812 MT), and two warehouses				
Supply chain details -					
Beef Main traders in municipality No data					
Slaughterhouses sourcing 12 different regional beef processors sourced cattle from 1	Balsas				
from municipality in 2018					
Supply chain details -					
Other supply chain details -					

The company Casa dos Cereais is involved in soy production (1) and manufacturing of crude vegetable oils, except corn oil (2). In 2014, the company donated BRL 6,000 to the political campaign of Antonio Reis da Silva for state deputy, who was not elected (3). One linked farm, Fazenda Taboca, received two environmental fines for operating grain plantations without the proper license (4,5).

- (1) https://www.econodata.com.br/lista-empresas/MARANHAO/BALSAS/C/08650555000190-CASA-DOS-CEREAIS-LTDA
- (2) https://cadastroempresa.com.br/cnpj/o8650555000190/casa-dos-cereais-ltda
- (3) http://meucongressonacional.com/eleicoes2014/candidato/2014100000000043
- (4) https://www.escavador.com/diarios/431648/DOEMA/terceiros/2016-04-08?page=27
- (5) https://www.jusbrasil.com.br/diarios/118178782/doema-terceiros-26-01-2016-pg-18



Property Location



Y ellow border – boundary of Balsas (Maranhão) / White border – boundary of Fazenda Lima / Red dot – location of cleared area

Alert Imagery (before and after clearance)

24 Nov 2019



 $Source: European\,Union, contains\,modified\,Copernicus\,Sentinel\,\,data\,\,2019,\,processed\,with\,\,EO\,\,Browser\,\,Argential Copernicus\,Sentinel\,\,data\,\,2019,\,processed\,With\,\,EO\,\,Browser\,\,Argential Copernicus\,Sentinel\,\,data\,\,2019,\,processed\,With\,\,EO\,\,Browser\,\,Argential Copernicus\,Sentinel\,\,data\,\,2019,\,processed\,With\,\,EO\,\,Browser\,\,Argential Copernicus\,Sentinel\,\,data\,\,2019,\,processed\,With\,\,EO\,\,Browser\,\,Argential Copernicus\,Sentinel\,\,data\,\,2019,\,processed\,With\,\,EO\,\,Browser\,\,Argential Copernicus\,Sentinel\,\,data\,\,2019,\,processed\,With\,\,EO\,\,Browser\,\,Argential Copernicus\,Sentinel\,\,data\,\,2019,\,processed\,With\,\,EO\,\,Browser\,\,Argential Copernicus\,Sentinel\,\,data\,\,2019,\,processed\,With\,\,EO\,\,Browser\,\,Argential Copernicus\,Sentinel\,\,data\,\,2019,\,processed\,With\,\,EO\,\,Browser\,\,Argential Copernicus\,Sentinel\,\,data\,\,2019,\,processed\,With\,\,EO\,\,Argential Copernicus\,Sential Coperni$



Source: European Union, contains modified Copernicus Sentinel data 2019, processed with EO Browser

11. Fazenda Lima (Balsas, Maranhão)



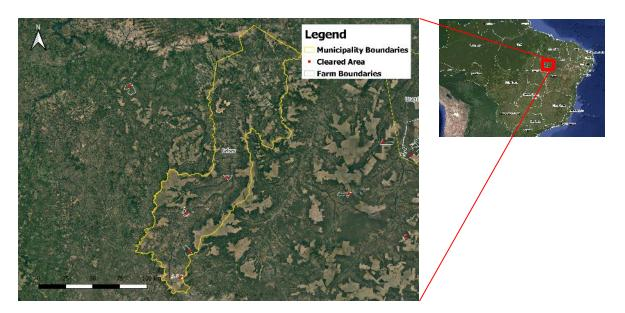
General Information					
Property; Registry	Fazenda Lima	9500849642125			
Size (ha); Coordinates	2,423 -46.71333,				
Land Clearance					
Period of clearing	24 Nov 2019to 02 Feb 2020				
Size (ha); Coordinates	-46.69111,-9.2756				
Inside Forest Code protected areas	No				
Type of vegetation	Savanna Park				
Legal Status					
Embargoes	No -				
Environmental fines	No -	-			
Natural Reserves	No -				
Indigenous Lands	No -				
Priority for biodiversity	Extremely high				
conservation	Extremely high				
Ownership					
Company group	Agropecuária Wimmi				
Other linked properties	14 properties, totalling around 3,209 ha Fazenda Araújo, Fazenda Gomes, Fazen Fazenda São José, Fazenda de Paula, Fa Fazenda Miki I, II, e III / Parte 1	da Rabelo, Fazenda Silva,			
Supply Chain					
Main commodity	Soy				
Confirmed supply chain relation	No				
Soy Main traders in municipality	ALZ Commodities (21%), CHS (19%), Gl Cargill (13%), Bunge (5%), ADM (4%) ar				
Warehouses within 50 km radius	Three warehouses, e.g.: two warehouses owned by Agrinvest Brasil (13,551MT)				
Supply chain details	-				
Beef Main traders in municipality	No data				
Slaughterhouses sourcing from municipality	12 different regional beef processors sou 2018	ırced cattle from Balsas in			
Supply chain details	-				
Other supply chain details	-				

Agropecuária Wimmi is a soy production company (1). In September 2017, after an investigation into the activities of Wimmi Agropecuária, the City Council of Balsas approved a request to suspend all environmental licenses linked to the company's operations in the area that surrounds the main tributaries of the Balsas River (2).

⁽²⁾ http://www.gilsondabacaba.com.br/2017/09/camara-municipal-de-balsas-aprova.html

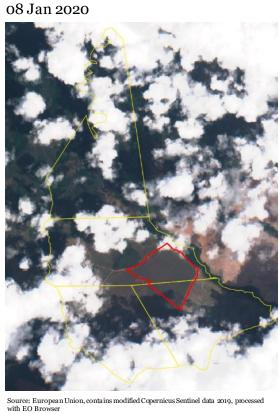


Property Location

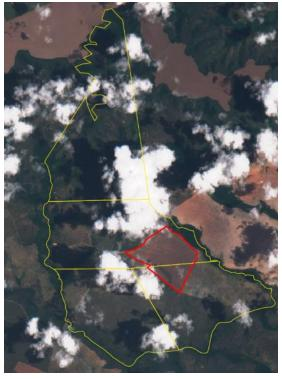


Y ellow border – boundary of Balsas (Maranhão) / White border – boundary of Fazenda São José / Red dot - location of cleared area

Alert Imagery (before and after clearance)



22 Feb 2020



Source: European Union, contains modified Copernicus Sentinel data 2019, processed with EO Browser

12. Fazenda São José (Balsas, Maranhão)



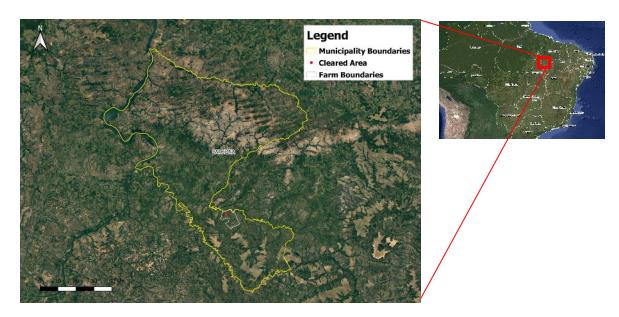
General Information						
Property; Registry	Fazenda São José		9501060426173			
Size (ha); Coordinates	2,320	-46.65450, -8.73815				
Land Clearance						
Period of clearing	08 Jan to 22 Feb 2020					
Size (ha); Coordinates	143	4287, -8.740117				
Inside Forest Code protected areas	incida dacla		clared Legal			
Type of vegetation	Wooded Savanna					
Legal Status						
Embargoes	No	-				
Environmental fines	No	-	-			
Natural Reserves	No	-				
Indigenous Lands	No	-				
Priority for biodiversity	Extremely high					
conservation	Extremely high					
Ownership						
Company group	Agropecuária Jalapão					
Other linked properties	Three other properties totalling 1,691 ha. All in Balsas: Fazenda São Paulo (476 ha), Fazenda São Francisco (737 ha), and Fazend Santo Antônio (478 ha)					
Supply Chain						
Main commodity	Beef and Soy					
Confirmed supply chain relation	No					
Soy Main traders in municipality	ALZ Commodities (21%), CHS (19%), Glencore (15%), Agrex (13%), Cargill (13%), Bunge (5%), ADM (4%) and others (10%)					
	22 warehouses, e.g.: three warehouses owned by Multigrain (1,022,443 MT), four warehouses owned by SLCAgrícola (84,244 MT) and one warehouse owned by ABC-Industria e Comercio (46,939 MT)					
Supply chain details	-					
Beef Main traders in municipality	No data					
from municipality	12 different regional beef pr 2018	ocessors sou	ırced cattl	e from Balsas in		
Supply chain details	-					
Other supply chain details	-					

Agropecuária Jalapão is registered in Palmas (TO) and is active in the soy and cattle sectors (1,2). The company had an environmental license for clearing in a bordering farm, valid for 2019(3).


- (1) http://servicos.receita.fazenda.gov.br/Servicos/cnpjreva/Cnpjreva_Comprovante.asp
- (2) https://cnpjs.rocks/cnpj/07347718000106/agropecuaria-jalapao-ltda.html
- (3) https://www.jusbrasil.com.br/diarios/255084852/doema-terceiros-06-08-2019-pg-15



Property Location



Y ellow border – boundary of Carolina (Maranhão) / White border – boundary of Fazenda Paraíso / Red dot – location of cleared area



13. Fazenda Paraíso (Carolina, Maranhão)



General Information						
					617032005541	
Property; Registry	Fazenda Paraí	Fazenda Paraíso			01/032005541	
Size (ha); Coordinates	6,188	6,188			.11135, -7.69625	
Land Clearance						
Period of clearing	14 Dec 2019 to	14 Dec 2019 to 22 Feb 2020				
Size (ha); Coordinates	68	68 -47.12482, -7.66994				
Inside Forest Code protected are	as Yes	Yes 68 ha inside declared Legal F		Legal Reserve		
Type of vegetation	Forested Sava	nna				
Legal Status						
Embargoes	No		-			
Environmental fines	No		-		-	
Natural Reserves	No		-			
Indigenous Lands	No		-			
Priority for biodiversity conserva	ntion No					
Ownership						
Company group		Y tacayuna Agro Pecuária / Grupo Lund A total of 11 properties totaling at least 5,193 ha. In				
Other linked properties	Prato Fino (ha LB Empreend Araguatins: Fa Vicente 1 (ha u unknown). In Fazenda Aracy	Carolina: Fazenda Mumbuca Part 1 (419 ha), Fazenda Prato Fino (ha unknown), Fazenda Recanto (ha unknown LB Empreendimentos (owned by his son, ha unknown). In Araguatins: Fazenda Santa Helena I (138 ha), Faz São Vicente 1 (ha unknown), Fazenda Santa Luzia (ha unknown). In Arraias: Fazenda São José (1,283 ha), Fazenda Aracy (837 ha), Fazenda Antônio (owned by his son, 1,194 ha), Fazenda Barreiro (1,322 ha)				
Supply Chain						
Main commodity	Beef and Soy					
Confirmed supply chain relation	No					
Soy Main traders in municipal	ity Bunge (58%) a	Bunge (58%) and Cargill (42%)				
Warehouses within 50 km radius Supply chain details	Three wareho	Three warehouses, all owned by individuals (total capacity 21,975 MT)				
- C						
Beef Main traders in municipal	• • • • • • • • • • • • • • • • • • • •	Minerva (90%) and Masterboi (10%)				
Slaughterhouses sourcing from municipality		Nine different regional beef processors sourced cattle from Carolina in 2018				
Supply chain details	At least six lin	At least six linked farms supplied numerous other farms and regional slaughterhouses				
Other supply chain details	-					

13. Fazenda Paraíso (Carolina, Maranhão)



Fazenda Paraíso is owned by São Paulo businessman Lund Antônio Borges, an alleged land grabber characterized as a "despotic landowner" and "a wealthy colonel affiliated with the PMDB," who has possessions of at least BRL 12.4 million and approximately 33,000 hectares of land in the Bico do Papagaio region in north Tocantins.

In 2005, Lund Antônio Borges was on the Dirty List of slave labor (1). His farm, Fazenda Santa Ilário in Araguatins (Tocantins), has been associated with violence against landless people multiple times (2). In August 2017, one landless worker was killed, but no one was prosecuted (3). He and his son, Toninho Lund, own several cattle farms in Maranhão and Tocantins, with the linked cattle breeding company Ytacayuna Agro Pecuária (4). This company's registration was cancelled in 2012 by the CVM, the Brazilian federal agency responsible for stock market regulation (5) and was reportedly indebted over BRL 90 million with the federal bank Banco do Nordeste (6). Toninho Lund is a political figure and was re-elected as mayor of Carolina (Maranhão) in 2016 (7), and he owns companies LB Empreendimentos in Carolina, a holding of non-financial institutions (8), and LB Leilões e Transportes, involved in animal transport (9).

Lund Antônio Borges has been associated with soy cultivation in the past (10).

- (1) https://www.novacultura.info/single-post/2015/05/02/Lavrador-%C3%A9-baleado-no-Bico-do-Papagaio
- (2) https://www.brasil247.com/geral/sem-terra-leva-tiro-em-ocupacao-de-fazenda
- (3) https://blogdosakamoto.blogosfera.uol.com.br/2009/04/06/58-criancas-sao-despejadas-pela-policia-militar-no-tocantins/
- (4) https://cnpjs.rocks/cnpj/06756464000109/ytacayuna-agro-pecuaria-s-a.html
- (5) https://cvmweb.cvm.gov.br/SWB/Sistemas/SCW/CPublica/CiaAb/ResultBuscaParticCiaAb.aspx?CNP.JNome=ytacayuna&TipoConsult=C
- (6) https://www.bnb.gov.br/documents/22492/25306/Composicao e diversificacao da carteira.PDF/f887cf57-9970-4905-b71d-9431be27d58a
- (7) http://www.riachao.ma.gov.br/vereador-type/toninho-lund/
- (8) https://cnpjs.rocks/cnpj/21614097000100/lb-empreendimentos-ltda-me.html
- (9) http://cnpj.info/LB-LEILOES-E-TRANSPORTES-LTDA-ME
- (10) http://gesto.to.gov.br/site_media/upload/gestao/documentos/RELATORIO_VISITA_E_PROPOSTA_DE_UC_S ERRA_DA_CANGALHA_2011.pdf



Deforestation and land clearance - Any land use change already classified as loss of native vegetation by deforestation alert systems

Agrarian conflicts - Include conflicts on land tenure, for natural resources (water, forests), slave labor, other crimes, and human right issues

Embargoed areas - Areas where any kind of activity is suspended or not authorized by the Federal Environmental Agency (IBAMA) due to environmental degradation or irregularity

Environmental fines - List of environmental infractions that resulted in fines addressed to the owner of the property where the crimes were found

Forest Code protected areas - Areas defined by the Brazilian Forest Code that have mandatory conservation status in private properties. *Legal Reserves* [80% (Amazonia biome), 35% (Cerrado biome inside Legal Amazon), 20% other areas] and *Permanent Preservation Areas* (APP) linked to water and soil conservation (close to river bases, wetlands, slopes, and high hills). The Legal Reserve and APP areas considered in this report are those self-declared within the Environmental Register System "Cadastro Ambiental Rural – CAR". In some cases, the CAR was also used to find information on ownership because even if it is a self-declared document, sometimes, it provides the most recent information on the probable ownership of a property.

Illegal deforestation - Any deforestation event happening without an authorization of the state or federal environmental agency or those that are inside a Legal Reserve or a Permanent Preservation Area (APP)

Natural Reserves - Officially recognized Natural Reserves areas according to the National System of Natural Reserves (SNUC – Sistema Nacional de Unidades de Conservação). The SNUC determines who administrates the area - federal, state or local government, or private owner -, and how the natural resources may be used by whom in each of the natural reserves' categories.

Indigenous lands - Lands under FUNAI (Nacional Foundation for Indigenous People) administration defined as a heritage right of local Indigenous populations where any activity not linked to these groups are not allowed.

Priority for Biodiversity conservation - Brazilian Ministry of Environment (MMA) study listing the Biodiversity hotspots in Brazil and the priority of actions for biodiversity conservation in these areas.

* * * *

The Rapid Response program has received support, in part, from the International Climate and Forest Initiative (NICFI) scheme managed by the Norwegian Agency for Development Cooperation (Norad). This report does not necessarily reflect the standpoints of Norad.

The work of Mighty Earth is supported by Waxman Strategies. Waxman Strategies' work on forest conservation is funded in part by Aidenvironment. Waxman is required under 22 U.S.C. § 614 to disclose that this material is distributed on behalf of the aforementioned organization, working under grant from the Norwegian Agency for Development Cooperation. Additional information is on file with the Department of Justice, Washington, D.C.