



**Report 12** May 2020

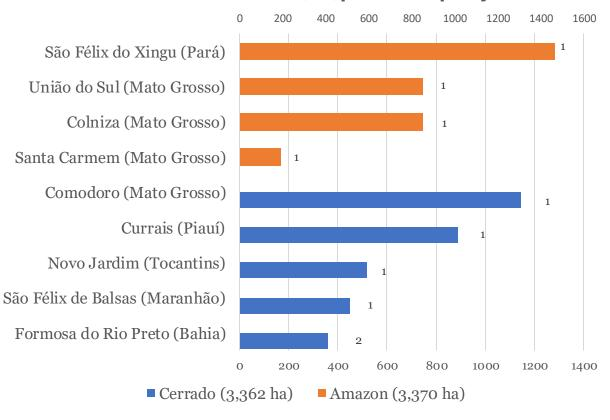
Prepared with

aidenvironment Waxman

### **Executive Summary**

This Rapid Response report highlights 10 cases of deforestation within 4 municipalities in Amazon biome and 5 municipalities in Cerrado biome. Four of the selected cases are in the Amazon biome and six are in the Cerrado biome.

The 10 cases of land clearing presented in this report were based on alerts data from DETER (System for Monitoring Deforestation on Real Time) and PRODES (Program for Deforestation Calculation) observed between February 26, 2020 and March 23, 2020. Land clearing alerts considered in this report were visually confirmed.



### Cases and clearance (ha) per municipality

### **Table of Contents**

### **Amazon biome**

1.	Fazenda Tiborna (São Félix do Xingu, Pará)	4
2.	<b>Fazenda Floresta Ramada I, II, III, IV and V - Fazenda</b> <b>Califórnia</b> (União do Sul, Mato Grosso)	6
3.	<b>Fazenda Araguaia - Gleba Escol Norte</b> (Colniza, Mato Grosso)	9
4.	<b>Fazenda Sumatra - Mat 1424, I, II and III</b> (Santa Carmem, Mato Grosso)	14
	Cerrado biome	
5.	Fazenda Oeste (Comodoro, Mato Grosso)	17
6.	Fazenda Nossa Senhora Aparecida (Currais, Piauí)	14
7.	Fazenda Morro Branco (Novo Jardim, Tocantins)	20
8.	Fazenda Rã (São Félix das Balsas, Maranhão)	22
9.	Fazenda Triunfo (Formosa do Rio Preto, Bahia)	24
10.	Fazenda Santo Cristo II (Formosa do Rio Preto, Bahia)	27

### **1. Fazenda Tiborna** (São Félix do Xingu, Pará)

### **Property Location**



Legend

Municipality Boundaries

Y ellow border – boundary of São Félix do Xingu (Pará)/ White border – boundary of Fazenda Tiborna / Red dot – location of cleared area

### Alert Imagery (before and after clearance)

8<sup>th</sup> November 2019

Source: European Union, contains modified Copernicus Sentinel data 2019, processed with EO Browser

26th April 2020





MapBiomas with PlanetScope images



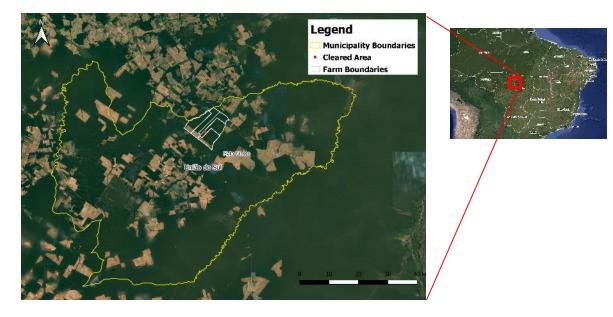
### **1. Fazenda Tiborna** (São Félix do Xingu, Pará)

Amazon
biome

Gene	ral Information					
Proper	rty; Registry	Fazenda Tiborna	l			9500172551730
	a); Coordinates	4,350			-6	.53586,-53.26444
-	Clearance	1/00				000 700 111
	ofclearing	08 Nov 2019to 2	26 A p	r 2020		
	a); Coordinates	1,469	-		-6	5.52155, -53.28691
	Forest Code protected areas			764 ha inside deo	clared Lega	l Reserve and APP
Ty pe o	fvegetation	Ombrophilous O	pen F			
Legal	Status					
Embar	goes	Y es (otherlinks) do Xingu - MT) for deforestation without prop authorization in 2012				
Enviro	onmental fines	No	-			-
Natura	al Reserves	Yes	Área	de Proteção Amb	iental Triur	nfo do Xingu
	nous Lands	No	-			
	y for biodiversity	No				
	vation					
	ership			· · · ·		
Compa	any group			registered in Xing		_ /11 11
Other :	linked properties	3 other properties, totaling at least 3,524 ha. In São Félix do Xingu (PA): Fazenda Morro Verde (3,433 ha). In Canaã dos Carajás and Água Azul do Norte (PA): Fazenda Planalto (91 ha). In São Félix do Xingu (MT): Fazenda Ouro Verde (ha unknown)				
Suppl	y Chain					
Main c	ommodity	Beef				
Confir	med supply chain relation	Yes				
Soy	Main traders in	_				
	municipality					
	Warehouses within 50 km radius	-				
	Supply chain details	-				
Beef	Main traders in municipality	Frigol (42%), Ma	rfrig	(35%), JBS (10%),	others (13	%)
	Slaughterhouses sourcing from municipality	25 different beef processors sourced from Sao Felix do Xingu in 201 e.g. 4 owned by JBS (Santana do Araguaia, Tucuma, Maraba, Redencao - PA), 1 owned by Marfrig (Tucuma - PA), 2 owned by Frigol SA (Sao Felix do Xingu, Agua Azul do Norte - PA)				
Other	Supply chain details	In 2019 and 2020, through Fazenda São André and Fazend both in Xinguara (PA), Fazenda Tiborna indirectly supplied different slaughterhouses, including 1 owned by Mercúrio, i Xinguara (PA). In the same period, Fazenda Tiborna was ar cattle supplier to at least 20 other farms through Fazenda S Caetano, in Xinguara (PA). In 2017, Fazenda Tiborna direct supplied cattle to a slaughterhouse owned by Mercúrio, in X (PA)				l Fazenda Jeitosa, supplied 5 ercúrio, in na was an indirect azenda São na directly

The owner of this property was linked to a previous case of deforestation in 2016 at Fazenda Morro Verde I, II and III, another cattle ranch bordering Fazenda Tiborna. The owner is also mentioned in an administrative process by Pará Institute of Lands (ITERPA) over a property of a similar size as Fazenda Tiborna (4,356 ha). In the process 2015/400359, ITERPA attested that the land purchase documents issued in name of Jaime Neves Ferreira in 1962 were false (1).

(1) www.ioepa.com.br/pages/2015/11/04/2015.11.04.DOE\_29.pdf



Y ellow border – boundary of União do Sul (Mato Grosso) / White border – boundary of Fazenda Floresta Ramada I, II, III, IV and V - Fazenda Califórnia / Red dot – location of cleared area

#### Alert Imagery (before and after clearance)

13th February 2020



Source: European Union, contains modified Copernicus Sentinel data 2019, processed with EO Browser

28th April 2020



Source: European Union, contains modified Copernicus Sentinel data 2019, processed with EO Browser



MapBiomas with PlanetScope images

Amazon

biome

# 2. Fazenda Floresta Ramada I, II, III, IV and V - Fazenda Califórnia (União do Sul, Mato Grosso)

Amazon biome

Gene	eral Information					
Prop	erty; Registry	Fazenda Floresta Ramada I, II, III, IV and V (Fazenda Califórnia) 9501902			9501902680898	
Size (	ha); Coordinates	11,320	11,320			
	lClearance		· · · · ·		-11.38411, -54.24468	
Perio	dofclearing	13 Feb to 28 Apr 2020				
Size (	ha); Coordinates	855			-11.40346, -54.25036	
Insid	e Forest Code protected areas	No		-		
Type	ofvegetation	Semidecidual Seasonal F	orest			
	lStatus					
		No	-			
	onmental fines	No	-	-	-	
Natu	ral Reserves	No	-			
Indig	enous Lands	No	-			
	ity for biodiversity	<b>D</b>				
	ervation	Extremely high				
	ership					
	bany group	Links to Grupo Scheffer/	Bom Futuro	, register	ed in Sapezal (MT)	
Other linked properties21 other properties, totaling 33,310 ha. In Rondonópolis (MT): Fazenda Imbú (2,640 ha); Fazenda Santa Rosa (470 ha); Fazen Imbaí (3,000 ha); Nova Esperança (330 ha); Fazenda Ouro Bra (2,590 ha); Fazenda Estrela Dalva (500 ha); Fazenda Nova Esper 			a (470 ha); Fazenda Fazenda Ouro Branco azenda Nova Esperança a); Fazenda Água Limpa nda Paraíso (4,230 ha). Kênia (3,000 ha). In Ida Salvador (929 ha); I); Fazenda Caravelas Fazenda Santa			
Soy	Main traders in municipality	Amaggi (7 0%), Multigrai	n (22%), Bur	nge (8%)		
	warenouses within 50 km	11 warehouses e.g. 1 own Scheffer (77,960 MT), 1 o MT)				
	Supply chain details	In 2016, the same owners applied for rural insurance for soy production for another property in Rondonópolis (MT). In 2018 and 2019, Fazenda Imbu, Fazenda Sol Nascente and Fazenda Planalto, under the same ownership, supplied soy to Cofco, ADM and Bunge. Also in 2018 and 2019, Fazenda Água Limpa, under the same ownership, supplied soy to Cargill				
Beef	Main traders in municipality	JBS (76%), Marfrig (22%	), others (2%	5)		
	Slaughterhouses sourcing	3 different beef processo	rs sourced ca	ttle fron	n União do Sul in 2019.	
		e.g.: 2 owned by JBS (Colider-MT and Diamantino-MT)				
		In 2019, the owner of this property directly sent cattle from an unknown farm in União do Sul (MT) to a slaughterhouse owned by Vale Grande, in Matupá (MT), and indirectly to a slaughterhouse owned by JBS, in Colider (MT), through two farms in Marcelândia (MT) that then directly supplied JBS				
Other		In 2020, Fazenda Flores sawmills	ta Ramada so	old timbe	erto 10 different	

Fazenda Floresta Ramada I, II, III IV, V and VI have valid authorizations for timber extraction. All of them except Fazenda Floresta Ramada III also received this year permits for deforestation. The deforestation was detected on Fazenda Floresta Ramada IV and V, which has a deforestation permit of 488 hectares granted in January 2020.

The family of the owners also owns 9,814 hectares in Western Bahia, where they produce coffee (1). In 2012, one of the owners, was fined for labor infractions on a coffee farm in Bahia. Infractions included using child labor and employing workers without formal contracts who were housed in poor conditions and exposed to pesticides use (2).

In 2019, the three owners were prosecuted by the Public Attorney of Mato Grosso (MPMT) for an environmental crime committed in Fazenda Floresta Ramada I, II and VI (3), and signed a Conduct Adjustment Term (TAC) n<sup>o</sup> 17/2019(4, 5). In 2016, one of the owners was prosecuted for "causing pollution in levels that resulted in damage to human health or provoked death of animals and destruction of flora." A conditional suspension of the process was negotiated, and the case archived in 2019 (6).

One of the owners also co-owns the property Fazenda Nova Kênia, in Novo Santo Antônio (MT), together with Eraí Maggi Scheffer (7). Eraí is known as the "King of Soy" and has links to the Grupo Scheffer/Bom Futuro and to his well-known cousin Blairo Borges Maggi (8). The listed company "Eraí Maggi Scheffer e Outros" is headquartered in Brazil and active in businesses operating farms with soybean production (9).

%20Primeira%20Entr%C3%A2ncia.pdf

<sup>(1)</sup> http://www.seagri.ba.gov.br/noticias/2009/12/03/caf%C3%A9-os-melhores-do-cerrado-baiano-revelados-na-abertura-do-ix-encontro-da

<sup>(2)</sup> www.mpf.mp.br/atuacao-tematica/ccr2/publicacoes/boletins/documentos/boletins-2013/boletim-46/votosna-integra/5001.pdf

<sup>(3)</sup> https://mpmt.mp.br/transparencia/includes/simpweb-det-view.php?action=consultar&protocolo=000694-097/2019

<sup>(4)</sup> https://www.jusbrasil.com.br/diarios/251496863/doemt-15-07-2019-pg-11

<sup>(5)</sup> https://www.jusbrasil.com.br/diarios/256839307/doemt-16-08-2019-pg-76

<sup>(6)</sup> https://www.sistemadje.tjmt.jus.br/publicacoes/10626-2019%20C5%20Comarcas%20-

<sup>(7)</sup> https://sigef.incra.gov.br/geo/parcela/detalhe/a9ee3b3b-670e-4a28-96cd-798765cba72f

<sup>(8)</sup> http://www.globo.com/GloboRural/0,6993, EEC1709662-2886,00.html

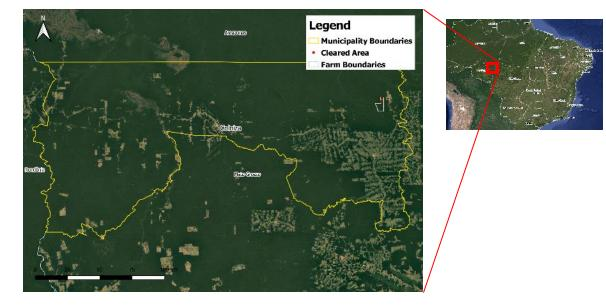
<sup>(9)</sup> https://www.bloomberg.com/profile/company/6179759Z:BZ

# 3. Fazenda Araguaia - Gleba Escol Norte

(Colniza, Mato Grosso)



### **Property Location**



Y ellow border – boundary of Colniza (Mato Grosso) / White border – boundary of Fazenda Araguaia - Gleba Escol Norte / Red dot – location of cleared area

#### Alert Imagery (before and after clearance)

4<sup>th</sup> December 2019



Source: European Union, contains modified Copernicus Sentinel data 2019, processed with EO Browser

7<sup>th</sup> April 2020



Source: European Union, contains modified Copernicus Sentinel data 2019, processed with EO Browser



MapBiomas with PlanetScope images

### **3. Fazenda Araguaia - Gleba Escol Norte** (Colniza, Mato Grosso)

Amazon biome

Gener	ralInformation					
Proper	rty; Registry	Fazenda Araguaia (Gleba Escol Norte) 9			9010911552173	
Size (h	a); Coordinates	4,49	0	-9.10	0799,-59.17021	
Land	Clearance					
Period	lofclearing	04 D	ec 2019 to 07 Apr 2020			
Size (h	a); Coordinates	852		-9.06	5324, -59.16150	
Inside	Forest Code protected areas	No	-	-		
Турео	ofvegetation	Omb	rophilous Open Forest			
Legal	Status					
Embar	goes	Yes	1 embargoed area in Fazenda 28 ha without proper author		orestation of	
Environmental fines Yes legal			1 environmental fine for defo legal authorization and 1 env for illegal fires in Fazenda Ar	restation withou ironmental fine aguaia in 2008	t BRL 171,000	
	al Reserves	Yes	Parque Estadual Igarapés do	Juruena		
Indigenous Lands No -						
	ty for biodiversity conservation	No				
Owne	ership					
	any group	Not identified				
	linked properties	Not identified				
	ly Chain					
	commodity	Beef and Timber				
	med supply chain relation	Yes				
Soy	Main traders in municipality	-				
	Warehouses within 50 km radius	-				
	Supply chain details	-				
Beef		JBS (	34%), Marfrig (32%), Minerv	a (16%), others (1	.8%)	
Slaughterhouses sourcing from municipality		14 different beef processors sourced cattle from Colniza in 2019, e.g.: 2 owned by JBS (Juara-MT and Juina - MT)				
	Supply chain details	The p	property has a registration for	cattle production	1	
Other supply chain details		Faze MGM Belgi	The property has also a registration for timber production. In 2019 Fazenda Araguaia sold timber to 3 different sawmills including AGM Agroflorestal, which exported timber to China, Italy, Belgium and France. One of the importers in France is a supplier of retailers owned by Saitn Gobain Group			

The property Fazenda Araguaia is mentioned in a CAR fraud case from April 2019: "for fraud in information posted in the CAR regarding 'Fazenda Araguaia', located in the municipality of Colniza" (1). The investigation was closed due to lack of criminal evidence (2). Nine years before, in 2010, part of Fazenda Araguaia was declared as legal reserve as part of a Conduct Adjustment Term (3).

Fazenda Araguaia has a valid permit for deforestation of 835 hectares, issued in July 2019, as well as authorization for selling timber from the deforested area.

- $(1) \ https://www.olharjuridico.com.br/noticias/exibir.asp?id=39939 \& noticia=promotores-instauram-inquerito-contra-17-investigados-por-fraudes-em-car-veja-lista-investigados-por-fraudes-em-car-veja-por-fraudes-em-car-veja-por-fraudes-em-car-veja-por-fraudes-em-car-veja-por-fraudes-em-car-veja-por-fraudes-em-car-veja-por-fraudes-em-car-veja-por-fraudes-em-car-veja-por-fraudes-em-car-veja-por-fraudes-em-car-veja-por-fraudes-em-car-veja-por-fraudes-em-car-veja-por-fraudes-em-car-veja-por-fraudes-em-car-veja-por-fraudes-em-car-veja-por-$
- (2) https://www.mpmt.mp.br/transparencia/includes/simpweb-det-
- view.php?action=consultar&protocolo=000481-097/2019

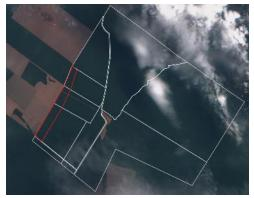
<sup>(3)</sup> https://www.jusbrasil.com.br/diarios/28226759/pg-46-diario-oficial-do-estado-do-mato-grosso-doemt-de-28-01-2011



Y ellow border – boundary of Santa Carmem (Mato Grosso) / White border – boundary of Fazenda Sumatra - Mat 1424, I, II and III / Red dot – location of cleared area

#### Alert Imagery (before and after clearance)

3<sup>rd</sup> November 2019



Source: European Union, contains modified Copernicus Sentinel data 2019, processed with EO Browser

6th April 2020



Source: European Union, contains modified Copernicus Sentinel data 2019, processed with EO Browser



MapBiomas with PlanetScope images

## 4. Fazenda Sumatra - Mat 1424, I, II and III

(Santa Carmem, Mato Grosso)

Gene	eralInformation						
Prope	erty; Registry	Fazenda Sumatra (Mat	1424, I, II a	nd III)	9011641797795		
Size (l	na); Coordinates	6,450			-11.75262,-54.63184		
Land	Clearance						
Perio	dofclearing	03 Nov 2019 to 06 Apr	2020				
Size (l	na); Coordinates	194			-11.75506, -54.66735		
Inside	e Forest Code protected areas	No -	No				
Туре	ofvegetation	Semidecidual Seasonal	Forest				
Lega	lStatus						
Emba	rgoes	No					
Envir	onmental fines	No -	-	-			
Natur	al Reserves	No -					
Indig	enous Lands	No -					
	ty for biodiversity conservatior	Extremely high					
	ership						
Comp	any group		Madeirato Madeira and Imatol Indústria de Madeiras Tomelin, both registered in Sinpo (MT)				
Other	linked properties	2 other properties, totaling at least 1,460 ha. In Itaúba (MT): Fazenda Macuco (1,460 ha). In Terra Nova do Norte (MT): Estância Rio das Pedras (unknown area)					
	ly Chain						
	commodity	Timber, Beef and Soy					
	med supply chain relation	Yes					
Soy	Main traders in municipality	Glencore (36%), Cofco					
	Warehouses within 50 km	26 warehouses e.g. 1 owned by Cargill (720,000 MT), 2 owned by					
	radius	Sipal (96,728 MT), 2 owned by Cofco (65,338 MT)					
	Supply chain details	The property is register					
Beef	Main traders in municipality	JBS (56%), Vale Grande					
	Slaughterhouses sourcing from municipality	3 different beef processors sourced cattle from Santa Carmem in 2019, e.g.: 1 owned by JBS (Diamantino - MT), 1 owned by Vale Grande (Matupa - MT)					
	Supply chain details	The property is also registered for cattle production. Since 2018 linked farm - Fazenda Macuco, in Itaúba (MT) - supplied cattle 29 farms and 1 slaughterhouse owned by Bombonato, in Sinop (MT), with 1 fine. The linked property, Estância Rio das Pedras Terra Nova do Norte (MT), also supplied cattle to Bombonato in 2019					
Other	supply chain details	The property is also registered for rice and corn production and logging operations. In 2019, Fazenda Sumatra sold timber to 7 different sawmills					

**Amazon** 

biome

Fazenda Sumatra (Mat. 1424 and III) have active permits for deforestation and timber trade. One of the owners was investigated for CAR frauds in Fazenda Sumatra (1), but the investigation was closed for lack of criminal evidence (2). The other owner of this property currently breeds cattle at Fazenda Macuco and Fazenda Sumatra (3).

Founded in 1985 in Sinop (MT), with properties in Santa Carmem (MT), the company Madeirato Madeiras was closed in 2007 as a result of "Operation Curupira" (4). Initiated in 2005, the operation dismantled a criminal organization of illegal loggers that extracted 1.9 million cubic meters of timber from the Amazon forest, and severely impacted the logging sector in that region (5).

The owners of Fazenda Sumatra are also involved in a land dispute in Sinop, MT (6). One of the owners is one of the 12 farmers involved in the judicial dispute over Gleba Atlântica, an area of 9,700 hectares. After being closed in 2016, the process was reopened in 2018 and involves reparation payments totalling BRL 90 million related to the construction of the reservoir of Hydropower Plant (UHE) Sinop (7,8).

<sup>(1)</sup> https://transparencia.mpmt.mp.br/includes/simpweb-det-view.php?action=consultar&protocolo=001021-097/2019

<sup>(2) &</sup>lt;u>https://transparencia.mpmt.mp.br/includes/simpweb-det-view.php?action=consultar&protocolo=001021-097/2019</u>

<sup>(3) &</sup>lt;u>https://www.paginarural.com.br/noticia/174597/anunciados-cdeoes-do-ranking-nelore-de-mato-grosso-na-</u>27 ordf-expota

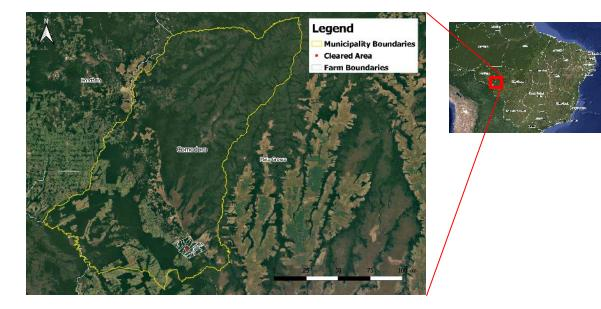
<sup>(4)</sup> https://www.escavador.com/processos/104314333/processo-1006776-1020198110015-do-diario-de-justica-do-estado-do-mato-grosso?ano=2019

<sup>(5)</sup> https://www.mma.gov.br/informma/item/2590-governo-desmantela-quadrilha-que-atuava-ha-14-anos-no-mato-grosso

<sup>(6)</sup> http://gcnoticias.com.br/geral/tribunal-reabre-processo-para-sequestro-de-12-fazendas-na-gleba-atlantica/62014240

<sup>(7)</sup> http://gcnoticias.com.br/geral/tribunal-reabre-processo-para-sequestro-de-12-fazendas-na-gleba-atlantica/62014240

<sup>(8)</sup> http://gcnoticias.com.br/geral/maisder90milh-iesemindeniza-c-iesdausinaest-eocongelados/69178096



Y ellow border – boundary of Comodoro (Mato Grosso) / White border – boundary of Fazenda Oeste / Red dot – location of cleared area

#### Alert Imagery (before and after clearance)

10<sup>th</sup> January 2020



Source: European Union, contains modified Copernicus Sentinel data 2019, processed with EO Browser

24<sup>th</sup> April 2020



Source: European Union, contains modified Copernicus Sentinel data 2019, processed with EO Browser



MapBiomas with PlanetScope images

### **5. Fazenda Oeste** (Comodoro, Mato Grosso)

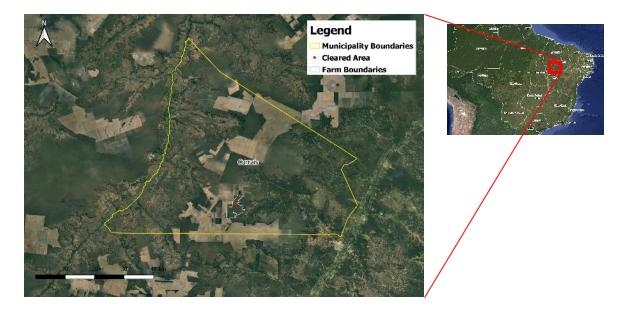
### Cerrado biome

<b>General Information</b>						
Property; Registry	Fazenda Oeste			9021280006980		
Size (ha); Coordinates	25,600			-13.86871, -59.66599		
Land Clearance				0 , , 0, 0,,		
Period of clearing	10 Jan to 24 Apr	2020				
Size (ha); Coordinates	1,146			-13.88674, -59.67711		
Inside Forest Code protect		-	_			
Typeofvegetation	Wooded Savanna	I				
LegalStatus		-				
Embargoes	Yes	1 embargo i environmer		he Mato Grosso		
Environmental fines	Yes	-	-	·		
Natural Reserves	No					
Indigenous Lands	Yes			nous Territories: e do Guaporé		
Priority for biodiversity conservation	Very high			_		
Ownership						
Company group	-	ada, Chapada Grãos, eiras Zamban, all reg		deireira Zamban, and Vacaria (RS)		
12 other properties, totaling at least 12,099 ha. In Comodoro (MT): Fazenda Mazan (125 ha); Fazenda Vacaria (940 ha); Fazenda Vacari III (2,800 ha); Fazenda Vacaria IV (2,840 ha); Fazenda Vacaria V (2,230 ha). In Campo Grande (MT): Fazenda Santana (unknown area) Fazenda Santana (unknown area). In Passo Fundo (RS): Fazenda Vacaria (R Serra Remanescente (797 ha). In Campestre da Serra and Vacaria (R Fazenda do Cedro (571 ha); Fazenda São Geraldo (811 ha). In Muitos Capões (RS): Fazenda Morro Grande (614 ha)				azenda Vacaria V Itana (unknown area); Fundo (RS): Fazenda 5 (RS): Invernada da Serra and Vacaria (RS):		
Supply Chain						
Main commodity	Timber, Beefand	Soy				
Confirmed supply chain re	lation Yes					
Soy Main traders in mun	icipalityCargill (37%), AD			<b>1</b>		
Warehouses within 5 radius	10  km	g. 1 owned by Bunge ( eto Zanella (35,560 N		Г), 1 owned by ed by Amaggi (21,780		
Supply chain details						
Beef Main traders in mun	icipalityJBS (65%), Miner	va (18%), Marfrig (99	%), others (	(18%)		
	Slaughterhouses sourcing 10 different beef processors sourced cattle from Comodoro in 201			Comodoro in 2019,		
Supply chain details	In 2019, a linked	In 2019, a linked property, Fazenda Vacaria III, also in Comodoro directly supplied a slaughterhouse owned by JBS in Pontes e Lacer (MT)				
Other supply chain details	Linked propertie	s are active in the tim	ber sector			

Fazenda Oeste received 2 environmental fines in October 2019 issued by the Environmental Agency of Mato Grosso. In 2020 Fazenda Oeste received authorizations for deforestation and timbertrade on behalf of the owners and the company Fazenda da Chapada. The company Mazan Madeireira Zamban maintains its operations in Fazenda Oeste according to licensing registered at the Environmental Agency of Mato Grosso.

The owners of Fazenda Oeste are also linked to Gleba Zamban, an area disputed over for 9 years with landless workers, and converted into an agrarian reform settlement "Assentamento Zamban" in 2013 (1, 2).

 <sup>(1)</sup> https://www.folhadosulonline.com.br/noticias/detalhe/2011/fazendeiro-e-aplaudido-por-semterra-duranteaudiencia
 (2) http://www.folhadearaputanga.com.br/artigo/759



Y ellow border – boundary of Currais (Piauí)/ White border – boundary of Fazenda Nossa Senhora Aparecida / Red dot – location of cleared area

#### Alert Imagery (before and after clearance)

7<sup>th</sup> October 2019



Source: European Union, contains modified Copernicus Sentinel data 2019, processed with EO Browser

24th April 2020



Source: European Union, contains modified Copernicus Sentinel data 2019, processed with EO Browser



MapBiomas with PlanetScope images

### 6. Fazenda Nossa Senhora Aparecida (Currais, Piauí)



Gen	eral Information						
Prop	erty; Registry	Fazenda	Nossa Ser	nhora Aparecida		9510217686181	
Size	(ha); Coordinates	2,481			-8.95	5487,-44.68128	
Lan	d Clearance						
Perio	od of clearing	07 Oct 20	019 to 24 .	Apr 2020			
Size	(ha); Coordinates	648			-8.94	4138,-44.68196	
Insid	le Forest Code protected	Yes					
areas	-			887 ha inside declar	ed Legal R	eserve and APP	
Туре	ofvegetation	Wooded	Savanna				
Lega	al Status						
Emb	argoes	2 embargoes for native vegetation degradation: 25 ha in Yes (other Fazenda Varedão in Paranã (TO) in 2013 and 70 ha inside links) the conservation area "Estação Ecológica Terra do Meio" in Altamira (PA) in 2017					
	ronmental fines	Yes	embarg regener Altamir	onmental fines: 1 for viola o and preventing natural ation of native vegetation , in 2017; 1 for illegal defo ada Varedão, in 2013	in	BRL 1,185,000	
Natu	ral Reserves	No	-				
	genous Lands	No	-				
	rity for biodiversity	No					
	ervation	NU					
Own	iership						
Com	pany group	Agropecuária Nossa Senhora Aparecida and Agrovale Agropecuária Vale do Boi, both registered in Brasília (DF)					
	r linked properties	1 other property in Currais (PI): Fazenda Santíssima Trindade I (2,480 ha)					
	ply Chain						
	commodity	Soy					
		Yes					
Soy	Main traders in municipality	Oleoplan	(6%), Doi	mestic Consumption (949	%)		
	Warehouses within 50 km radius		21 warehouses e.g. 1 owned by José Antônio Marafon (959,000 MT), 2 owned by Bunge (62,358 MT), 1 owned by Agrex (25,986 MT)				
	Supply chain details	-					
Beef	Main traders in						
	municipality	-					
	Slaughterhouses sourcing						
	from municipality	-					
	Supply chain details	-					
Othe	Other supply chain details -						
othe	i supply chain actains						

Related companies are active in trading of raw agricultural products, specifically beans, rice, corn, and wheat (1). Ailton Aguiar Barbosa was also accused by IBAMA of illegal deforestation in two embargoed areas: one in Fazenda Veredão in Paranã (TO) in 2013 (fine of BRL 25,000, still unpaid); and another one inside the "Estação Ecológica Terra do Meio", a federal natural reserve in Altamira (PA) in 2016 (2). Ailton Aguiar Barbosa is also involved in at least two land conflict legal cases in Piauí (3).

In 2015, the Public Prosecutor Office in Piauí started an investigation about environmental damages resulting from deforestation in Fazenda Nossa Senhora Aparecida (4, 5). The deforestation was allegedly affecting a Legal Reserve area belonging to the Community Development Association of Rural Micro Producers of Alto Alegre (6, 7). The case went to the Justice Court of Piau state, but in 2019 the trial was suspended due to the prescription of the crime (8). Another lawsuit for environmental crimes in the same region was filed in 2018 and it is still pending (9).

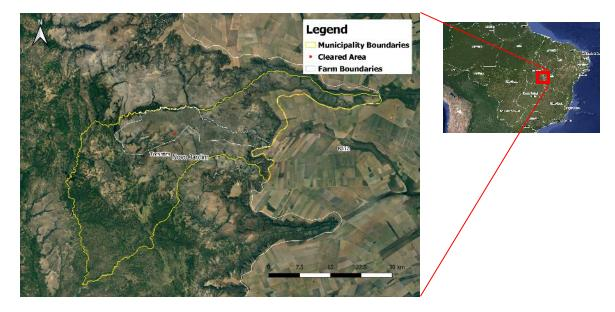
- (1) <u>https://cnpj.biz/20359490000124</u>
- (2) https://servicos.IBAMA.gov.br/ctf/publico/areasembargadas/ConsultaPublicaAreasEmbargadas.php
- (3) https://www.jusbrasil.com.br/diarios/85093589/tce-pi-15-10-2007-pg-13?ref=previous\_button
- (4) www.mppi.mp.br/consulta-publica/tac/dw?id=1715308&pmov=25871437

(5) https://www.gp1.com.br/noticias/ministerio-publico-investiga-desmatamento-ilegal-no-municipio-de-currais-367289.html

(6) https://www.mppi.mp.br/consulta-publica/tac/dw?id=1715308&pmov=25871437

(7) https://www.gpi.com.br/noticias/ministerio-publico-investiga-desmatamento-ilegal-no-municipio-decurrais-367289.html

- (8) Lawsuit 0000099-37.2016.8.18.0129, checked at http://www.tjpi.jus.br/
- (9) Lawsuit 0000041-63.2018.8.18.0129, checked at http://www.tjpi.jus.br/



Yellow border - boundary of Novo Jardim (Tocantins)/ White border - boundary of Fazenda Morro Branco / Red dot - location of cleared area

#### Alert Imagery (before and after clearance)



6<sup>th</sup> November 2019

MapBiomas with PlanetScope images

Source: European Union, contains modified Copernicus Sentinel data 2019, processed with EO Browser

### 7. Fazenda Morro Branco (Novo Jardim, Tocantins)

### Cerrado biome

Gen	eralInformation			
Prop	erty; Registry	Fazenda Morro Branco		9251100027980
Size (	(ha); Coordinates	20,596		-11.67805, -46.53017
Lan	d Clearance			
Perio	od of clearing	06 Nov 2019 to 29 Apr 20	020	
Size (	(ha); Coordinates	518		-11.71055, -46.54410
Insid	le Forest Code protected areas	No		
Туре	ofvegetation	Savanna Park		
Lega	al Status			
Emba	argoes	No	-	
Envi	ronmental fines	No	-	-
Natu	ralReserves	Yes	Área de Proteção An Janeiro	ıbiental Bacia do Rio de
Indig	genous Lands	No	-	
	ity for biodiversity	Very high		
	ervation	veryingii		
Own	ership			
Comj	Agropecuária Morro Branco registered in Novo Jardim (TO) and in S Company group Paulo (SP) and MB Bovinos Agropecuária registered in Novo Jardim (TO)			
Othe	r linked properties	6 other properties, totaling 4,840 ha. In Novo Jardim (TO): Fazenda Descoberto (410 ha). In Dianópolis (TO): Fazenda Vale Verde (670 ha); Fazenda São Bento (710 ha); Fazenda Açúde (480 ha); Fazenda Santa Fé (640 ha). In Almas (TO): Fazenda Jataí (1,930 ha)		
Sup	ply Chain	·		
	commodity	Beef and Soy		
Confi	irmed supply chain relation	Yes		
Soy	Main traders in municipality	ADM (100%)		
	Warehouses within 50 km radius Supply chain details	48 warehouses e.g. 1 owr owned by SJ Brazil (530,		
Deef		-		
Beef	Main traders in municipality	-		
	Slaughterhouses sourcing from municipality	3 different beef processo and 2019, e.g.: 1 owned b		
	Supply chain details	From 2018 to 2020 Faze: least 28 other farms thro included direct suppliers	ugh MB Bovinos Agro	opecuária. These farms
Othe	r supply chain details	-		

Fazenda Morro Branco participates in a program developed by Embrapa, the Brazilian state -owned agriculture development agency, with the goal of raising productivity through land use projects integrating agriculture and cattle raising (1, 2).

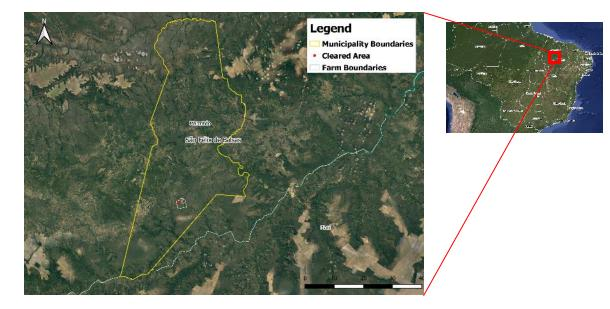
Agropecuária Morro Branco only raises cattle until the rearing stage, selling them for slaughter to others (3). The animals are sold through the company MB Bovinos Agropecuária, owned by Agropecuária Morro Branco. The property Morro Branco was part of a Chain Reaction Research report focused on deforestation in Tocantins, published in April 2019, with 1,072 hectares deforested on the property (4).

<sup>(1)</sup> https://bico24horas.com.br/noticia/embrapa-marca-presenca-em-eventos-no-tocantins-e-no-para-que-tem-em-comum-a-discussao-sobre-sustentabilidade-rural/13473

<sup>(2)</sup> https://www.jusbrasil.com.br/diarios/205168974/dou-secao-3-23-08-2018-pg-6

<sup>(3)</sup> https://www.youtube.com/watch?time\_continue=30&v=4wrZX1E4kbc&feature=emb\_logo

<sup>(4)</sup> https://chainreactionresearch.com/report/brazilian-state-of-tocantins-a-hotspot-for-cerrado-deforestation/



Y ellow border – boundary of São Félix das Balsas (Maranhão) / White border – boundary of Fazenda Rã / Red dot – location of cleared area

### Alert Imagery (before and after clearance)

#### 1st November 2019



Source: European Union, contains modified Copernicus Sentinel data 201 processed with EO Browser 30<sup>th</sup> March 2020



Source: European Union, contains modified Copernicus Sentinel data 2019, processed with EO Browser

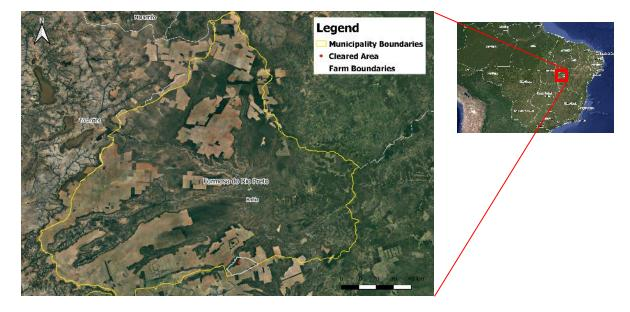


MapBiomas with PlanetScope images

<b>General Information</b>					
Property; Registry	Fazenda Rã		950190749958		
Size (ha); Coordinates	867		-7.27858, -44.8963		
Land Clearance					
Period of clearing	01 Nov 2019 te	o 30 Mar 2020			
Size (ha); Coordinates	450		-7.27337, -44.9052;		
Inside Forest Code protected areas	Yes	77 ha inside	declared Legal Reserve and API		
Typeofvegetation	Forested Sava	nna			
LegalStatus					
Embargoes	No	-			
Environmental fines	No	-	-		
Natural Reserves	No	-			
Indigenous Lands	No	-			
Priority for biodiversity	No				
conservation	NO				
Ownership					
Company group	Not identified				
Other linked properties	Not identified				
Supply Chain					
Main commodity	Soy				
Confirmed supply chain relation	Yes				
Soy Main traders in municipality		sumption (100%)			
Warehouses within 50 km		e.g. 2 owned by Canel-O	Central Agropecuária Nova Era		
radius	(29,017 MT)				
			onmental license for a soy		
Supply chain details			2019) from the Environmental		
Agency of Mato Grosso					
Beef Main traders in municipality	-				
Slaughterhouses sourcing	-				
from municipality					
Supply chain details -					
Other supply chain details -					

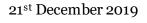
Cerrado

biome



Y ellow border – boundary of Formosa do Rio Preto (Bahia) / White border – boundary of Fazenda Triunfo / Red dot – location of cleared area

### Alert Imagery (before and after clearance)





Source: European Union, contains modified Copernicus Sentinel data 2019, processed with EO Browser

4<sup>th</sup> April 2020



Source: European Union, contains modified Copernicus Sentinel data 2019, processed with EO Browser



C

Gen	eral Information					
Prop	erty; Registry	Fazenda Triunfo		3010860089315		
Size	(ha); Coordinates	10,050		-11.44223, -45.56049		
Lan	d Clearance					
Perio	od of clearing	21 Dec 2019 to 04 Apr 20	20			
Size	(ha); Coordinates	191		-11.42101, -45.57023		
Insic	le Forest Code protected areas	No		-		
Туре	ofvegetation	Wooded Savanna	-			
Lega	alStatus					
Emb	argoes	No	-			
Envi	ronmental fines	No	-	-		
	ral Reserves	Yes	Área de Prot	teção Ambiental do Rio Preto		
Indig	genous Lands	No	-			
Prior	rity for biodiversity	No				
cons	ervation	110				
Owr	ıership					
Com	pany group	Agropecuária A. Manjabosco, Agropecuária Mariana Manjabosco and Alvorada Sistemas Agrícolas, registered in Santa Rosa (RS)				
Othe	r linked properties	4 other properties, totaling 10,326 ha. In Riachão das Neves (BA): Fazenda Santa Maria (3,335 ha); Fazenda Santa Maria II (1,830 ha); Fazenda Santa Marta (1,246 ha). In Santa Rita de Cássia (BA): Fazenda Novale (3,915 ha)				
Sup	ply Chain					
Mair	ı commodity	Timber, Beefand Soy				
Conf	irmed supply chain relation	Yes				
Soy	Main traders in municipality	Bunge (27 %), Horita (19% Consumption (38%)	5), Amaggi (1	1%), Cargill (6%), Domestic		
	Warehouses within 50 km radius	43 warehouses e.g. 3 owned by Belap Agropecuária (1,960,140 MT), 2 owned by Sérgio Setsuo Sato (830,000 MT), 1 owned by Antônio Crespan (771,000 MT)				
	Supply chain details	-				
Beef	Main traders in municipality	JBS (100%)				
	Slaughterhouses sourcing from municipality	7 different beef processors sourced from Formosa do Rio Preto in 2017 e.g. 1 owned by Frigorifico Regional De Barreiras LTDA (Barreiras, BA), 1 owned by Matadouro Municipal de Formosa do Ri Preto (Formosa do Rio Preto, BA)				
	Supply chain details	Direct supplier to 4 regional slaughterhouses in Bahia state and indirect supplier to a slaughterhouse owned by JBS in Itapetining (BA) through other 4 farms between 2018 and 2019				
Othe		In 2014, Fazenda Triunfo supplied corn to Asa indústria e Comércio, in Pernambuco				

Cerrado

biome

Fazenda Novale (Santa Rita de Cássia - BA), a property under the same ownership, was part of the Rapid Response report 9 published in December 2019(1). Fazenda Triunfo (Formosa do Rio Preto - BA) and Fazenda Novale (Santa Rita de Cássia - BA) are part of the owner's family business integrating cattle, soy, and timber production in Western Bahia (2). In 2015, the family's cattle business included 2,500 animals with an expectation to double it in the following years (3).

A family member is partner of the Cooperativa dos Produtores Rurais da Bahia (Cooperfarms), present in Goiás and Tocantins state (4). The family also owns a company that officially represents the John Deere brand in Rio Grande do Sul (5). In November 2019, the companies that own the property, Agropecuária A. Manjabosco and Agropecuária Mariana Manjabosco, and other landowners were part of a Federal Police's operation, Avati, which resulted in a prosecution for tax fraud (totaling BRL 6.5 million), money laundering and criminal association (6).

(4) https://www.consultasocio.com/q/sa/eduardo-antonio-manjabosco

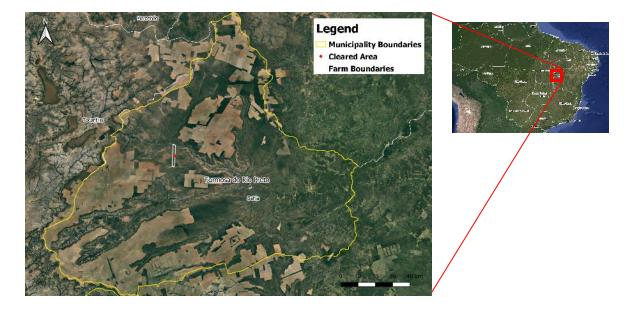
<sup>(1)</sup> http://www.mightyearth.org/wp-content/uploads/Rapid-Response\_Soy-and-Cattle\_Report\_9\_January-2020.pdf#new\_tab

<sup>(2)</sup> https://revistagloborural.globo.com/Integracao/noticia/2016/04/integracao-da-opcao-de-renda-e-ameniza-riscos.html

<sup>(3)</sup> https://www.dinheirorural.com.br/secao/agronegocios/fantastica-fabrica-de-touros

<sup>(5)</sup> http://www.alvorada-rs.com.br/content/about\_us

<sup>(6)</sup> https://www.correio24horas.com.br/noticia/nid/empresas-ligadas-ao-agronegocio-sao-suspeitas-de-sonegar-r-20-milhoes-na-bahia/



Y ellow border – boundary of Formosa do Rio Preto (Bahia) / White border – boundary of Fazenda Santo Cristo II / Red dot – location of cleared area

#### Alert Imagery (before and after clearance)

14<sup>th</sup> February 2020



Source: European Union, contains modified Copernicus Sentinel data 2019, processed with EO Browser

4<sup>th</sup> April 2020



Source: European Union, contains modified Copernicus Sentinel data 2019, processed with EO Browser



MapBiomas with PlanetScope images

# **10. Fazenda Santo Cristo II**

(Formosa do Rio Preto, Bahia)

Property; Registry       Fazenda Santo Cristo II       9501658914288         Size (ha); Coordinates       6,790       -10.87050,-45.92258         Land Clearance       -10.86908,-45.91791         Period of clearing       14 Feb to 04 A pr 2020       -10.86908,-45.91791         Inside Forest Code protected areasNo       -       -         Legal Status       2       embargoes in a linked farm (Fazenda Santa Rita de Cássia, Barreiras - BA) for deforestation without proper authorization in 2008 and 2009         Environmental fines       No       -       -         Natural Reserves       Yes       Área de Proteção Ambiental do Rio Preto         Indigenous Lands       No       -       -         Priority for biodiversity       Extremely high       -       -         Compary group       JPR Agricolaregistered in Luís Eduardo Magalhães (BA)       -         Own ership       9 other properties, totaling 2,340 ha. In Formosado Rio Preto: Fazenda Santa Rosa II (810 ha); Fazenda Santa Rosa II (322 ha); Fazenda São João III, IV, V e VI (1,206 ha); Fazenda São João (5,631 ha); Fazenda São João III, IV, V e VI (1,546 ha). In Luís Eduardo Magalhães: Fazenda São João III, IV, V e VI (1,546 ha). In Luís Eduardo Magalhães: Fazenda São João III, IV, V e VI (1,546 ha). In Luís Eduardo Magalhães: Fazenda São João III, IV, V e VI (1,546 ha). In Luís Eduardo Magalhães: Fazenda São João III, IV, V e VI (1,546 ha). In Luís Eduardo Magalhães: Fazenda São João III, IV, V e VI (1,546 ha). In Luís Eduardo Magalhãe	Gene	eral Information					
Land Clearance       14 Feb to 04 Apr 2020         Period of clearing       14 Feb to 04 Apr 2020         Size (ha); Coordinates       170       -10.86908, -45.91791         Inside Forest Code protected areas No       -       -         Legal Status       Wooded Savanna       -         Legal Status       2 embargoes in a linked farm (Fazenda Santa Rita de Cássia, Barreiras - BA) for deforestation without proper authorization in 2008 and 2009         Environmental fines       No       -         Natural Reserves       Yes       Área de Proteção Ambiental do Rio Preto         Indigenous Lands       No       -         Priority for biodiversity       Extremely high         Company group       JPR Agricolaregistered in Luís Eduardo Magalhães (BA)         Own crsh ip       9 other properties, totaling 23,410 ha. In Formosa do Rio Preto: Fazenda Santa Rosa II (130 ha); Fazenda Santa Rosa II (132 ha); Fazenda São João (5,63 ha); Fazenda São João (6,42 fsha)         Supply Chain       Bunge (27 %), Horita (19%), Amaggi (11%), Cargill (6%), Domestic Consumption (38%)         Warehouses within 50 km       Ye s         Sou       Main traders in municipality         Warehouses sourcing from municipality       Yee forocessors sourc	Prop	erty; Registry	Fazenda Sant	o Cristo II			9501658914288
Period of clearing 14 Feb to 04 Apr 2020 Size (ha); Coordinates 170 -10.86908,-45.91791 Inside Forest Code protected areas No - Type of vegetation Wooded Savanna Legal Status Embargoes Protected areas No - Proper authorization in 2008 and 2009 Environmental fines No - Priority for biodiversity Pes Área de Proteção Ambiental do Rio Preto Indigenous Lands No - Priority for biodiversity Extremely high Ownership Company group JPR Agrícola registered in Luís Eduardo Magalhães (BA) Other Finked properties 9 Other Finked properties 10 of the properties, totaling 23,410 ha. In Formosa do Rio Preto: Fazenda Santo Cristo (4,983 ha). In Barreiras: Fazenda Sant Rosa II (1,200 ha); Fazenda Santa Rosa II (810 ha); Fazenda Sant Michel (625 ha). In Mansidão: Fazenda São João (5,631 ha); Fazenda São João III, IV, Ve VI (1,546 ha). In Luís Eduardo Magalhães: Fazenda Sant Michel (625 ha). In Mansidão: Fazenda São João (6,425 ha) Supply Chain Main commodity Beef and Soy Construined supply chain relation Supply chain details Page 10 year of the same owner applied for rural insurance for soy production in another property in Barreiras (BA) Supply chain details Albs (100%) Supply chain details Albs (100%) Fazenda São João Rigor Comercial Agrícola (800,000 MT). 4 owned by Suagro Comercial Agrí	Size (	ha); Coordinates	6,790				-10.87050, -45.92258
Size (ha); Coordinates       170       -10.86908, -45.91791         Inside Forest Code protected areas No       -       -         Type of vegetation       Wooded Savanna       -         Legal Status       2 embargoes in a linked farm (Fazenda Santa Rita de Cássia, Barreiras - BA) for deforestation without proper authorbation in 2008 and 2009       -         Environmental fines       No       -       -         Natural Reserves       Yes       Area de Proteção Ambiental do Rio Preto         Indigenous Lands       No       -       -         Priority for biodiversity conservation       Extremely high       -         Ownership       -       -       -         Company group       JPR Agrícola registered in Luís Eduardo Magalhães (BA)       -         Other linked properties       9 other properties, totaling 23,410 ha. In Formosado Rio Preto:       -         Nazenda Santo Cristo (4,98,3ha). In Barreiras: Fazenda Santa Rosa II (1,200 ha); Fazenda São João (5,631 ha); Fazenda São João (11,1,1V, V e V (1,1,546 ha). In Luís Eduardo Magalhães: Fazenda Sant Rosa II (1,200 ha); Fazenda São João (6,425 ha)         Supply Chain       Beef and Soy       -         Confirmed supply chain relation       Yes         Sou       Main traders in municipality       Beef and Soy         Sou pupy chain details       Bunge (27%), Horita (19%), Amaggi (11	Land	lClearance					
Inside Forest Code protected areas       No       -       -         Type of vegetation       Wooded Savanna       -         Legal Status       2       embargoes in a linked farm (Fazenda Santa Rita de Cássia, Barreiras - BA) for deforestation without proper authorization in 2008 and 2009         Environmental fines       No       -       -         Natural Reserves       Yes       Área de Proteção Ambiental do Rio Preto         Indigenous Lands       No       -       -         Priority for biodiversity       Extremely high       -         Company group       JPR Agrícolaregistered in Luís Eduardo Magalhães (BA)       9 other properties, totaling 23,410 ha. In Formosado Rio Preto: Fazenda Santo Cristo (4,983 ha). In Barreiras: Fazenda Santa Rosa II (320 ha); Fazenda São João (1,1,1,V, V         Other linked properties       9 other properties, totaling 23,410 ha. In Formosado Rio Oreto: Fazenda Santo Cristo (4,983 ha). In Barreiras: Fazenda Santa Rosa II (320 ha); Fazenda São João (1,6,14); Fazenda São João (1,6,25 ha)         Supply Chain       Beef and Soy       V(1 (1,546 ha). In Luís Eduardo Magalhães: Fazenda São João (6,6,425 ha)         Main commodity       Beef and Soy       29 warehouses e.g. 1 owned by Synagro Comercial Agrícola (800,000 MT), 4 owned by Sunge (123,800 MT), 1 owned by Amaggi (5,000 MT)         Supply chain details       Pazo (4, e.samowner applied for rural insurance for soy production in another property in Barreiras (BA) <td< td=""><td>Perio</td><td>dofclearing</td><td>14 Feb to 04 A</td><td>Apr 2020</td><td></td><td></td><td></td></td<>	Perio	dofclearing	14 Feb to 04 A	Apr 2020			
Type of vegetationWooded SavannaLegal Status2EmbargoesYes (other links)Environmental finesNoNatural ReservesYesYesÁrea de Proteção Ambiental do Rio PretoIndigenous LandsNoPriority for biodiversity conservationExtremely highOwnershipJPR Agrícolaregistered in Luís Eduardo Magalhães (BA) 9 other properties, totaling 23,410 ha. In Formosado Rio Preto: Fazenda Santo Cristo (4,983 ha). In Barreiras: Fazenda Santa Rosa II (1,200 ha); Fazenda Santa Rosa II (1,200 ha); Fazenda Santa Rosa II (2,200 ha); Fazenda Santa Rosa II (1,200 ha); Fazenda Santa Rosa II (2,200 ha); Fazenda Santa Rosa II (1,200 ha); Fazenda Santa Rosa II (1,200 ha); Fazenda Santa Rosa II (1,200	Size (	ha); Coordinates	170				-10.86908,-45.91791
Legal Status       2 embargoes in a linked farm (Fazenda Santa Rita de Cássia, Barreiras - BA) for deforestation without proper authorization in 2008 and 2009         Environmental fines       No       -         Natural Reserves       Yes       Área de Proteção Ambiental do Rio Preto         Indigenous Lands       No       -         Priority for biodiversity conservation       Extremely high         Company group       JPR Agrícola registered in Luís Eduardo Magalhães (BA)         Own ership       9 other properties, totaling 23,410 ha. In Formosado Rio Preto: Fazenda Santa Rosa II (1,200 ha); Fazenda Santa Rosa II (1,320 ha); Fazenda Santo Cristo (4,983 ha). In Barreiras: Fazenda Santa Rosa II (1,320 ha); Fazenda Santa Rosa II (1,320 ha); Fazenda Santo Sou João (5,631 ha); Fazenda Santo Rosa II (1,320 ha); Fazenda Santo Sou João (5,631 ha); Fazenda Santo Rosa II (1,320 ha); Fazenda Santo Rosa II (1,320 ha); Fazenda São João (6,425 ha)         Supply Chain       Beef and Soy         Consumption (38%)       29 warehouses e.g. 1 owned by Synagro Comercial Agrícola (800,000 MT), 4 owned by Synagro Comercial Agrícola (800,000 MT), 4 owned by Sunagro Comercial Agrícol	Insid	e Forest Code protected areas	No	-	·	-	
EmbargoesY es (other links)2 embargoes in a linked farm (Fazenda Santa Rita de Cássia, Barreiras - BA) for deforestation without proper authorization in 2008 and 2009Environmental finesNo-Natural ReservesY esÁrea de Proteção Ambiental do Rio PretoIndigenous LandsNo-Priority for biodiversity conservationExtremely highOwn ershipExtremely highCompany groupJPR Agricola registered in Luís Eduardo Magalhães (BA) 9 other properties, totaling 23,410 ha. In Formosa do Rio Preto: [Fazenda Santo Cristo (4,988) ha). In Barreiras: Fazenda Santa Rosa II (1,200 ha); Fazenda São João (5,631 ha); Fazenda São João III, IV, V e VI (1,546 ha). In Luís Eduardo Magalhães: Fazenda San Uchel (625 ha). In Mansidão: Fazenda São João (6,425 ha)Supply Chain RadiusBeef and SoyConfirmed supply chain relationPesSov Marchouses within 50 km radiusBunge (27 %), Horita (19%), Amaggi (11%), Cargill (6%), Domestic Consumption (38%)Supply chain detailsIn 2014, the same owner applied for rural insurance for soy production in another property in Barreiras (BA)Beef Main traders in municipalityIn 2014, the same owner applied for rural insurance for soy production in another property in Barreiras (BA)Beef Main traders in municipality7 different beef processors sourced from Formosa do Rio Preto in 2017 e.g. 1 owned by Frigorifico Regional De Barreiras LTDA (Barreiras, BA), 1 owned by Singerica Rejonal De Barreiras LTDA (Barreiras, BA), 1 owned by Atadouro Municipal de Formosa do Rio Preto (Formosa do Rio Preto, EA)Beef Main traders in municipality7 different b	Туре	ofvegetation	Wooded Sava	anna			
Embargoes       1 es (0 ther links)       Cássia, Barreiras - BA) for deforestation without proper authorization in 2008 and 2009         Natural Reserves       No       -         Natural Reserves       Yes       Área de Proteção Ambiental do Rio Preto         Indigenous Lands       No       -         Priority for biodiversity conservation       Extremely high         Ownership       -         Company group       JPR Agrícola registered in Luís Eduardo Magalhães (BA)         Other linked properties       9 other properties, totaling 23,410 ha. In Formosado Rio Preto: Fazenda Santa Cristo (4,983 ha). In Barreiras: Fazenda Santa Rosa II (1,200 ha); Fazenda São João (5,631 ha); Fazenda São João III, IV, Ve VI (1,546 ha). In Luís Eduardo Magalhães: Fazenda Santa Rosa II (332 ha); Fazenda São João (6,425 ha)         Supply Chain       Beef and Soy         Confirmed supply chain relation       Yes         Sov       Main traders in municipality         Warehouses within 50 km radius       Bunge (27 %), Horita (19%), Amaggi (11%), Cargill (6%), Domestic Consumption (38%)         Supply chain details       In 2014, the same owner applied for rural insurance for soy production in another property in Barreiras (BA)         Beef       Main traders in municipality       JBS (100%)         Supply chain details       7 different beef processors sourced from Formosa do Rio Preto in 2017 e.g. 1 owned by Frigorifico Regional De Barreiras LTDA (Sareiras, BA), 1 owne	Lega	lStatus					
Natural ReservesYesÁrea de Proteção Ambiental do Rio PretoIndigenous LandsNo-Priority for biodiversity conservationExtremely highOwnership-Company groupJPR Agrícola registered in Luís Eduardo Magalhães (BA)Ownership9 other properties, totaling 23,410 ha. In Formosa do Rio Preto: Fazenda Santo Cristo (4,983 ha). In Barreiras: Fazenda Santa Rosa II (1,200 ha); Fazenda Santa Rosa II (60 ha); Fazenda Santa Rosa III (1,200 ha); Fazenda São João (5,631 ha); Fazenda São João João III, IV, V e VI (1,546 ha). In Luís Eduardo Magalhães: Fazenda San Michel (625 ha). In Mansidão: Fazenda São João (6,425 ha)Supply ChainBeef and SoyConfirmed supply chain relationYeesSolMain traders in municipalityWarehouses within 50 km radiusBunge (27%), Horita (19%), Amaggi (11%), Cargill (6%), Domestic Consumption (38%)Supply chain detailsIn 2014, the same owner applied for rural insurance for soy production in another property in Barreiras (BA)Beef Main traders in municipalityZ014, 146 same owner applied for rural insurance for soy production in another property in Barreiras (BA)Beef Main traders in municipalityZ017 e.g. 1 owned by Frigorifico Regional De Barreiras LTDA (Barreiras, BA), 1 owned by Matadouro Municipal de Formosa do Rio Preto (Formosa do Rio Preto, BA)A Linked farm, Fazenda São João (Barreiras - BA), had 2 embargoes and 2 environmental fines in 2008	Emba	argoes	Cássia, Barreiras - BA) for deforestation without				prestation without
Indigenous Lands       No       -         Priority for biodiversity conservation       Extremely high         Own ersh ip       Extremely high         Company group       JPR Agrícola registered in Luís Eduardo Magalhães (BA)         9 other properties, totaling 23,410 ha. In Formosa do Rio Preto: Fazenda Santo Cristo (4,983 ha). In Barreiras: Fazenda Santa Rosa II         Other linked properties       9 other properties, totaling 23,410 ha. In Formosa do Rio Preto: Fazenda Santo Cristo (4,983 ha). In Barreiras: Fazenda Santa Rosa III         Other linked properties       (1,200 ha); Fazenda São João (5,631 ha); Fazenda São João III, IV, V e VI (1,546 ha). In Luís Eduardo Magalhães: Fazenda San Michel (625 ha). In Mansidão: Fazenda São João (6,425 ha)         Supply Chain       Beef and Soy         Confirmed supply chain relation       Y es         Sov       Main traders in municipality         Warehouses within 50 km radius       Bunge (27 %), Horita (19%), Amaggi (11%), Cargill (6%), Domestic Consumption (38%)         29 warehouses e.g. 1 owned by Sunagro Comercial Agrícola (800,000 MT).       29 warehouses e.g. 1 owned by Sunagro Comercial Agrícola (800,000 MT).         Supply chain details       In 2014, the same owner applied for rural insurance for soy production in another property in Barreiras (BA)         Beef       Main traders in municipality       JBS (100%)         Garreiras, BA), 1 owned by Frigorifico Regional De Barreiras LTDA (Barreiras, BA), 1 owned by Frigorifico Regional	Envir	onmental fines	No	-			-
Priority for biodiversity conservationExtremely highOwn ershipCompany groupJPR Agricolaregistered in Luís Eduardo Magalhães (BA)9 other properties, totaling 23,410 ha. In Formosado Rio Preto: Fazenda Santo Cristo (4,983 ha). In Barreiras: Fazenda Santa Rosa II (1,200 ha); Fazenda Santa Rosa II (810 ha); Fazenda Santa Rosa III (332 ha); Fazenda Santa Rosa II (810 ha); Fazenda Santa Rosa III (332 ha); Fazenda Santa Rosa II (810 ha); Fazenda Santa Rosa III (332 ha); Fazenda Santa Rosa II (810 ha); Fazenda Santa Rosa III (332 ha); Fazenda São João (5,631 ha); Fazenda Santa Rosa III (332 ha); Fazenda São João (5,631 ha); Fazenda San Michel (625 ha). In Mansidão: Fazenda São João (6,425 ha)Supply ChainBeef and SoyConfirmed supply chain relation Warehouses within 50 km radius29 warehouses e.g. 1 owned by Synagro Comercial Agrícola (800,000 MT), 4 owned by Bunge (123,800 MT), 1 owned by Amaggi (50,000 MT)Warehouses within 50 km radiusPotout: In 2014, the same owner applied for rural insurance for soy production in another property in Barreiras (BA)Beef and SoyConsumption (38%)29 warehouses e.g. 1 owned by Bunge (123,800 MT), 1 owned by Amaggi (50,000 MT)In 2014, the same owner applied for rural insurance for soy production in another property in Barreiras (BA)Beef and SoyConfirment detailsIn 2014, the same owner applied for rural insurance for soy production in another property in Barreiras (BA)Bungle Confirment de	Natu	ral Reserves	Yes	Área de Prote	çãoAmbi	iental d	o Rio Preto
Extremely highOwn ershipCompany groupJPR Agricola registered in Luís Eduardo Magalhães (BA)Other properties, totaling 23,410 ha. In Formosa do Rio Preto: Fazenda Santo Cristo (4,983 ha). In Barreiras: Fazenda Santa Rosa II (1,200 ha); Fazenda Santa Rosa III (810 ha); Fazenda Santa Rosa III (332 ha); Fazenda Santa Rosa II (810 ha); Fazenda Santa Rosa III (332 ha); Fazenda Santa Rosa II (810 ha); Fazenda Santa Rosa III (332 ha); Fazenda Santa Rosa II (810 ha); Fazenda Santa Rosa III (332 ha); Fazenda São João (5,631 ha); Fazenda San Michel (625 ha). In Mansidão: Fazenda São João (6,425 ha)Supply ChainMain commodityBeef and SoyConfirmed supply chain relation varehouses within 50 km radiusBeef and SoySol Warehouses within 50 km radiusBunge (27 %), Horita (19%), Amaggi (11%), Cargill (6%), Domestic Consumption (38%)Supply chain detailsIn 2014, the same owner applied for rural insurance for soy 	Indig	enous Lands	No	-			
ConservationOwn ersh ipJPR Agrícola registered in Luís Eduardo Magalhães (BA)9 other properties, totaling 23,410 ha. In Formosa do Rio Preto: Fazenda Santo Cristo (4,983 ha). In Barreiras: Fazenda Santa Rosa II (1,200 ha); Fazenda Santa Rosa II (810 ha); Fazenda Santa Rosa III (332 ha); Fazenda Santa Rosa II (810 ha); Fazenda Santa Rosa III (332 ha); Fazenda São João (5,631 ha); Fazenda São João III, IV, V e VI (1,546 ha). In Luís Eduardo Magalhães: Fazenda Sãn João III, IV, V e VI (1,546 ha). In Mansidão: Fazenda São João (6,425 ha)Supply ChainMain commodityBeef and SoyConfirmed supply chain relationY esSov Main traders in municipalityBunge (27 %), Horita (19%), Amaggi (11%), Cargill (6%), Domestic Consumption (38%)Warehouses within 50 km radius29 warehouses e.g. 1 owned by Synagro Comercial Agrícola (800,000 MT), 4 owned by Bunge (123,800 MT), 1 owned by Amaggi (50,000 MT)Supply chain detailsIn 2014, the same owner applied for rural insurance for soy production in another property in Barreiras (BA)Beef Main traders in municipality7 different beef processors sourced from Formosa do Rio Preto in 2017 e.g. 1 owned by Frigorifico Regional De Barreiras LTDA (Barreiras, BA), 1 owned by Matadouro Municipal de Formosa do Rio Preto (Formosa do Rio Preto, BA)A linked farm, Fazenda São João (Barreiras - BA), had 2 embargoes and 2 environmental fines in 2008	Prior	ity for biodiversity	Fretnamake biah				
Company groupJPR Agricola registered in Luís Eduardo Magalhães (BA)Other Jroperties, totaling 23,410 ha. In Formosado Rio Preto: Fazenda Santo Cristo (4,983 ha). In Barreiras: Fazenda Santa Rosa II (1,200 ha); Fazenda São João (5,631 ha); Fazenda São João III, IV, V e VI (1,546 ha). In Luís Eduardo Magalhães: Fazenda San Michel (625 ha). In Mansidão: Fazenda São João (6,425 ha)Supply ChainBeef and SoyConsumption (38%)20 warehouses e.g. 1 owned by Synagro Comercial Agrícola (800,000 MT), 4 owned by Bunge (123,800 MT), 1 owned by Amaggi (50,000 MT)Nagi for municipalityBaref traders in municipalityJBS (100%)Supply chain detailsMain traders in municipalityJBS (100%)Fraction detailsJBS (100%)Supply chain detailsAlin traders in municipalityJBS (100%)From municipalityJBS (100%)Supply chain detailsAlinked farm, Fazenda São João (Barreiras - BA), had 2 embargoes and 2 environmental fines in 2008	conse	ervation	Extremely high	gn			
Other linked properties9 other properties, totaling 23,410 ha. In Formosado Rio Preto: Fazenda Santo Cristo (4,983 ha). In Barreiras: Fazenda Santa Rosa I (1,200 ha); Fazenda Santa Rosa II (810 ha); Fazenda Santa Rosa III (332 ha); Fazenda São João (5,631 ha); Fazenda São João III, IV, V e VI (1,546 ha). In Luís Eduardo Magalhães: Fazenda San Michel (625 ha). In Mansidão: Fazenda São João (6,425 ha)Supply ChainMain commodityBeef and Soy Beef and SoyConfirmed supply chain relationYesSolutionBunge (27%), Horita (19%), Amaggi (11%), Cargill (6%), Domestic Consumption (38%)Varehouses within 50 km radiusBunge (27%), Horita (19%), Amaggi (11%), Cargill (6%), Domestic Consumption (38%)Beef Main traders in municipalityPortes PortesBunge (50,000 MT) radiusIn 2014, the same owner applied for rural insurance for soy production in another property in Barreiras (BA)Beef Main traders in municipalityJBS (100%)Response roduction in another property in Barreiras (BA)Beef slaughterhouses sourcing from municipality7 different beef processors sourced from Formosa do Rio Preto in 2017 e.g. 1 owned by Frigorifico Regional De Barreiras LTDA (Barreiras, BA), 1 owned by Matadouro Municipal de Formosa do Rio Preto (Formosa do Rio Preto, BA)Alinked farm, Fazenda São João (Barreiras - BA), had 2 embargoes and 2 environmental fines in 2008	Own	ership					
Fazenda Santo Cristo (4,983 ha). In Barreiras: Fazenda Santa Rosa II (1,200 ha); Fazenda Santa Rosa II (810 ha); Fazenda Santa Rosa III (332 ha); Fazenda São João (5,631 ha); Fazenda São João III, IV, V e VI (1,546 ha). In Luís Eduardo Magalhães: Fazenda San Michel (625 ha). In Mansidão: Fazenda São João (6,425 ha)Supply ChainMain commodityBeef and SoyConfirmed supply chain relationY esSoy radiusMain traders in municipality 29 warehouses e.g. 1 owned by Synagro Comercial Agrícola (800,000 MT), 4 owned by Bunge (123,800 MT), 1 owned by Amaggi (50,000 MT)Beef Main traders in municipalityIn 2014, the same owner applied for rural insurance for soy production in another property in Barreiras (BA)Beef Main traders in municipalityJBS (100%)Beef from municipality7 different beef processors sourced from Formosa do Rio Preto in 2017 e.g. 1 owned by Frigorifico Regional De Barreiras LTDA (Barreiras, BA), 1 owned by Matadouro Municipal de Formosa do Rio Preto (Formosa do Rio Preto, BA)Bupply chain detailsA linked farm, Fazenda São João (Barreiras - BA), had 2 embargoes and 2 environmental fines in 2008	Comp	bany group	JPR Agrícola	registered in L	Luís Edua	rdo Ma	galhães (BA)
Supply ChainMain commodityBeef and SoyConfirmed supply chain relationYesSoy Main traders in municipalityBunge (27%), Horita (19%), Amaggi (11%), Cargill (6%), Domestic Consumption (38%)Warehouses within 50 km radius29 warehouses e.g. 1 owned by Synagro Comercial Agrícola (800,000 MT), 4 owned by Bunge (123,800 MT), 1 owned by Amaggi (50,000 MT)Beef Main traders in municipalityIn 2014, the same owner applied for rural insurance for soy production in another property in Barreiras (BA)Beef Slaughterhouses sourcing from municipality7 different beef processors sourced from Formosa do Rio Preto in 2017 e.g. 1 owned by Frigorifico Regional De Barreiras LTDA (Barreiras, BA), 1 owned by Matadouro Municipal de Formosa do Rio Preto (Formosa do Rio Preto, BA)Supply chain detailsA linked farm, Fazenda São João (Barreiras - BA), had 2 embargoes and 2 environmental fines in 2008	Othei		Fazenda Santo Cristo (4,983 ha). In Barreiras: Fazenda Santa Rosa I (1,200 ha); Fazenda Santa Rosa II (810 ha); Fazenda Santa Rosa III (332 ha); Fazenda São João (5,631 ha); Fazenda São João III, IV, V e VI (1,546 ha). In Luís Eduardo Magalhães: Fazenda San Michel (625				
Confirmed supply chain relationYesSom NormationMain traders in municipalityBunge (27%), Horita (19%), Amaggi (11%), Cargill (6%), Domestic Consumption (38%)Warehouses within 50 km radius29 warehouses e.g. 1 owned by Synagro Comercial Agrícola (800,000 MT), 4 owned by Bunge (123,800 MT), 1 owned by Amaggi (50,000 MT)Supply chain detailsIn 2014, the same owner applied for rural insurance for soy production in another property in Barreiras (BA)Beef Slaughterhouses sourcing from municipality7 different beef processors sourced from Formosa do Rio Preto in 2017 e.g. 1 owned by Frigorifico Regional De Barreiras LTDA 	Supp	oly Chain					
Soy Main traders in municipalityBunge (27 %), Horita (19%), Amaggi (11%), Cargill (6%), Domestic Consumption (38%)Warehouses within 50 km radius29 warehouses e.g. 1 owned by Synagro Comercial Agrícola (800,000 MT), 4 owned by Bunge (123,800 MT), 1 owned by Amaggi (50,000 MT)Beef Main traders in municipalityIn 2014, the same owner applied for rural insurance for soy production in another property in Barreiras (BA)Beef Slaughterhouses sourcing from municipalityJBS (100%)Supply chain details7 different beef processors sourced from Formosa do Rio Preto in 2017 e.g. 1 owned by Frigorifico Regional De Barreiras LTDA (Barreiras, BA), 1 owned by Matadouro Municipal de Formosa do Rio Preto (Formosa do Rio Preto, BA)Supply chain detailsA linked farm, Fazenda São João (Barreiras - BA), had 2 embargoes and 2 environmental fines in 2008	Main	commodity	Beef and Soy				
Main traders in numeripaintyConsumption (38%)Warehouses within 50 km radius29 warehouses e.g. 1 owned by Synagro Comercial Agrícola (800,000 MT), 4 owned by Bunge (123,800 MT), 1 owned by Amaggi (50,000 MT)Supply chain detailsIn 2014, the same owner applied for rural insurance for soy production in another property in Barreiras (BA)BeefMain traders in municipalityJBS (100%)Slaughterhouses sourcing from municipality7 different beef processors sourced from Formosa do Rio Preto in 2017 e.g. 1 owned by Frigorifico Regional De Barreiras LTDA (Barreiras, BA), 1 owned by Matadouro Municipal de Formosa do Rio Preto (Formosa do Rio Preto, BA)Supply chain detailsA linked farm, Fazenda São João (Barreiras - BA), had 2 embargoes and 2 environmental fines in 2008	Confi	rmed supply chain relation	Yes				
Warehouses within 50 km radius(800,000 MT), 4 owned by Bunge (123,800 MT), 1 owned by Amaggi (50,000 MT)Supply chain detailsIn 2014, the same owner applied for rural insurance for soy production in another property in Barreiras (BA)Beef Slaughterhouses sourcing from municipality7 different beef processors sourced from Formosa do Rio Preto in 2017 e.g. 1 owned by Frigorifico Regional De Barreiras LTDA (Barreiras, BA), 1 owned by Matadouro Municipal de Formosa do Rio Preto (Formosa do Rio Preto, BA)Supply chain detailsA linked farm, Fazenda São João (Barreiras - BA), had 2 embargoes and 2 environmental fines in 2008	Soy	Main traders in municipality			Amaggi (	(11%), C	argill (6%), Domestic
Supply chain details       production in another property in Barreiras (BA)         Beef       Main traders in municipality       JBS (100%)         Slaughterhouses sourcing from municipality       7 different beef processors sourced from Formosa do Rio Preto in 2017 e.g. 1 owned by Frigorifico Regional De Barreiras LTDA (Barreiras, BA), 1 owned by Matadouro Municipal de Formosa do Rio Preto (Formosa do Rio Preto, BA)         Supply chain details       A linked farm, Fazenda São João (Barreiras - BA), had 2 embargoes and 2 environmental fines in 2008			(800,000 MT	Γ), 4 owned by			
Slaughterhouses sourcing from municipality7 different beef processors sourced from Formosa do Rio Preto in 2017 e.g. 1 owned by Frigorifico Regional De Barreiras LTDA (Barreiras, BA), 1 owned by Matadouro Municipal de Formosa do Rio Preto (Formosa do Rio Preto, BA)Supply chain detailsA linked farm, Fazenda São João (Barreiras - BA), had 2 embargoes and 2 environmental fines in 2008		Supply chain details	In 2014, the same owner applied for rural insurance for soy				
Slaughterhouses sourcing from municipality2017 e.g. 1 owned by Frigorifico Regional De Barreiras LTDA (Barreiras, BA), 1 owned by Matadouro Municipal de Formosa do Rio Preto (Formosa do Rio Preto, BA)Supply chain detailsA linked farm, Fazenda São João (Barreiras - BA), had 2 embargoes and 2 environmental fines in 2008	Beef						
Supply chain detailsA linked farm, Fazenda São João (Barreiras - BA), had 2 embargoes and 2 environmental fines in 2008		Slaughterhouses sourcing	7 different be 2017 e.g. 1 ov (Barreiras, BA	7 different beef processors sourced from Formosa do Rio Preto in 2017 e.g. 1 owned by Frigorifico Regional De Barreiras LTDA (Barreiras, BA), 1 owned by Matadouro Municipal de Formosa do			
Other supply chain details -				- BA), had 2 embargoes			
	Other	supply chain details	-				

Cerrado

biome

The Rambo Family, owner of Fazenda Santo Cristo II, is originally from Santo Cristo (RS), though the farm in question is in Formosa do Rio Preto (1). One of the family members belongs to the fiscal council of Bahia's Farmers and Irrigation Association (AIBA) (2) and is listed as a public supplier of "cereals" to the Brazilian Army (unit in Barreiras, Bahia) (3). A linked property, in Barreiras (BA), had rural insurance linked to soy production in 2014 (4). There is also a possible connection to JPR Agrícola (soy), owned by Michel Rodrigo Rambo and based in Luis Eduardo Magalhães (BA). Rambo's family members own a cargo transport company, the Rodo Rambo, based also in Luis Eduardo Magalhães (BA) (5).

In 2017, Ildo João Rambo was prosecuted for environmental fraud in the bordering farm Fazenda Santo Cristo, also in Formosa do Rio Preto, together with Aristides Queiroz Nogueira (6), who was arrested in 2017 for trying to destroy a neighbour's fence - usually an act of land grabbing (7). However, the lands in Formosa do Rio Preto are under dispute between Aristides Queiroz Nogueira, Ildo João Rambo and Canabrava Agropecuária (8). In January 2019, Ildo João Rambo entered into a lawsuit against IBAMA in Brazil's Supreme Court (9).

Ildo João Rambo had three embargoed areas associated with environmental degradation (2014, 2015, and 2017) within its properties in Barreiras (BA). There is an environmental license for the "legal" clearance of 3,744 ha of native vegetation for cattle ranching in a bordering farm under the same ownership. This license was active until 7/25/2019 (10), and could be linked to the deforestation pointed to in previous Rapid Response reports 1 and 5 (11,12). In 2012, Ildo João Rambo received a license to grow eucalyptus in its Fazenda São João in Barreiras (BA) (13).

- (1) http://www.novoeste.com/index.php?page=destaque&op=readNews&id=6112
- (2) http://aiba.org.br/quem-e-quem/
- (3) http://compras.dados.gov.br/fornecedores/doc/fornecedor\_pf/170807
- (4) http://www.agricultura.gov.br/assuntos/riscos-seguro/seguro-rural/documentos-seguro-rural/Bahia\_PSR.xlsx
- (5) https://www.brasilcnpj.com/empresa/rodo-rambo-transporte-de-cargas-ltda/c9qAk5qwD
- (6) https://www.mp.ba.gov.br/sites/default/files/biblioteca/diariojustica/20180504.pdf
- (7) https://www.blogbahia.com/2017/12/policia-militar-de-formosa-do-rio-preto.html
- (8) https://www.jusbrasil.com.br/diarios/documentos/520424028/andamento-do-processo-n-0000035-
- 5220078050081-reintegracao-manutencao-de-posse-14-11-2017-do-tjba?ref=topic\_feed

(9) https://www.jusbrasil.com.br/diarios/documentos/667036885/andamento-do-processo-n-1148-0720164013303-acao-ordinaria-24-01-2019-do-trf-1

- (10) http://dovirtual.ba.gov.br/egba/reader2
- (11) http://www.mightyearth.org/wp-content/uploads/Rapid-Response\_Soy-and-Cattle\_Report-1.pdf
- (12) http://www.mightyearth.org/wp-content/uploads/Rapid-Response\_soy-and-cattle\_report-5.pdf#new\_tab
- (13) https://www.barreiras.ba.gov.br/diario/pdf/diario1407.pdf

**Deforestation and land clearance -** Any land use change already classified as loss of native vegetation by deforestation alert systems

**Agrarian conflicts -** Include conflicts about land tenure, natural resources (water, forests), slave labor, other crimes, and human right issues

**Embargoed areas -** Areas where any kind of activity is suspended or not authorized by the Federal Environmental Agency (IBAMA) due to environmental degradation or irregularity

**Environmental fines** - List of environmental infractions that resulted in fines addressed to the owner of the property where the crimes were found

**Forest Code protected areas -** Areas defined by the Brazilian Forest Code that have mandatory conservation status in private properties. *Legal Reserves* [80% Amazoniabiome, 35% Cerrado biome inside Legal Amazon, 20% other areas] and *Permanent Preservation Areas (APP)* linked to water and soil conservation (close to riverbases, wetlands, slopes, and high hills). The Legal Reserve and APP areas considered in this report are those self-declared within the Environmental Register System "Cadastro Ambiental Rural – CAR". In some cases, the CAR was also used to find information on ownership because even if it is a self-declared document, sometimes, it provides the most recent information on the probable ownership of a property.

**Illegal deforestation** - Any deforestation event happening without an authorization of the state or federal environmental agency or those that are inside a Legal Reserve or a Permanent Preservation Area (APP)

**Natural Reserves -** Officially recognized Natural Reserves according to the National System of Natural Reserves (SNUC – Sistema Nacional de Unidades de Conservação). The SNUC determines jurisdiction of the area - federal, state or local government, or private owner - and how the natural resources may be used by whom in each of the natural reserves' categories.

**Indigenous lands** - Lands under FUNAI (Nacional Foundation for Indigenous People) defined as a heritage right of local indigenous populations where any activity not linked to these groups is not allowed.

**Priority for Biodiversity conservation -** Brazilian Ministry of Environment (MMA) study listing the biodiversity hotspots in Brazil and the priority of actions for biodiversity conservation in these areas.

\* \* \* \*

The Rapid Response program has received support, in part, from the International Climate and Forest Initiative (NICFI) scheme managed by the Norwegian Agency for Development Cooperation (Norad). This report does not necessarily reflect the standpoints of Norad.

The work of Mighty Earth is supported by Waxman Strategies. Waxman Strategies' work on forest conservation is funded in part by Aidenvironment. Waxman is required under 22 U.S.C. § 614 to disclose that this material is distributed on behalf of the aforementioned organization, working under grant from the Norwegian Agency for Development Cooperation. Additional information is on file with the Department of Justice, Washington, D.C.