



Report 10 March 2020



aidenvironment **Waxman**

Executive Summary

This report presents 10 cases of deforestation within the Amazon biome in Mato Grosso linked to the soy supply chain. We prioritized cases with recent deforestation that is potentially illegal based on its location within farms' declared Legal Reserves and Permanent Preservation Areas included in their Rural Environment Registries (CAR).

In addition, we utilized data from Trase and the Instituto Centro de Vida (ICV) to select cases, based on their recent reports about illegal deforestation in Mato Grosso. In October 2019, Trase and Imaflora published a study that explored the soy supply chain's compliance with the Brazilian Forest Code in the Amazon and Cerrado biomes (1). The study identified the soy planted areas within properties without CAR registration, a violation of the Forest Code. The study concluded that the state of Mato Grosso included 728,000 hectares (or 28 percent) of such properties in 2017. In December 2019, another report published by Instituto Centro de Vida (ICV) noted that deforestation in Mato Grosso between August 2018 and July 2019 totaled 976,200 hectares, the highest for the period in the last 11 years (2). Eighty-five percent of this deforestation was classified as illegal because it occurred without authorization from the Mato Grosso State Environmental Agency.

As one of our initial filters, we used alerts from DETER (Detecção de Desmatamento em Tempo Real, in Enligh: System for Monitoring Deforestation in Real Time) observed between December 2019 and January 2020, and we visually confirmed cases of clearance included in this report. We could not check whether the properties had a valid environmental license for native vegetation clearance in the period of deforestation due to a lack of updated data in the Mato Grosso State Environmental Agency database.

(1) http://resources.trase.earth/documents/issuebriefs/Soy_and_environmental_compliance_in_Brazil.pdf (2) https://www.icv.org.br/wp-content/uploads/2019/12/2019DeforestationAnalysisBrazilianAmazon-MT.pdf

Cases (#) and clearance (ha) per municipality

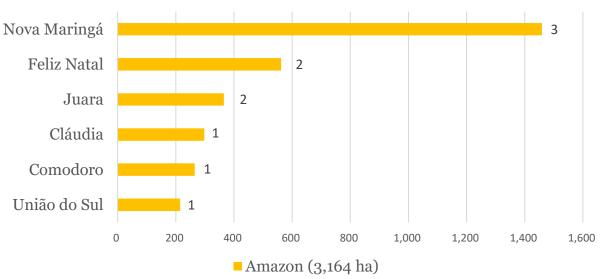


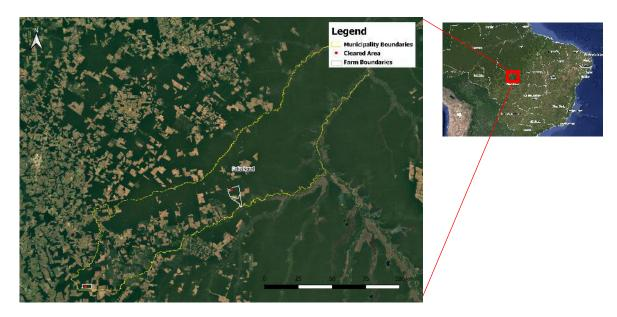
Table of Contents

Amazon Biome - Mato Grosso

1.	Fazenda São Marcos e Fazenda Crismar (Feliz Natal)	4
2.	Fazenda Iporanga - Lotes A1/A2/B2 (Nova Maringá)	6
3 •	Fazenda Estância São José / Uirapuru (Feliz Natal)	9
4.	Fazenda Socreppa (Cláudia)	12
5 •	Fazenda São Pedro I (União do Sul)	14
6.	Fazenda Primavera I, II, III, IV, V and VI (Nova Maringá)	16
7•	Fazenda Nova Guaporé - 12 Lote 1.3 (Comodoro)	18
8.	Fazenda Beira Rio and Beira Rio II (Nova Maringá)	21
9.	Fazenda Nossa Senhora Aparecida - Parte 2 / Fazenda da Riva (Juara)	23
10.	Fazenda 4N da Esperança (Juara)	26

Fazenda São Marcos e Fazenda Crismar (Feliz Natal)

Property Location



Yellow border – boundary of Feliz Natal (Mato Grosso) / White border – boundary of Fazenda São Marcos e Fazenda Crismar / Red dot – location of cleared area

Alert Imagery (before and after clearance)



Source: European Union, contains modified Copernicus Sentinel data 2019, processed with EO Browser



 $Source: European\ Union, contains\ modified\ Copernicus\ Sentinel\ data\ 2019, processed\ with\ EO\ Browser$

Fazenda São Marcos e Fazenda Crismar (Feliz Natal)



Gene	ral Information						
Prope	rty; Registry	Fazenda São Marcos e Fazenda Crismar		9010321023779			
Size (ha); Coordinates	2,553			-12.71200, -55.17340		
Land	Clearance						
Perio	d of clearing	04 Oct 2019 to 17 Jan 2020					
Size (ha); Coordinates	500			-12.71069, -55.18271		
Inside	e Forest Code protected areas	Yes	136	ha inside declare	d Legal Reserve		
Type o	of vegetation	Semidecid	ual Seasonal Forest				
Lega	l Status						
Emba	rgoes	Yes	Destruction of 45	ha of flora			
Envir	onmental fines	Yes	Deforestation in L	egal Reserve	BRL 225,000		
Natur	al Reserves	No	-				
Indige	enous Lands	No	-				
Priori	ty for biodiversity conservation	Very high					
Ownership							
Comp	Company group		No group company identified but companies under similar ownership include Agrícola Grp, Agrícola Matimperere, Ghps, Cap, and Cpma Participações Societarias				
Other	linked properties	Not identified					
Supp	ly Chain						
Main	commodity	Multiple					
Confi	rmed supply chain relation	Yes					
Soy	Main traders in municipality	Amaggi (70	0%), Multigrain (22	:%) and Bunge (89	%)		
	Warehouses within 50 km radius		uses, e.g.: 3 wareho houses owned by L		argill (960,000 MT) 0,000 MT)		
	Supply chain details	-					
Beef	Main traders in municipality	JBS (75%), (2%)	Frigosul (10%), M	inerva (7%), Marf	rig (6%), and others		
	Slaughterhouses sourcing from	3 different beef processors sourced cattle from Feliz Natal in 2019,					
municipality		none owned by beef exporters active in the municipality					
	Supply chain details	-					
Other	supply chain details	Fazenda São Marcos e Crismar supplied timber to several sawmills between December 2019 and February 2020 including Correa e Kobelnik, Serraria e Depósito de Madeiras Navarro, Percilia First Navarro, Joel Navarro and Madeireira Silva					

Brothers Cristiane and Marco Antônio dos Santos Perin self-declared ownership of this farm in the CAR (1). Their father, Antonio José Perin, has an embargoed area of 45 ha located on Fazenda São Marcos' perimeter (2). In 2019, the Public Attorney of Mato Grosso denounced the two brothers, along with 11 other farmers, for their alleged involvement in environmental frauds in the CAR register of Fazenda Soledade in Santa Carmem (MT) (3). The brothers recently founded a soy production company, Agricola Grp Ltda, on October 21, 2019 (4).

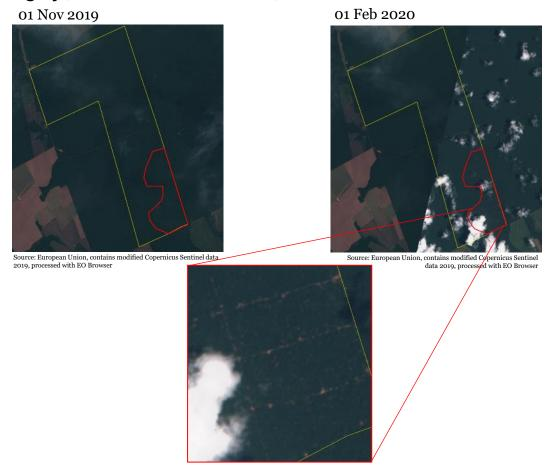
Fazenda São Marcos e Fazenda Crismar supplied timber to several sawmills between December 2019 and February 2020 (5).

- (1) https://monitoramento.sema.mt.gov.br/simcar/tecnico.api/api/Publico/BuscarPdfRecibo/7323
- (2) https://servicos.ibama.gov.br/ctf/publico/areasembargadas/ConsultaPublicaAreasEmbargadas.php
- (3) https://www.pontonacurva.com.br/civel/mais-13-fazendeiros-suspeitos-de-fraudarem-cars-so-alvos-de-inquritos/8553
- (4) https://www.consultasocio.com/q/sa/cristiane-dos-santos-perin
- (5) Undisclosed source

Property Location



Yellow border – boundary of Nova Maringá (Mato Grosso) / White border – boundary of Fazenda Iporanga – Lotes A1/A2/B2 / Red dot – location of cleared area



2. Fazenda Iporanga - Lotes A1/A2/B2 (Nova Maringá)



Gene	eral Information					
Prope	erty; Registry	Fazend	la Iporanga - Lot	es A1/A2/B2	9011721116519	
Size (ha); Coordinates	6,487			-12.19694, -57.19167	
Land	l Clearance					
Perio	d of clearing	01 Nov	2019 to 01 Feb 2	2020		
Size (ha); Coordinates	607			-11.59881, -54.75231	
Inside	e Forest Code protected areas	Yes	607	ha inside decla	red Legal Reserve and APP	
Type o	of vegetation	Ombro	philous Open Fo	rest		
Lega	l Status					
Emba	rgoes	No	-			
Envir	onmental fines	No	-		-	
Natur	al Reserves	No	-			
Indige	enous Lands	No	-			
	ty for biodiversity conservation	Very hi	gh			
	ership					
Comp	oany group	Terra S	anta Agro			
Other	· linked properties	(combination of own and leased land) with properties/production units: Fazenda Iporanga (12,800 ha, Nova Maringã - MT), Guapirama PU (22,562 ha, Diamantino - MT), Mãe Margarida PU (20,453 ha, Santa Rita do Trivelato - MT), Ribeiro do Céu PU (23,304 ha, Nova Mutum - MT), São José PU (27,429 ha, Campo Novo dos Parecis - MT), Sete Placas PU (8,131 ha, Diamantino - MT), Terra Santa PU (32,023 ha, Tabapora - MT) and Parecis PU (4,670 ha leased, Campo Novo dos Parecis - MT)				
Supp	oly Chain					
Main	commodity	Multip	le			
Confi	rmed supply chain relation	Yes				
Soy	Main traders in municipality	ADM (50%), COFCO (9	%) and domest	tic consumption (41%)	
	Warehouses within 50 km radius	4 warel (21,160	_	arehouse owne	d by Agropecuária Brianorte	
	Supply chain details	-				
Beef	Main traders in municipality	JBS (50 (9%)	0%), Marfrig (29	%), Minerva (8	%), Naturafrig (4%) and others	
	Slaughterhouses sourcing from municipality	13 different beef processors sourced cattle from Nova Maringá in 2019, e.g.: 2 owned by JBS (Diamantino - MT and Juara - MT), 1 owned by Marfrig (Tangará da Serra - MT), 1 owned by Minerva (Várzea Grande - MT) and 1 owned by Naturafrig (Barra do Bugres - MT)				
	Supply chain details	-	-		-	
Other	supply chain details	Vanguarda do Brasil supplied cotton and corn to numerous traders in 2014, including Bunge, ADM, and LDC				

2. Fazenda Iporanga - Lotes A1/A2/B2 (Nova Maringá)



Fazenda Iporanga is owned by the company Terra Santa Agro, formerly named Vanguarda do Brasil, headquartered in Nova Mutum (MT). Terra Santa Agro, is a publicly traded agribusiness company involved in soy, corn, and cotton production as well as land acquisition. The company manages a total area of approximately 140,000 hectares (1).

Vanguarda do Brasil remained a subsidiary of Terra Santa Agro until February 2018, when it became part of a joint venture with Maeda S.A. Agroindustrial and Brasil Ecodiesel, changing its name to TS Brasil S.A. (2). Gávea Investimentos is one of the main investors of Terra Santa (7.7 percent) (3). Gávea Investimentos is an investment management firm founded by Arminio Fraga, an eminent Brazilian economist and former president of the Brazilian Central Bank. It has assets under management of approximately USD 2.6 billion as of December 2019 (4).

Vanguarda do Brasil was founded by Otaviano Pivetta, vice-governor of Mato Grosso (2019-2022), state deputy (2007-2010) and mayor of Lucas do Rio Verde for three terms (1997-2000, 2001-2004 and 2013-2016). He was the main shareholder until February 2017, when his 11.99 percent stock was sold (5). In 2018, he was listed among the eight richest politicians of Brazil (6). He also owns Agropecuária Margarida, a farm managing group based in Nova Mutum (MT).

Until 2019, Terra Santa Agro was among the largest debtors in the agribusiness sector. The company had total debts with the Brazilian state of BRL 137 million (7). In addition to grains and cotton production, the company seems to be involved in the timber market. Fazenda Iporanga, the farm under alert, is dedicated to timber extraction (8), but we could not find evidence of current active sale of timber.

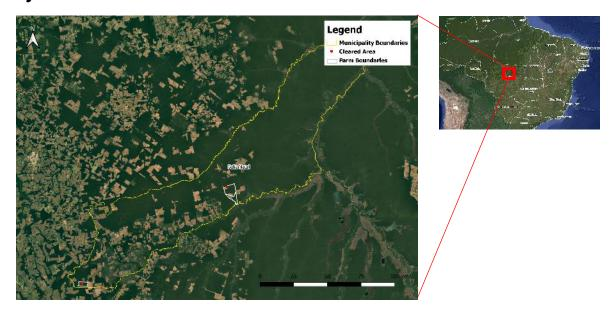
There is evidence of previous corn and cotton supply chain links between Vanguarda do Brasil properties and grain traders such as ADM, Bunge, and LDC in several municipalities (e.g., Diamantino and Nova Mutum) (9).

Vanguarda do Brasil has had an embargo on a farm in Alta Araguaia since 2014 (10).

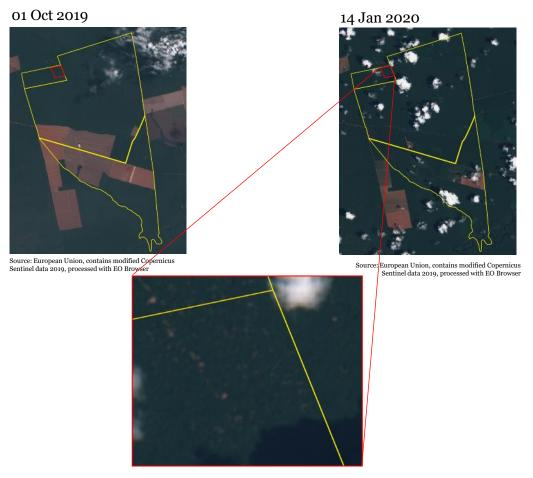
- (1) http://ir.terrasantaagro.com
- $\begin{array}{lll} \textbf{(2)} & \underline{\text{http://www.mzweb.com.br/vanguardaagro/web/download}} & \underline{\text{arquivos.asp?id}} & \underline{\text{arquivo}} = F2F2DA38 F2A2 45F0 9CD8 868F4EAEEE62} \\ \end{array}$
- (3) http://ri.terrasantaagro.com/conteudo pt.asp?idioma=o&conta=28&tipo=40817
- (4) https://www.gaveainvest.com.br/en/empresa
- (5) siteempresas.bovespa.com.br/DWL/FormDetalheDownload.asp?site=C&prot=546810
- (6) https://spotniks.com/estes-sao-os-8-politicos-mais-ricos-do-brasil-e-aqui-esta-origem-de-suas-fortunas/
- (7) https://deolhonosruralistas.com.br/2019/07/02/com-empresas-vinculadas-a-politicos-ruralistas-setor-degraos-deve-r-236-bilhoes-a-uniao/
- (8) http://www.terrasantaagro.com/conteudo_eni.asp?idioma=1&conta=46&tipo=61561&item=13176
- (9) Conab subsidiaries
- (10) Ibama

3. Fazenda Estância São José / Uirapuru (Feliz Natal)

Property Location



Yellow border – boundary of Feliz Natal (Mato Grosso) / White border – boundary of Fazenda Estância São José - Uirapuru / Red dot – location of cleared area



3. Fazenda Estância São José / Uirapuru (Feliz Natal)



Gene	eral Information					
Prope	rty; Registry	Estância Sâ	ío José / Faz	zenda Uirapuru	9013420075364	
Size (l	ha); Coordinates	8,317			-12.07205, -54.16483	
Land	Clearance					
Period	d of clearing	01 Oct 2019	9 to 14 Jan 2	020		
Size (l	ha); Coordinates	62 -12.05274, -				
Inside	e Forest Code protected areas	Yes	62	ha inside declare	ed Legal Reserve	
Type o	of vegetation	Semidecidu	ıal Seasonal	Forest		
Legal	l Status					
Emba	rgoes	No	-			
Envir	onmental fines	No	-		-	
Natur	al Reserves	No	-		-	
Indige	enous Lands	No	-			
Priori	ty for biodiversity conservation	High				
Own	ership					
Comp	any group	Agropecuária Benvinda. Other linked companies include Campo Verde Trading, Uirapuru Comercio de Lascas, and Agropecuária União				
Other	linked properties	4 other properties totaling 16,760 ha, all in Feliz Natal - MT: Fazenda São Francisco (9,600 ha), Fazenda Cristal (3,880 ha), Fazenda União (2,920 ha) and Fazenda São José (360 ha)				
Supp	oly Chain					
Main	commodity	Multiple				
Confi	rmed supply chain relation	Yes				
Soy	Main traders in municipality		6), Cutrale (onsumption		%), others (7%) and	
	Warehouses within 50 km radius	6 warehouses, e.g.: 1 warehouse inside the property owned by Flávio Turquino (6,000 MT)				
	Supply chain details			•	Natal Armazens Gerais ndustrial in 2019	
Beef	Main traders in municipality	JBS (75%) Frigosul (10%) Minerya (7%) Marfrig (6%) and				
	Slaughterhouses sourcing	3 different beef processors sourced cattle from Feliz Natal in				
	from municipality	2019, none owned by beef exporters active in the municipality				
	Supply chain details	-				
Other	supply chain details	Uirapuru Comércio de Lascas (similar ownership) sold timber to Rama Madeiras, who indirectly supplies the US retailer Lumber Liquidators through Triângulo Pisos e Painéis				

3. Fazenda Estância São José / Uirapuru (Feliz Natal)

Amazon biome

Estância São José is part of a cluster of farms named Fazenda Uirapuru in Feliz Natal, bordering the Xingu Indigenous Park. The farms belong to Flávio Braile Turquino and his family (1). He is the director of Campo Verde Trading BV, an agribusiness joint venture headquartered in Amsterdam (2). In 2013, he was chosen to coordinate the Department of Inspection of Products with Animal Origin (DIPOA) within the Ministry of Agriculture, but he stayed in the position for only one month (3). Turquino reportedly refused to take part in a corruption scheme coordinated by JBS directors, investigated under Operação Lava-Jato (4). In 2007, he was investigated with 47 other landowners for allegedly being involved with illegal logging inside the Xingu Indigenous Park in Mato Grosso (5).

Fazenda Uirapuru has a state registration for timber activities, forest plantation, cattle, as well as soy, corn, and rice cultivation (6). The farm is declared in the CAR under Agropecuária Benvinda, owned by the Turquino family (7).

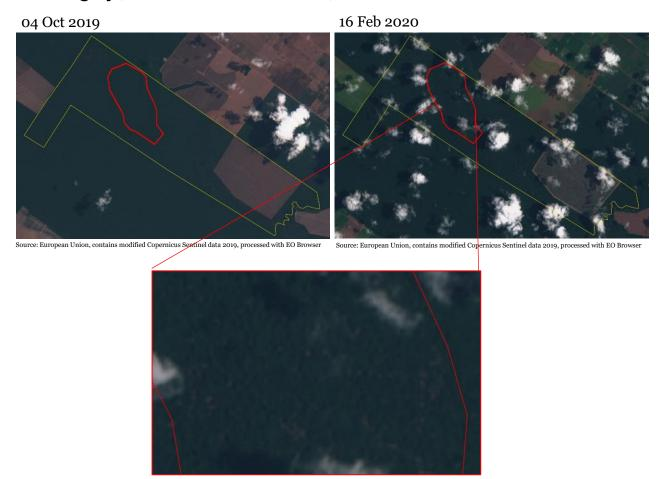
The Turquino family's land is valued at about USD 18.5 million (8), and Turquino owns a warehouse inside the property with a capacity of 6,000 MT (9). Fazenda Uirapuru supplied soy to Feliz Natal Armazens Gerais Ltda Epp and C.Vale - Cooperativa Agroindustrial in 2019. Uirapuru Comercio de Lascas, a timber trade company headquartered at Fazenda Uirapuru, sold timber to Rama Madeiras Ltda, which indirectly supplies the US retailer Lumber Liquidators through Triangulo Pisos E Paineis Ltda (10).

- (1) https://www.sefaz.mt.gov.br/cadastro/emissaocartao/emissaocartaocontribuinteacessodireto
- (2) https://www2.senado.leg.br/bdsf/bitstream/handle/id/531254/noticia.html?sequence=1&isAllowed=y
- (3) https://www.canalrural.com.br/noticias/flavio-braile-turquino-sai-fiscal-ira-comandar-dipoa-26880/
- (4) https://oglobo.globo.com/brasil/citado-como-unico-recusar-esquema-na-lava-jato-teve-passagem-meteoricana-agricultura-20955936
- (5) https://www.sonoticias.com.br/geral/justica-divulga-lista-de-47-prisoes-da-operacao-contra-extracao-ilegal-
- (6) https://www.sefaz.mt.gov.br/cadastro/emissaocartao/emissaocartaocontribuinteacessodireto
- (7) https://monitoramento.sema.mt.gov.br/simcar/tecnico.api/api/Publico/BuscarPdfRecibo/7136
- (8) https://www.americasquarterly.org/content/brazils-farmers-are-ready-boom-will-government-let-it-happen
- (9) Sicarm
- (10) Undisclosed sources

Property Location



Yellow border - boundary of Cláudia (Mato Grosso) / White border - boundary of Fazenda Socreppa / Red dot – location of cleared area



4. Fazenda Socreppa (Cláudia)

~					•	
	ral Information					
	rty; Registry	Fazenda So	creppa		9012451039777	
	ha); Coordinates	2,258			-11.31157, -54.95465	
	Clearance					
	d of clearing	04 Oct 201	9 to 16 Feb 2	020		
Size (l	ha); Coordinates	298			-11.30033, -54.96558	
	e Forest Code protected areas	Yes			e declared Legal Reserve	
Type o	of vegetation	Semidecidu	ıal Seasonal	Forest		
Legal	l Status					
Emba	rgoes	No	-			
Enviro	onmental fines	No	-		-	
Natur	al Reserves	No	-			
Indige	enous Lands	No	-			
Priori	ty for biodiversity conservation	Very high				
Owne	ership					
Comp	any group	Not identif	ied			
Other	linked properties	6 other properties totaling at least 3,838 ha, all in Cláudia - MT: Fazenda Chácara Kurten (23 ha), Fazenda Santa Ana (ha unknown), Fazenda Berticelli (ha unknown), Fazenda Palmeirinha / Perímetro (1,526 ha), Fazenda Santa Maria (1,831 ha), and Fazenda ABC Lotes 11, 12, 15 and 16 (485 ha)				
Supp	ly Chain					
Main	commodity	Multiple				
Confi	rmed supply chain relation	Yes				
Soy	Main traders in municipality	COFCO (41	%), Sodruge:	stvo (38%	%), Cargill (10%), ADM	
	Warehouses within 50 km radius	-	IT) and 2 wa		owned by Cargill owned by COFCO	
	Supply chain details	-				
Beef	Main traders in municipality	JBS (56%), (6%)	Marfrig (329	%), CP Co	omercial (6%) and others	
Slaughterhouses sourcing from municipality		6 different beef processors sourced cattle from Cláudia in 2019, e.g.: 2 owned by JBS (Diamantino - MT and Juara - MT) and 2 owned by Vale Grande (Matupá - MT and Nova Canaã do Norte - MT)				
	Supply chain details	-				
Other	supply chain details	Fazenda So	creppa supp	lied timbe	er to several sawmills	


Fazenda Socreppa is not registered in the CAR (1) and therefore does not comply with the Forest Code (coordinates of the property in the CAR Mato Grosso website: -54:57:44, -11:18:16). While the farm is registered under Luiz Socreppa in the older land registration system (SNCI), currently Altamir Kurten holds a state permit to develop timber extraction activities on this property (2). From December 2019 to February 2020, he sold timber from Fazenda Socreppa to several sawmills (3). Altamir Kurten is currently the mayor of Cláudia (4), and he owns several other properties in the municipality, including Fazenda Chácara Kurten (soy), Fazenda Santa Ana (soy and rice), and Fazenda Berticelli (timber extraction) (5).

- (1) https://monitoramento.sema.mt.gov.br/simcar/tecnico.app/publico/car
- (2) Prorrogação da Autorização para Exploração Florestal-PMFS
- (3) Undisclosed source
- (4) https://portal.claudia.mt.gov.br/tag/prefeito-altamir-kurten
- (5) https://sigef.incra.gov.br/consultar/parcelas

Property Location



Yellow border - boundary of União do Sul (Mato Grosso) / White border - boundary of Fazenda São Pedro I / Red dot - location of cleared area



5. Fazenda São Pedro I

(União do Sul)

Amazon biome

Gene	ral Information				
Prope:	rty; Registry	Fazenda Sã	ío Pedro I		9010322846450
Size (l	ha); Coordinates	6,331		-1	1.57055, -54.63372
Land	Clearance				
Period	d of clearing	04 Oct to 0	08 Dec 2019		
Size (l	ha); Coordinates	215		-1	1.62329, -54.59740
Inside	e Forest Code protected areas	Yes	215	ha inside declared Lega	l Reserve
Type o	of vegetation	Semidecidu	ual Seasonal Fore	st	
Legal	l Status				
Emba	rgoes	No	-		
Enviro	onmental fines	Yes		e (2017); sale of timber f legal origin (2012)	BRL 195,000 / BRL 13,500
Natur	al Reserves	No	-		
Indige	enous Lands	No	-		
Priori	ty for biodiversity	High			
Owne	ership				
Comp	any group	Not identif	ïed		
Other	linked properties	in Sanandu	ıva - RS, Fazenda	,566 ha: Fazenda Tres F Boa União (3,669 ha) ii in Coronel Domingos S	n Caarapó - MS,
Supp	ly Chain				
Main	commodity	Soy			
Confi	rmed supply chain relation	Yes			
Soy	Main traders in municipality	Amaggi (70	0%), Multigrain (2	22%) and Bunge (8%)	
	Warehouses within 50 km	29 warehoi	uses, e.g.: 1 wareh	ouse owned by Cargill ((720,000 MT) and
	radius	3 warehouses owned by COFCO (148,000 MT)			
	Supply chain details	Fazenda Sã	io Pedro I sold so	y to Cofco in 2019	
Beef	Main traders in municipality	JBS (76%),	Marfrig (22%) ar	nd others (12%)	
	Slaughterhouses sourcing from municipality	-	•	ourced cattle from Unia r - MT and Diamantino	* * * * * * * * * * * * * * * * * * * *
	Supply chain details	Linked property Fazenda Boa União (Juti - MS) indirectly supplied JBS in Naviraí - MT in 2018			
Other	supply chain details	Fazenda São Pedro I supplied timber to several local sawmills in Mato Grosso in 2019			

Fazenda São Pedro I is registered to have activities in timber extraction as well as soy, corn, and rice cultivation. This farm supplied soy to COFCO International Brasil S.A. in 2019 and timber to several local sawmills in Mato Grosso in 2019 (1). Although the owner of the farm died in a car accident in 2015 (2), the property is still registered under the name of the deceased owner, and the family owns multiple properties in Mato Grosso (3). With a self-declared property size of 7,020 ha in the CAR (4), the farm was declared to be larger than the registered area of 6,254 ha in the official SIGEF system (5).


This farm received two environmental fines: one for the illegal use of fire on 189 ha in 2017, and one for the sale of timber without proof of legal origin (6). In 2017, the Prosecutors Office issued a lawsuit linked to environmental pollution against the owner, but the case was dismissed due to his death (7). In the past, the owner and his son appeared in a list of debtors with the Brazilian state who donated to political campaigns, with accrued debts of BRL 4.29 million (8, 9).

- (1) Undisclosed sources
- (2) https://www.diariodoscampos.com.br/noticia/acidente-com-veiculo-de-pg-provoca-quatro-mortes
- (3)https://www.jusbrasil.com.br/diarios/105584243/djms-03-12-2015-pg-316
- https://monitoramento.sema.mt.gov.br/simcar/tecnico.app/publico/mapa (4)
- https://sigef.incra.gov.br/consultar/parcelas/?termo=&pesquisa_avancada=True&cpf_cnpj=&proprietario=armando+broch&cns=&m atricula=&codigo=&protocolo=&credenciado=&vertice=&sncr=
- $\underline{https://servicos.ibama.gov.br/ctf/publico/areasembargadas/ConsultaPublicaAreasEmbargadas.php}$
- (7) Lawsuit 2891-09.2017.811.0101, consulted at http://servicos.tjmt.jus.br/processos/comarcas/listaProcesso.aspx
- (8) https://multimidia.gazetadopovo.com.br/media/info/2017/201709/devedores-da-uniao-doaram-a-deputados.pdf
- (9) http://meucongressonacional.com/eleicoes2014/empresa/KWIWXIIXIKJ

Property Location



Yellow border - boundary of Nova Maringá (Mato Grosso) / White border - boundary of Fazenda Primavera I, II, III, IV, V and VI / Red dot - location of cleared area



6. Fazenda Primavera I, II, III, IV, V and VI (Nova Maringá)

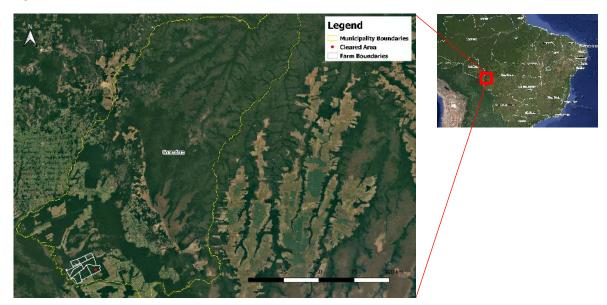
Gene	ral Information						
	perty; Registry Fazenda Primavera I, II, III, IV, V and VI -						
	na); Coordinates	5,004	11114 (014 1, 11, 11	-12.94199, -57.22863			
	Clearance	5,004		12.771777 77.22003			
	l of clearing	04 Oct 2019	9 to 01 Feb 2020)			
	na); Coordinates	659					
•	Forest Code protected areas	Yes	650	ha inside declared Legal Reserve			
	of vegetation		ous Open Fores	<u> </u>			
	Status	omeropini	ous open rese				
Embai		No	_				
	onmental fines	No	-	L			
	al Reserves	No	-				
	enous Lands	No	-				
	ty for biodiversity conservation						
	ership	, or y might					
	any group	Not identif	ied				
	linked properties	7 other properties totaling 2,790 ha, all in Nova Maringá - MT: Fazenda Primavera VII to XIII					
Supp	ly Chain		,				
	commodity	Soy					
Confir	med supply chain relation	Yes					
Soy	Main traders in municipality	ADM (50%), COFCO (9%)	and domestic consumption (41%)			
	Warehouses within 50 km radius	17 warehou	ises, e.g.: 2 ware	houses owned by COFCO (38,000 MT)			
	Supply chain details	One of the claiming owners has an active state registration for soy cultivation at Fazenda Reunidas Primavera, and supplied soy and corn to Bunge and Cooami in 2018 and 2019					
Beef	Main traders in municipality	JBS (50%),	Marfrig (29%),	Minerva (8%), Naturafrig (4%) and others (9%)			
13 different beef processors sourced cattle from Nova Maringá in 2 e.g.: 2 owned by JBS (Diamantino - MT and Juara - MT), 1 owned by Marfrig (Tangará da Serra - MT), 1 owned by Minerva (Várzea Grar MT) and 1 owned by Naturafrig (Barra do Bugres - MT)				nantino - MT and Juara - MT), 1 owned by - MT), 1 owned by Minerva (Várzea Grande -			
	Supply chain details	Fazenda Ba	ılsas directly su	oplied cattle to Sítio Sossêgo (Diamantino - MT)			
Other	supply chain details	-					

The 659 ha of deforestation falls in an area with two overlapping CAR registrations. The larger CARregistered property is declared by Altevir José Martelli (1), who has a state registration for soy cultivation at Fazenda Reunidas Primavera. He supplied soy and corn from the farm under alert to Bunge and Cooami in 2018 and 2019 (2). (His relative Marcia Maria Pereira da Silva Martelli also has a state permit for soy production on Fazenda Reunidas Primavera.) The other person claiming ownership is José Napoleão de Oliveira (3), who is involved in cattle raising activities in the area. Both self-declared owners are involved in a long-term land dispute. In 2004, José Napoleão filed a lawsuit claiming Altevir invaded an area of 2,700 hectares belonging to him; José Napoleão intended to plant soy on this land (4). In recent years, the court decided in his favor, but Altevir appealed the case to the Superior Tribunal de Justiça (5). The case is still pending.


- (1) https://monitoramento.sema.mt.gov.br/simcar/tecnico.api/api/Publico/BuscarPdfRecibo/67204
- (2) Undisclosed source
- (3) https://monitoramento.sema.mt.gov.br/simcar/tecnico.api/api/Publico/BuscarPdfRecibo/88274
- (4) Lawsuit 372-28.2004.811.0033
- (5) stj.jus.br nº 1756545

7. Fazenda Nova Guaporé - 12 Lote 1.3 (Comodoro)

Property Location



Yellow border - boundary of Comodoro (Mato Grosso) / White border - boundary of Fazenda Nova Guaporé - 12 Lote 1.3 / Red dot - location of cleared area



7. Fazenda Nova Guaporé - 12 Lote 1.3 (Comodoro)

Gene	eral Information					
Prope	rty; Registry	Fazenda No	ova Guaporé - 12 Lo	9510804423215		
Size (ha); Coordinates	29,536			-13.97135, -60.23253	
Land	l Clearance					
Perio	d of clearing	25 Oct 2019 to 17 Feb 2020				
Size (ha); Coordinates	265	265 -13.94856, -60.			
Inside	e Forest Code protected areas	Yes	265	ha inside d	leclared Legal Reserve	
Type o	of vegetation	Lowland Se	emi Deciduous Seas	onal Fores	t	
Lega	l Status					
Emba		No	-			
Envir	onmental fines	No	-		-	
Natur	al Reserves	No	-			
Indige	enous Lands	No	-			
Priori	ty for biodiversity conservation	Very high				
Own	ership					
Comp	any group	Nova Guap	oré Agrícola			
Other linked properties		9 other properties totaling 21,012 ha, all in Comodoro - MT under the name of Fazenda Guaporé; 1 property in Porto Esperidião - MT (Fazenda Ouro Verde, ha unknown)				
	Supply Chain					
Supp	oly Chain	T .	111 (Tuberrau Gur	o verde, na	unkilowil)	
	oly Chain commodity	Multiple	111 (1 4201144 0 41	o verue, na	umino wii)	
Main			1.12 (1 abonat o al	o verde, na	umicii o wii y	
Main	commodity	Multiple Yes Cargill (379	%), ADM (14%), Am onsumption (41%)			
Main Confi	commodity rmed supply chain relation	Multiple Yes Cargill (379 domestic co	%), ADM (14%), Am onsumption (41%) ses, e.g.: 1 warehous	aggi (3%),		
Main Confi	commodity rmed supply chain relation Main traders in municipality Warehouses within 50 km	Multiple Yes Cargill (379 domestic co	%), ADM (14%), Am onsumption (41%) ses, e.g.: 1 warehous	aggi (3%),	others (5%) and	
Main Confi	commodity rmed supply chain relation Main traders in municipality Warehouses within 50 km radius	Multiple Yes Cargill (379 domestic co 6 warehous Zanella (360	%), ADM (14%), Am onsumption (41%) ses, e.g.: 1 warehous	aggi (3%), se owned by	others (5%) and y Valdemar Mansueto	
Main Confin Soy	commodity rmed supply chain relation Main traders in municipality Warehouses within 50 km radius Supply chain details	Multiple Yes Cargill (379 domestic co 6 warehous Zanella (360 - JBS (65%), 9 different 2019, e.g.: 6 do Parecis Pontes e La (Pontes e L MT), and 1	%), ADM (14%), Amonsumption (41%) ses, e.g.: 1 warehous ,000 MT) Minerva (18%), Mabeef processors sou 5 owned by JBS (Ba - MT, Diamantino - acerda - MT, Várzea acerda - MT), 1 own owned by Naturafr	aggi (3%), ae owned by arfrig (9%) arced cattle rra do Bugi MT, Miras Grande - M ned by Mindig (Barra do	others (5%) and y Valdemar Mansueto and others (8%) from Comodoro in res - MT, Campo Novo sol d'Oeste - MT, MT), 1 owned by Marfrig erva (Mirassol d'Oeste - o Bugres - MT)	
Main Confin Soy	commodity rmed supply chain relation Main traders in municipality Warehouses within 50 km radius Supply chain details Main traders in municipality Slaughterhouses sourcing	Multiple Yes Cargill (379 domestic co 6 warehous Zanella (360 - JBS (65%), 9 different 2019, e.g.: 6 do Parecis Pontes e La (Pontes e L MT), and 1 Fazenda No MT in 2019	%), ADM (14%), Amonsumption (41%) ses, e.g.: 1 warehouse, 2000 MT) Minerva (18%), Mabeef processors soute owned by JBS (Barranderda - MT, Várzea acerda - MT), 1 ownowned by Naturafrova Guaporé indirecto, JBS in Pontes E LDa Serra – MT in 2	aggi (3%), on the second of the second cattle of th	others (5%) and y Valdemar Mansueto and others (8%) from Comodoro in res - MT, Campo Novo sol d'Oeste - MT, MT), 1 owned by Marfrig erva (Mirassol d'Oeste -	

7. Fazenda Nova Guaporé - 12 Lote 1.3 (Comodoro)

Fazenda Nova Guaporé - 12 Lote 1.3 is self-declared by Nova Guaporé Agrícola Ltda in the CAR (1). The company produces soy, rice, and cotton, and is involved in both cattle raising and logging activities (2). One of its main owners, Walter Faria, is a well-known Brazilian businessman. He also owns Grupo Petropolis, one of the largest beer companies in Brazil (3). In total, he is associated with 191 companies in Brazil and has an estimated net worth of BRL 144 billion (4). Faria was investigated and arrested as part of the Lava Jato investigation (5), and he is also under investigation for money laundering connected to cattle purchases and sales between 2003 and 2015 (6).

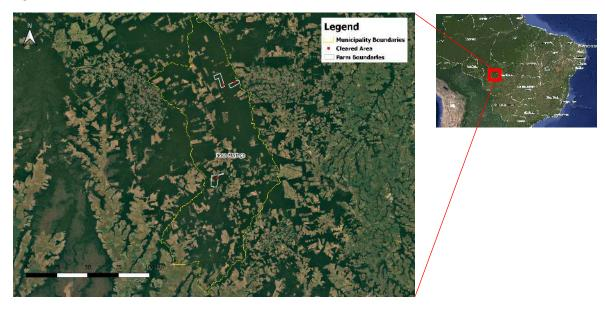
Within SIGEF, Fazenda Guaporé — including nine parcels totalling 21,012 ha — is registered under Zuquetti e Marzola Participacoes e Representacoes Ltda (7), which is owned by Walter Faria and Giulia Faria (8).

Fazenda Nova Guaporé moved cattle to Fazenda Rafaela (owned by a Maggi family member), which supplied JBS in Diamantino in 2019, JBS in Pontes E Lacerda in 2018, and Marfrig in Tangará Da Serra in 2019.


- (1) https://monitoramento.sema.mt.gov.br/simcar/tecnico.app/publico/car
- (2) http://cnpj.info/30315206000171
- (3) https://pt.wikipedia.org/wiki/Walter Faria
- (4) https://www.vercnpj.com/nome/walter-faria?page=4
- (5) https://www.poder360.com.br/lava-jato/justica-impoe-fianca-de-r-40-milhoes-para-soltar-dono-do-grupopetropolis
- (6) https://deolhonosruralistas.com.br/2018/09/12/rio-picciani-e-sua-familia-de-pecuaristas-reina-no-estadodos-ruralistas-sem-terra/
- (7) https://sigef.incra.gov.br/consultar/parcelas/?termo=&pesquisa_avancada=True&cpf_cnpj=&proprietario= &cns=&matricula=&codigo=&protocolo=&credenciado=&vertice=&sncr=9510804423215
- (8) https://consultacnpj.com/cnpj/zuquetti-e-marzola-participacoes-e-representacoes-ltda-08333512000181

8. Fazenda Beira Rio and Beira Rio II (Nova Maringá)

Property Location



Yellow border - boundary of Nova Maringá (Mato Grosso) / White border - boundary of Fazenda Beira Rio and Beira Rio II / Red dot - location of cleared area



8. Fazenda Beira Rio and Beira Rio II

(Nova Maringá)



General Information						
Property; Registry	Fazenda Be	eira Rio and Beira Rio Il	9011721030479			
Size (ha); Coordinates	1,339		-12.22856, -57.08467			
Land Clearance						
Period of clearing	26 Nov 201	9 to 01 Feb 2020				
Size (ha); Coordinates	193		-12.21522, -57.08137			
Inside Forest Code protected areas	Yes	193	ha inside declared Legal Reserve			
Type of vegetation	Ombrophil	ous Open Forest				
Legal Status						
Embargoes	No	-				
Environmental fines	No	-	-			
Natural Reserves	No	-				
Indigenous Lands	No	-				
Priority for biodiversity conservation	Very high	Very high				
Ownership						
Company group	Agropecuária Lobetos					
Other linked properties	Not identified					
Supply Chain						
Main commodity	Multiple					
Confirmed supply chain relation	No					
Soy Main traders in municipality	ADM (50%), COFCO (9%) and dor	nestic consumption (41%)			
Warehouses within 50 km radius	10 warehou Cia (44,455	ıses, e.g.: 4 warehouses ; MT)	owned by W. Pastro e			
Supply chain details	-					
Beef Main traders in municipality	JBS (50%), others (9%)		a (8%), Naturafrig (4%) and			
Slaughterhouses sourcing from municipality	13 different beef processors sourced cattle from Nova Maringá in 2019, e.g.: 2 owned by JBS (Diamantino - MT and Juara - MT), 1 owned by Marfrig (Tangará da Serra - MT), 1 owned by Minerva (Várzea Grande - MT) and 1 owned by Naturafrig (Barra do Bugres - MT)					
Supply chain details	-					
Other supply chain details	-					

The current deforestation in this farm is likely linked to logging, since the owners of Agropecuária Lobetos Ltda have investments in several timber companies, including Madeireira Martins, Madeireira São Paulo and NF Industria e Comércio de Cavacos (1, 2). Once the forest is logged, soy production will likely follow, since the principle economic activity of Agropecuário Lobetos Ltda is soy cultivation (3), next to rice and wheat production. Recently, one of the company's owners requested a state registry for soy cultivation in his farm Fazenda Nossa Senhora Aparecida I in Nova Maringá. We could not verify whether this is the same farm as the farm under alert, Fazenda Beira Rio I and II (farms sometimes have distinct names in different registration systems). Both father and son who own Agropecuária Lobetos Ltda are linked to multiple environmental crimes, including flora destruction and falsification of public documents (4,5,6).

- http://www.sociosbrasil.com/nome/ailton-orlando-serra
- (2) https://www.consultasocio.com/q/sa/nilton-orlando-serra
- https://www.consultascnpj.com/agropecuaria-lobetos-ltda/24754070000101
- https://www.mpmt.mp.br/transparencia/includes/simpweb-det-view.php?action=consultar&protocolo=000623-086/2016
- https://www.iomat.mt.gov.br/apifront/portal/edicoes/publicacoes_ver_conteudo/760791
- https://edj.trf1.jus.br/edj/bitstream/handle/123/19121/Cadernos_JUD_MT_2019-07-24_XI_136.pdf?sequence=1&isAllowed=y

9. Fazenda Nossa Senhora Aparecida - Parte 2 Amazon / Fazenda da Riva (Juara) biome

Property Location



Yellow border - boundary of Juara (Mato Grosso) / White border - boundary of Fazenda Nossa Senhora Aparecida – Parte 2 – Fazenda da Riva / Red dot – location of cleared area



9. Fazenda Nossa Senhora Aparecida - Parte 2 Amazon / Fazenda da Riva (Juara) biome

General Information	•			
Property; Registry	Fazenda Nossa Senhora Ap 2 / Fazenda da Riva		oarecida - Parte	9013930001675
Size (ha); Coordinates	2,428			-11.82546, -57.94155
Land Clearance				
Period of clearing	01 Nov 201	9 to 30 Jan 202	0	
Size (ha); Coordinates	72			-11.8215957.94047
Inside Forest Code protected areas	Yes	72	ha inside decla	red Legal Reserve
Type of vegetation	Ombrophil	ous Open Fores	t	
Legal Status				
Embargoes	Yes	Part of farm en	nbargoed since :	2015
Environmental fines	Yes	Illegal deforest in Legal Reserv one fine in 201		BRL 570,300 (2015)
Natural Reserves	No	-		
Indigenous Lands	No	-		
Priority for biodiversity conservation	Extremely	high		
Ownership				
Company group		Riva Participaç		
Other linked properties	Nossa Senl Sertanejo (other properties totalling at least 14,736 ha. In Juara - MT: Fazenda ossa Senhora Aparecida - Part 1 (7,587 ha) and Fazenda Recanto ertanejo (4,223 ha). In Porto dos Gaúchos - MT: Fazenda Piracucu I ,926 ha). In Tabaporã - MT: Fazenda Nossa Senhora Aparecida II (ha nknown)		
Supply Chain				
Main commodity	Unknown			
Confirmed supply chain relation	No			
Soy Main traders in municipality	ADM (55%) and domestic	Consumption (4	45%)
Warehouses within 50 km radius		ses, e.g.: 2 warel ria (494,120 MT	houses owned b	y Cortese
Supply chain details	-			
Beef Main traders in municipality	JBS (56%),	Marfrig (25%),	Minerva (8%) a	and others (11%)
Slaughterhouses sourcing from municipality	20 different beef processors sourced cattle from Juara in 2019, e.g.: 3 owned by JBS (Diamantino - MT, Juara - MT and Juina - MT), 1 owned by Marfrig (Tangará da Serra - MT) and 1 owned by Minerva (Várzea Grande - MT)			
Supply chain details				ilar ownership) in Tabaporã - o in turn supplied many other
Other supply chain details	-			

9. Fazenda Nossa Senhora Aparecida - Parte 2 Amazon / Fazenda da Riva (Juara) biome

We detected 223 ha of deforestation on Fazenda Nossa Senhora Aparecida in March 2019, bringing the total clearing of native vegetation to 295 ha between March 2019 and February 2020.

Information from a real estate website indicates that (deceased) Espólio de Alvaro Coelho sold the property to José Carlos Cândido more than one year ago (1). This seems to be confirmed in the CAR, where Cândido self-declared Fazenda Nossa Senhora Aparecida under his name in January 2020 (2). Cândido was fined by SEMA-MT, the state level environmental authority, in December 2018. The GPS coordinates of the fine match the perimeter of Fazenda Nossa Senhora Aparecida (3). Fazenda Nossa Senhora Aparecida was featured several times in the lists of embargoed areas from the Secretariat of Environment of Mato Grosso (4-7).

While the farm is named "Fazenda da Riva" in the previously mentioned real estate advertisement (1), the accompanying photos point to similar geospatial limits of Fazenda Nossa Senhora Aparecida. Fazenda da Riva is linked to the company Fazenda da Riva Participações Ltda, which is a holding company controlled by the relatives of the deceased Alvaro Coelho (8).

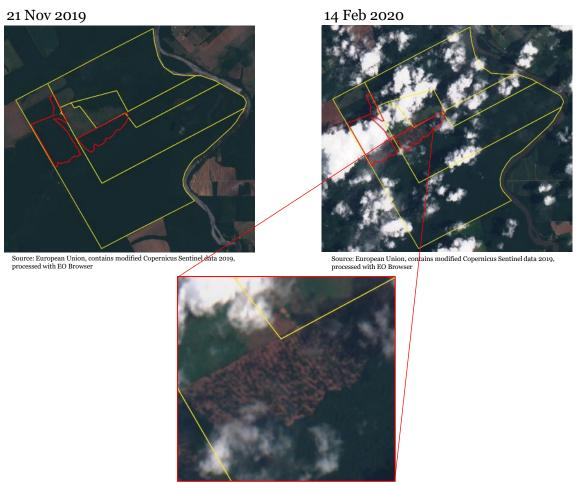
José Carlos Cândido also recently cleared 40 ha in his farm Fazenda N'Arinos in Juara. He is involved in cattle ranching on Fazenda Nossa Senhora Aparecida II in Tabaporã. We could not confirm whether this is the same farm as the farm under alert, since the municipalities do not match.

- (1) https://www.imovelweb.com.br/propriedades/leilao-de-fazenda-7.570-ha-juara-mt-2932053413.html
- (2) https://monitoramento.sema.mt.gov.br/simcar/tecnico.app/publico/car
- (3) https://www.iomat.mt.gov.br/portal/visualizacoes/pdf/15491/#/p:46/e:15491
- (4) www.rdnews.com.br/download.php?id=62136
- (5) https://www.jusbrasil.com.br/diarios/7322841/pg-37-diario-oficial-do-estado-do-mato-grosso-doemt-de-25-03-2010
- (6) https://www.jusbrasil.com.br/diarios/206691267/doemt-31-08-2018-pg-48
- (7) https://www.jusbrasil.com.br/diarios/152175213/doemt-03-07-2017-pg-81
- (8) http://cnpj.info/Fazenda-da-Riva-Participacoes-Ltda

Property Location



Yellow border - boundary of Juara (Mato Grosso) / White border - boundary of Fazenda 4N da Esperança / Red dot - location of cleared area



10. Fazenda 4N da Esperança (Juara)



Gene	eral Information					
	rty; Registry	Fazenda 4N	V da Esperança		9010401052010	
	ha); Coordinates	1,075	T s s s		-11.63602, -57.42326	
	l Clearance	, , ,			0 7 07 1 0	
Perio	d of clearing	21 Nov 201	9 to 14 Feb 2020			
Size (ha); Coordinates	293			-11.63968, -57.44360	
Inside	e Forest Code protected areas	Yes	99	ha inside declared	Legal Reserve	
Type	of vegetation	Ombrophil	ous Open Forest			
Lega	l Status					
Emba	rgoes	No	-			
Envir	onmental fines	No	-		-	
Natur	al Reserves	No	-			
Indige	enous Lands	No	-			
Priori	ty for biodiversity conservation	Extremely	high			
Own	ership					
Comp	oany group	Acrivale - A	Associação dos Cri	adores do Vale do A	Arinos	
Other	linked properties	Norte - MT: Fazenda Sete Irmãos (ha unknown), Fazenda Sete Irmãos I (ha unknown), and Fazenda Noslen Bonfim Junyor (ha unknown). In Juara - MT: Fazenda 4N da Esperança (2,776 ha) and Fazenda 4N da Esperança Parte 1 (926 ha), 2 (1,493 ha) and 3 (357 ha)				
Supp	oly Chain					
	commodity	Beef and S	оу			
Confi	rmed supply chain relation	Yes				
Soy	Main traders in municipality			onsumption (45%)		
	Warehouses within 50 km radius	9 warehous (45,839 M		uses owned by Sipa	al Indústria e Comércio	
	Supply chain details	Fazenda Sete Irmãos (similar ownership) in Novo Horizonte do Norte - MT supplied soy to Agrocat Distribuidora De Insumos Agricolas Ltda and Mocellin Agrocomercio De Insumos Ltda in 2019, and to Cereali Agronegocios Eireli in 2018				
Beef	Main traders in municipality			Iinerva (8%) and ot	hers (11%)	
Slaughterhouses sourcing from municipality 20 different beef proby JBS (Diamantino				ıara - MT and Juina 1 owned by Minerv	u Juara in 2019, e.g.: 3 owned a - MT), 1 owned by Marfrig va (Várzea Grande - MT)	
	Supply chain details				S (Juara - MT), through vo Horizonte do Norte - MT	
Other	supply chain details	-				

The owner of this farm is involved in both soy and cattle production. He is also President of Acrivale, a cattle breeder's association (1, 2). Fazenda 4N da Esperança indirectly supplied JBS through Fazenda Sete Irmãos (similar ownership) in 2019. Since the owner of Fazenda 4N da Esperança and the family members that selfdeclared ownership in the CAR have no active state permits to produce or trade on Fazenda 4N da Esperança, it is likely that the farm is used for cattle fattening and the cattle is then transferred to Fazenda Sete Irmãos. The latter farm also has an active permit for soy production and supplied soy to Agrocat Distribuidora de Insumos Agrícolas Ltda and Mocellin Agrocomércio de Insumos in 2019 and to Cereali Agronegocios in 2018. While one of the linked family members owning part of Fazenda 4N da Esperança obtained authorization for controlled burning inside Fazenda 4N da Esperança with a permit valid until November 2019 (3), the current deforestation alert falls outside this authorized area.

- https://www.showdenoticias.com.br/noticia/juara-e-regiao/com-22-votos-a-favor-e-nenhum-contra-junior-bonfim-eleitopresidente-da-acrivale-para-o-binio-20192020
- http://www.portaldoarinos.com.br/noticias/conteudo/presidente-da-acrivale-o-pecuarista-junior-bonfim-e-um-dos-investidoresdo-vale-do-arinos/40802
- (3) Undisclosed source



Deforestation and land clearance - Any land use change already classified as loss of native vegetation by deforestation alert systems

Agrarian conflicts - Include conflicts on land tenure, for natural resources (water, forests), slave labor, other crimes, and human right issues

Embargoed areas - Areas where any kind of activity is suspended or not authorized by the Federal Environmental Agency (IBAMA) due to environmental degradation or irregularity

Environmental fines - List of environmental infractions that resulted in fines addressed to the owner of the property where the crimes were found

Forest Code protected areas - Areas defined by the Brazilian Forest Code that have mandatory conservation status in private properties. *Legal Reserves* [80% (Amazonia biome), 35% (Cerrado biome inside Legal Amazon), 20% other areas] and *Permanent Preservation Areas* (*APP*) linked to water and soil conservation (close to river bases, wetlands, slopes, and high hills). The Legal Reserve and APP areas considered in this report are those self-declared within the Environmental Register System "Cadastro Ambiental Rural – CAR". In some cases, the CAR was also used to find information on ownership because even if it is a self-declared document, sometimes, it provides the most recent information on the probable ownership of a property.

Illegal deforestation - Any deforestation event happening without an authorization of the state or federal environmental agency or those that are inside a Legal Reserve or a Permanent Preservation Area (APP)

Natural Reserves - Officially recognized Natural Reserves areas according to the National System of Natural Reserves (SNUC – Sistema Nacional de Unidades de Conservação). The SNUC determines who administrates the area - federal, state or local government, or private owner -, and how the natural resources may be used by whom in each of the natural reserves' categories.

Indigenous lands - Lands under FUNAI (Nacional Foundation for Indigenous People) administration defined as a heritage right of local Indigenous populations where any activity not linked to these groups are not allowed.

Priority for Biodiversity conservation - Brazilian Ministry of Environment (MMA) study listing the Biodiversity hotspots in Brazil and the priority of actions for biodiversity conservation in these areas.

* * *

The Rapid Response program has received support, in part, from the International Climate and Forest Initiative (NICFI) scheme managed by the Norwegian Agency for Development Cooperation (Norad). This report does not necessarily reflect the standpoints of Norad.

The work of Mighty Earth is supported by Waxman Strategies. Waxman Strategies' work on forest conservation is funded in part by Aidenvironment. Waxman is required under 22 U.S.C. § 614 to disclose that this material is distributed on behalf of the aforementioned organization, working under grant from the Norwegian Agency for Development Cooperation. Additional information is on file with the Department of Justice, Washington, D.C.